

# **Ordinary Meeting of Council**

4 October 2021 7.00pm

## **ATTACHMENTS**

3.3	3.3 Reimagining Olympic Leisure Centre				
	Attachment 1.	DRAFT Banyule Aquatic Strategy	3		
	Attachment 2.	Reimagining Olympic Leisure Centre Community Engagement Summary	27		
5.1	Greensborough	NE Gateway Integrated Strategic Plan			
	Attachment 1.	Background Review	31		
	Attachment 2.	Draft Vision and Principles	167		
5.2	•	ng Scheme Amendment C107 (Treetop climbing facility) Boulevard, Ivanhoe East			
	Attachment 1.	Banyule Planning Scheme Amendment C107 Planning Panel Report, 19 August 2021	171		
7.2	Banyule City Co	ouncil's Annual Procurement Plan - 2021/2022			
	Attachment 1	Annual Procurement Plan for the Financial Year 2021/2022	299		

# BANYULE AQUATIC STRATEGY DRAFT REPORT





Prepared by Otium Planning Group Pty Ltd in association with Warren and Mahoney, Playce and Turner and Townsend



# OTIUM PLANNING GROUP

#### Head Office

304, 91 Murphy Street Richmond, Vic 3121

Phone: (03) 9698 7300

Email: vic@otiumplanning.com.au Web: www.otiumplanning.com.au ABN: 30 605 962 169 ACN: 605 962 169

#### Local Office

304, 91 Murphy Street Richmond, Vic 3121

Contact: Kate Maddock Phone: 0419 316 540

Email: kate@otiumplanning.com.au

#### Otium Planning Group has offices in:

• Brisbane • Cairns • Canberra • Melbourne • New Zealand • Perth • Sydney

#### OPG, IVG and PTA Partnership has offices in:

· Hong Kong · Shenzhen · Shanghai · Beijing



# TABLE OF CONTENTS

1. Introduction       3         2. Why Do We Need an Aquatic Strategy       4         3. Banyule Aquatic Facilities       5         3.1 Strategic Challenges       5         3.2 Recommended Vision and Objectives       5         3.3 Recommended Facility Hierarchy and Provision       7         4. What Do We Know About Our Current Facilities?       8         4.1 Facilities and Services Offered       9         5. Who Uses Our Facilities?       10         5.1 Attendance Trends       11         5.2 Facility Catchment Zones       12         6. Who is Our Community?       13         7. Key Issues and Opportunities       14         7.1 Key Findings/Issues       14         8. What Industry Trends and Challenges do we need to consider?       16         9. Aquatic Strategy Recommendations       18         10. Warranties and Disclaimers       19	Executive Summary	1
3. Banyule Aquatic Facilities 5 3.1 Strategic Challenges 5 3.2 Recommended Vision and Objectives 5 3.3 Recommended Facility Hierarchy and Provision 7 4. What Do We Know About Our Current Facilities? 8 4.1 Facilities and Services Offered 9 5. Who Uses Our Facilities? 10 5.1 Attendance Trends 11 5.2 Facility Catchment Zones 12 6. Who is Our Community? 13 7. Key Issues and Opportunities 14 7.1 Key Findings/Issues 14 8. What Industry Trends and Challenges do we need to consider? 16 9. Aquatic Strategy Recommendations 15	1. Introduction	3
3.1 Strategic Challenges 5 3.2 Recommended Vision and Objectives 5 3.3 Recommended Facility Hierarchy and Provision 7 4. What Do We Know About Our Current Facilities? 8 4.1 Facilities and Services Offered 9 5. Who Uses Our Facilities? 10 5.1 Attendance Trends 11 5.2 Facility Catchment Zones 12 6. Who is Our Community? 13 7. Key Issues and Opportunities 14 7.1 Key Findings/Issues 14 8. What Industry Trends and Challenges do we need to consider? 16 9. Aquatic Strategy Recommendations 18	2. Why Do We Need an Aquatic Strategy	4
3.2 Recommended Vision and Objectives 3.3 Recommended Facility Hierarchy and Provision 7 4. What Do We Know About Our Current Facilities? 8 4.1 Facilities and Services Offered 9 5. Who Uses Our Facilities? 10 5.1 Attendance Trends 11 5.2 Facility Catchment Zones 12 6. Who is Our Community? 13 7. Key Issues and Opportunities 14 7.1 Key Findings/Issues 14 8. What Industry Trends and Challenges do we need to consider? 16 9. Aquatic Strategy Recommendations	3. Banyule Aquatic Facilities	5
3.3 Recommended Facility Hierarchy and Provision 7 4. What Do We Know About Our Current Facilities? 8 4.1 Facilities and Services Offered 9 5. Who Uses Our Facilities? 10 5.1 Attendance Trends 11 5.2 Facility Catchment Zones 12 6. Who is Our Community? 13 7. Key Issues and Opportunities 14 7.1 Key Findings/Issues 14 8. What Industry Trends and Challenges do we need to consider? 16 9. Aquatic Strategy Recommendations 18	3.1 Strategic Challenges	5
4. What Do We Know About Our Current Facilities?  4.1 Facilities and Services Offered  9  5. Who Uses Our Facilities?  10  5.1 Attendance Trends  11  5.2 Facility Catchment Zones  6. Who is Our Community?  13  7. Key Issues and Opportunities  14  7.1 Key Findings/Issues  14  8. What Industry Trends and Challenges do we need to consider?  9. Aquatic Strategy Recommendations  18	3.2 Recommended Vision and Objectives	5
4.1 Facilities and Services Offered 9 5. Who Uses Our Facilities? 10 5.1 Attendance Trends 11 5.2 Facility Catchment Zones 12 6. Who is Our Community? 13 7. Key Issues and Opportunities 14 7.1 Key Findings/Issues 14 8. What Industry Trends and Challenges do we need to consider? 16 9. Aquatic Strategy Recommendations 18	3.3 Recommended Facility Hierarchy and Provision	7
5. Who Uses Our Facilities?105.1 Attendance Trends115.2 Facility Catchment Zones126. Who is Our Community?137. Key Issues and Opportunities147.1 Key Findings/Issues148. What Industry Trends and Challenges do we need to consider?169. Aquatic Strategy Recommendations18	4. What Do We Know About Our Current Facilities?	8
5.1 Attendance Trends 11 5.2 Facility Catchment Zones 12 6. Who is Our Community? 13 7. Key Issues and Opportunities 14 7.1 Key Findings/Issues 14 8. What Industry Trends and Challenges do we need to consider? 16 9. Aquatic Strategy Recommendations 18	4.1 Facilities and Services Offered	9
5.2 Facility Catchment Zones126. Who is Our Community?137. Key Issues and Opportunities147.1 Key Findings/Issues148. What Industry Trends and Challenges do we need to consider?169. Aquatic Strategy Recommendations18	5. Who Uses Our Facilities?	10
6. Who is Our Community?137. Key Issues and Opportunities147.1 Key Findings/Issues148. What Industry Trends and Challenges do we need to consider?169. Aquatic Strategy Recommendations18	5.1 Attendance Trends	-11
7. Key Issues and Opportunities147.1 Key Findings/Issues148. What Industry Trends and Challenges do we need to consider?169. Aquatic Strategy Recommendations18	5.2 Facility Catchment Zones	12
7.1 Key Findings/Issues148. What Industry Trends and Challenges do we need to consider?169. Aquatic Strategy Recommendations18	6. Who is Our Community?	13
8. What Industry Trends and Challenges do we need to consider?       16         9. Aquatic Strategy Recommendations       18	7. Key Issues and Opportunities	14
9. Aquatic Strategy Recommendations 18	7.1 Key Findings/Issues	14
	8. What Industry Trends and Challenges do we need to consider?	16
<b>10. Warranties and Disclaimers</b> 19	9. Aquatic Strategy Recommendations	18
	10. Warranties and Disclaimers	19



## **EXECUTIVE SUMMARY**

Recognising that aquatic and leisure activities continue to evolve over time, this Strategy has been developed to guide the future direction and decision making around aquatic facilities to ensure that future provision of facilities and services offered address current and future demands and needs of the Banyule community.

There are currently four aquatic and recreation facilities within the Banyule municipality. All facilities are owned by the Council, but different management arrangements are in place across the four sites as outlined below:

Ivanhoe Aquatic Centre –
operated by Banyule City Council

Olympic Leisure Centre – operated by Banyule City Counci

WaterMarc Leisure Centre – operated by Belgravia Leisure

Watsonia Pool –
operated by Yarra Plenty Swim Club

#### Strategic Challenges

The following strategic challenges have been identified during the review of the current facilities operating performance, population changes and changing market expectations.

- Shifting demographics ageing population.
- Pockets of vulnerable residents in some catchment suburbs – high need for inclusive services.
- Ageing infrastructure and need for continued implementation of robust ten-year asset management plans across the four sites.
- Declining participation at some sites and program capacity issues at others.
- Significant focus on financial performance measures across the four sites. Opportunity to refocus on health, wellbeing, and participation outcomes.
- Current facilities have a traditional model of aquatic service provision. Opportunities for alternate service delivery and facility expansion/re-purpose options.
- Impacts of new facilities and competitors such as Eltham Leisure Centre, Northcote Aquatic and Recreation Centre, Ivanhoe Girls Grammar Aquatic Centre and Kew Recreation Centre.

# Recommended Vision and Objectives

The vision and objectives for the Aquatic Facilities Strategy are aligned with the Council Plan themes of People, Place, Planet, Participation and Performance.

#### VISION

"The aspiration of
Banyule City Council
is to provide a network
of complementary,
accessible, high quality
and contemporary facilities
that support all residents
to be active, highly
engaged, and
healthy."

#### Council Objectives and Key Drivers for the Strategy

#### People

 Accessible, affordable, and inclusive facilities that support diverse participation opportunities.  Responding to community need and demand and supporting health and wellbeing.

#### Planet

- Investment and development in aquatics that support achievement of Council's carbon emissions targets.
- Leading the way to transition to fully electric leisure centres, which are fuelled by clean, green renewable energy sources.

#### Place

 High quality universally designed and flexible aquatics facilities that are innovative and responsive to changing needs.

#### Participation

- Provision of facilities that provide positive health and wellbeing opportunities for everyone
- Increased participation in active and healthy lifestyles.
- Engage with users and broader community to help shape aquatics services provision, programs and experiences.

#### Performance

- Being at the forefront of aquatic industry trends, opportunities and impacts to enhance the community outcomes and financial performance.
- Best value aquatics facilities that can deliver exceptional customer experience.



#### Usage

During the 2018/2019 year a total of approximately 1.3M visitations were made to the four Banyule aquatic facilities.

The membership products differ greatly across the four sites. In 2018/19 a breakdown of the visitations, membership, and Learn to Swim enrolments were as follows:

Club Name	Ivanhoe	Olympic	WaterMarc		
Total Visitations	461,517	71,612	697,563	61,641	1,292,333
Health and Fitness Members	2,479	186	3,774	N/A	6,439
Learn to Swim Enrolments	1,746	149	2,205	915	5,015
Aquatic visits (casual & multi visits)	90,524	16,918	277,842	6,145	391,429



#### **Aquatic Strategy Recommendations**

#### **Recommendation One**

That Council adopt the recommended facility hierarchy that includes:

Banyule Facility	Service Hierarchy
Watsonia Pool	Local Facility
Ivanhoe Aquatic Centre	Major / Municipal
WaterMarc	Regional
Olympic Leisure Centre	Not part of aquatic hierarchy. OLC to be reimagined in line with identified community need

#### Recommendation Two

That a detailed feasibility and planning study for the Olympic Leisure Centre be undertaken in consultation with the local community to determine the future role, use and priorities for the Centre.

#### **Recommendation Three**

That the detailed scope for StageTwo of the Ivanhoe Aquatic Centre redevelopment will be prioritised and refined following review of the master plan, further stakeholder consultation and in response to budget constraints.

The review may include the following components:

- Program water for learn to swim and warm water therapy and rehabilitation activities.
- Interactive leisure water/aqua play equipment.
- Spa and sauna.
- · Extension of health and wellness areas.

#### Recommendation Four

That Council work in collaboration with Belgravia Leisure to identify opportunities to increase usage and participation at the WaterMarc facility.

#### **Recommendation Five**

That Council undertakes a review of the fees and charges for the use of all aquatic and leisure centres to ensure they encourage participation.

#### **Recommendation Six**

That Council continues to develop and implement a 10-year asset management plan including universal design considerations for all aquatic centres.

#### Recommendation Seven

That Council continues to identify opportunities to include environmentally sustainable design initiatives in the development of facilities in recognition that our aquatic and leisure centres are a key focus to support Council in achieving its organisational carbon neutrality by 2028.



# INTRODUCTION

Banyule City Council (Council) is committed to supporting investment in its aquatic and recreation facilities to encourage active and healthy lifestyles and improving the health and wellbeing of residents.

Council recognises how important these facilities are in improving the physical and mental health within the community and that they offer safe, supportive, and healthy environments for people to come together and build social connections.

In order to meet the community's changing expectations and contemporary aquatic and recreational needs, an integrated Aquatic Strategy has been developed to consider the current and future needs of residents, population growth and demographic shifts, the upgrade and renewal requirements of existing facilities and the challenging financial landscape for Council.

A summary of market research, facility operating information and stakeholder consultation was prepared in the formation of the Aquatic Strategy to understand the current condition and performance of Council's aquatic facilities, emerging usage trends and the key needs and demands of residents.





# 2. WHY DO WE NEED AN AQUATIC STRATEGY?

Recognising that aquatic and leisure activities continue to evolve over time, this Strategy has been developed to guide the future direction and decision making around aquatic facilities to ensure that future provision of facilities and services offered address current and future demands and needs of the Banyule community.

There are currently four aquatic and recreation facilities within the Banyule municipality. All facilities are owned by the Council, but different management arrangements are in place across the four sites as outline below:

- Ivanhoe Aquatic Centre operated by Banyule City Council
- Olympic Leisure Centre operated by Banyule City Council
- WaterMarc Leisure Centre operated by Belgravia Leisure
- Watsonia Pool –
   operated by Yarra Plenty Swim Club

The Ivanhoe Aquatic Centre is well utilised and reaching capacity and is in need of further redevelopment to meet the needs and

expectations of the community. WaterMarc is a regional facility and is well utilised but has some capacity for further use. The Watsonia Pool is privately operated as a learn to swim facility. Olympic Leisure Centre is reaching the end of its useful life as an aquatics facility and has declining participation. The Macleod Recreation Centre also supports leisure needs of residents. This facility however is not considered as part of this strategy as it does not have aquatic facilities.

The Strategy is consistent with the Council Plan 2017 - 2021 objectives.

- People Strong, healthy and inclusive communities. Support and strengthen the health and wellbeing of the Banyule community.
- Planet Environmental sustainability. Protect and care for the natural environment.
- Place Great places and spaces. Maintain and enhance our public spaces, buildings and infrastructure.
- Participation Engagement and advocacy.
   Engage meaningfully and advocate for the broader interest of the community.
- Performance Efficiency and good governance. Manage our resources wisely to achieve Council's strategic objectives.

The Strategy is consistent with key drivers of other strategic documents, and the following four key goals from Council's Recreation Plan.

#### 1. Facilities -

Our community has equitable access to multipurpose, inclusive, accessible and sustainable facilities.

#### 2. Communication and Education –

Our community knows and is aware of opportunities and feels supported in the

delivery of recreation.

#### 3. Informal Opportunities -

Our community can access and participate in diverse activities that enhance their wellbeing.

#### 4. Participation and Partnerships -

Our community is actively involved and has a strong and connected sense of belonging.





# 3. BANYULE AQUATIC FACILITIES

#### 3.1 Strategic Challenges

The following strategic challenges have been identified during the review of the current facilities operating performance, population changes and changing market expectations.

- · Shifting demographics ageing population.
- Pockets of vulnerable residents in some catchment suburbs high need for inclusive services.
- Ageing infrastructure and need for continued implementation of robust ten-year asset management plans across the four sites.
- · Declining participation at some sites and program capacity issues at others.
- Significant focus on financial performance measures across the four sites. Opportunity to refocus
  on health, wellbeing, and participation outcomes.
- Current facilities have a traditional model of aquatic service provision. Opportunities for alternate service delivery and facility expansion/re-purpose options.
- Impacts of new facilities and competitors such as Eltham Leisure Centre, Northcote Aquatic and Recreation Centre, Ivanhoe Girls Grammar Aquatic Centre and Kew Recreation Centre.

#### 3.2 Recommended Vision and Objectives

The vision and objectives for the Aquatic Facilities Strategy are aligned with the Council Plan themes of People, Place, Planet, Participation and Performance.

#### VISION

"The aspiration of Banyule City Council is to provide a network of complementary, accessible, high quality and contemporary facilities that support all residents to be active, highly engaged, and healthy."





#### Key Objectives and Drivers for the Strategy are:



#### PEOPLE

- Accessible, affordable, and inclusive facilities that support diverse participation opportunities.
- Responding to community need and demand and supporting health and wellbeing.

### PARTICIPATION



- Provision of facilities that provide positive health and wellbeing opportunities for everyone.
- Increased participation in active and healthy lifestyles.
- Engage with users and broader community to help shape aquatics services provision, programs and experiences.

#### **PLANET**



- Investment and development in aquatics that support achievement of Council's carbon emissions targets.
- Leading the way to transition to fully electric leisure centres, which are fuelled by clean, green renewable energy sources.

#### **PERFORMANCE**



- Being at the forefront of aquatic industry trends, opportunities and impacts to enhance the community outcomes and financial performance.
- Best value aquatics facilities that can deliver exceptional customer experience.

#### **PLACE**



 High quality universally designed and flexible aquatics facilities that are innovative and responsive to changing needs.




#### 3.3 Recommended Facility Hierarchy and Provision

To assist with guiding the future direction and development of the aquatic facilities the following facility hierarchy is proposed.

Service Hierarchy	Service Level Objective	Banyule Facility
Local 10,000 – 40,000 Catchment Population	Ability to provide limited program water combined with leisure water Limited dry/gym facilities	Watsonia Pool
Major / Municipal 70,000 – 100,000 Catchment Population	More extensive program and leisure water Indoor 25m pool and complementary warm water pool Increased gym and program space Additional complementary amenities, food, and beverage	Ivanhoe Aquatic Centre
Regional 100,000 – 150,000 Catchment Population	Extensive and varied program leisure water and attractions Inclusion of indoor 50m pool and separate warm water pools Wellness/health club and extensive program room inclusions Complementary services and amenities, crèche, food, and beverage	WaterMarc

Table taken from ARV's Indoor Aquatic and Recreation Facility Development Guidelines





# 4. WHAT DO WE KNOW ABOUT OUR CURRENT FACILITIES?

Banyule City Council has four aquatic facilities located across the municipality which provide a diverse range of indoor pools, community spaces and health and fitness facilities. The facilities vary in size, functionality, and age of infrastructure. Below is an overview of the history of each site and facilities offered to the community.

#### Ivanhoe Aquatic Centre

The facility was first established following a re-development of the outdoor 50 metre pool which was used as the training facility for 1956 Melbourne Olympic Games.

The first upgrades at the Centre occurred in the mid 1980's which included construction of indoor pools, health and fitness rooms, offices and change rooms

A Master Plan for the site was completed in 2012 which recommended a \$19 million staged upgrade over 10-15 years. Upgrades commenced in 2016 which included expansion of health and fitness areas, change rooms and additional carparking. The Master Plan included a second stage that involved an upgrade and expansion of the aquatic areas.

The ageing facility is struggling to meet the demand and expectations of users with further aquatic area upgrades required to remain fit for purpose.

#### **Olympic Leisure Centre**

The Centre was part of the 1956 Olympic Games village precinct.

This 64-year-old facility is a small multipurpose aquatic facility that was originally built to support the athletes and officials for the 1956 Melbourne Olympic Games.

Since this time, it has operated as a public aquatic and leisure centre with the primary focus of supporting the health and wellbeing of the local community. The facility is now ageing, near the end of its useful life and has a limited operating capacity including a high operating cost and poor environmental performance. Participation in aquatic and health and fitness activities is extremely low by industry standards. Weekday operating hours were reduced in 2017/18 as a means of addressing further increases to the high cost to Council for the provision of programs and services and the reduced participation and use of the facility.

#### **WaterMarc Leisure Centre**

The facility opened to the public in September 2012.

Funded by the Banyule City Council with contributions from Federal and State Government, the \$42 million project demonstrated significant innovation at the time in the provision of aquatic, recreation, and wellness services.

It has become widely recognised in the industry as a premier leisure facility destination in the northern suburbs with exciting waterplay and slide experiences, combined with high quality aquatic facilities and health and fitness areas.

The centre is currently managed by Belgravia Leisure who have a four year contract which will expire in 2024.

There are no plans for major infrastructure changes at the centre however the asset management plan needs to be continually reviewed and resourced to ensure the facility standard is maintained.

#### **Watsonia Pool**

The Yarra Swim School commenced operating in 1984 at the facility on the Watsonia High School site. Council has recently entered into a new lease for the continuation of a swim school at the centre.

The Balwyn-Yarra Swimming Club moved into the facility for training. In 1985 the Balwyn-Yarra Swim School officially started trading with 30 students.

In 1987 the swim school changed its name to Yarra Swim School. With the closure of the High School in 1992 the swim school negotiated a direct lease and expanded its operation. The facility underwent a \$250,000 renovation in partnership with the Banyule City Council. A multi-purpose room was added to the facility in later years. The change rooms at the facility have recently been upgraded.

Participation has grown from 30 learn to swim students to over 2,500 students per week during school terms.


8

#### 4.1 Facilities and Services Offered

The facilities offered at each facility are detailed below.

Table 1: Facilities Overview

Centre	Facilities and Services
Ivanhoe Aquatic Centre	Indoor 25 metre x 7 lane pool (16.8m wide) Indoor Learn to Swim pool Indoor toddlers pool Spa and sauna Amenities and change rooms Gymnasium Group fitness room Fitness studio Creche (multipurpose room) Offices and staff rooms
Olympic Leisure Centre	Indoor 25 metre x 4 lane pool (6.3m wide)  Small program pool  Spa and sauna  Gymnasium  Indoor sports court (not to standard)  Multi-purpose room  Amenities and change rooms  Offices and staff rooms
WaterMarc Banyule	Indoor 50 metre x 8 lane pool with moveable boom and access ramp  Learn to Swim pool  Warm Water Pool with access ramp  Leisure and toddler pools  Spa, steam, and sauna  Waterslides – Tantrum Alley & The Pipeline  Waterplay zone – zero depth  Gymnasium – 850 sqm  Three group fitness studios  Creche and occasional care  Café  Community space  Offices and staff rooms
Watsonia Pool - Yarra Swim School	Indoor 25 metre x 6 lane program pool     Multi-purpose room     Amenities and change rooms





# 5. WHO USES OUR FACILITIES?

During the 2018/2019 year a total of approximately 1.3M visitations were made to the four Banyule aquatic facilities.

The membership products differ greatly across the four sites. In 2018/19 a breakdown of the visitations, membership, and Learn to Swim enrolments were as follows:

Table 3: Visitations to Banyule Leisure Centres

Club Name	lvanhoe	Olympic	Water- Marc	Watsonia	Total
Total Visitations	461,517	71,612	697,563	61,641	1,292,333
Health and Fitness Members	2,479	186	3,774	N/A	6,439
Learn to Swim Enrolments	1,746	149	2,205	915	5,015
Aquatic visits (casual & multi visits)	90,524	16,918	277,842	6,145	391,429

Based on the current Banyule population of 134,047, the leisure centres attract 9.6 visits per head of population. This is higher than industry benchmark averages of 6 to 9 visits per head of population.

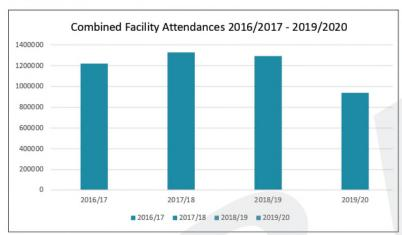
In comparison, WaterMarc as a regional leisure facility attracts 5.2 visits per head of population which is slightly lower than the industry average for similar size venues.





#### 5.1 Attendance Trends

The following graphs show the facility attendances trends over the last four year period 2016/2017 and 2019/2020. It should be noted that visitations were significantly impacted in 2019/2020 due to facility closure as a result of COVID.





The graphs show the following visitation trends:

- The COVID closure and restrictions have had a significant impact on 2019/2020 attendances across aquatic and leisure facilities across the country..
- Ivanhoe Aquatic Centre has experienced strong growth over the four years which is emphasised by capacity issues with Learn to Swim, Gym, Group exercise classes and car parking in peak demand times.
- Visitations to Olympic Leisure Centre continue to be very low and declining. This trend is partly
  due to the ageing infrastructure and the number of competing gyms and health and fitness clubs
  now within the catchment area and the proximity and extensive range of aquatic and health and
  fitness facilities and programs at Ivanhoe Aquatic Centre.
- WaterMarc is showing a slight decline in visitations with greater competition in the catchment area such as Eltham Leisure Centre and Splash in Craigieburn, car parking capacity issues and some affordability concerns for some products and services.
- · The two years of available data for Watsonia indicate visitations are consistent.





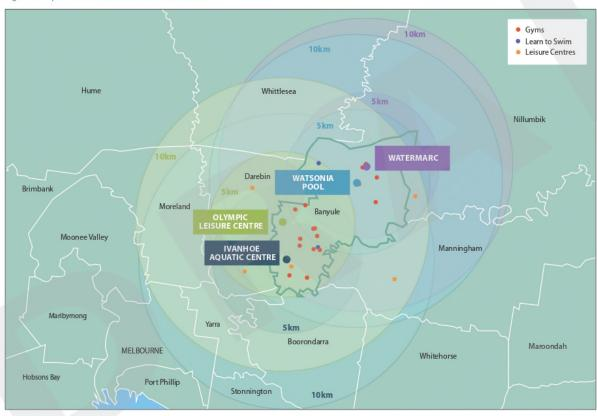
#### 5.2 Facility Catchment Zones

Industry trends indicate that the primary catchment of major aquatic and leisure facilities is 5km which is shown in the following figure. Trends indicate that approximately 80% of users live within a 5km catchment zone from a facility, with the remaining 20% residing within a 10km zone. The map below shows the location and 5km primary catchment areas for the four facilities.

Figure 1: Population Catchment Zones 5km and 10km

A review of the facility catchments indicates that the primary (5km) catchment population for the Olympic Leisure Centre and the Ivanhoe Aquatic Centre have a significant overlap. The continuing very low usage of the Olympic Leisure Centre has resulted in the reduction of operating hours. The following further strategies could be implemented to ensure residents in the West Heidelberg area have ongoing access to quality aquatic services and programs.

- · Reduced fee for a period of time
- Shuttle bus service



An analysis of the Learn to Swim enrolment postcodes for each facility illustrates the following catchment participation trends:

- Ivanhoe Aquatic and Olympic Leisure Centres draw participation from the same 5km – 10km catchment zone.
- Ivanhoe Aquatic Centre attracts over 80% of program enrolments from within the primary 0 - 5km catchment which demonstrates its importance as a major/municipal facility. It has a strong Learn to Swim program of 1700-1800 enrolments which is nearing capacity.
- Olympic Leisure Centre attracts over 90% of program enrolments from within the primary 0 - 5km catchment which demonstrates its local facility catchment. Noting Olympic has a very small Learn to Swim program with less than 200 students.
- WaterMarc attracts over 2200-2500 learn to swim enrolments and its postcode distribution is much broader, demonstrating its role as the regional facility within the catchment. It attracts 50% of program enrolments from within the primary 0 - 5km catchment but also draws up to 20% of enrolments from the 5 - 10km secondary catchment zone particularly the outer fringe suburbs of Doreen, South Morang, Dlamond Creek and Mernda.

# 6. WHO IS OUR COMMUNITY?

It is important to understand our current and future populations to ensure facilities and services are located in the largest catchment areas and are developed to address residents needs.

The Banyule population

is predicted to grow by

15% between 2016 and 2036

with an increased growth in the middle and older age groups.

The age groups that account for the largest proportion of the population are from 35-44

The age groups that are predicted to grow the most are those aged 75 to 79 years



2.9%-3.8%

The introduction of 20,000

more residents in the Banyule region indicates a need to upgrade existing facilities to cater for future growth in demand for passive and unstructured recreation activities.

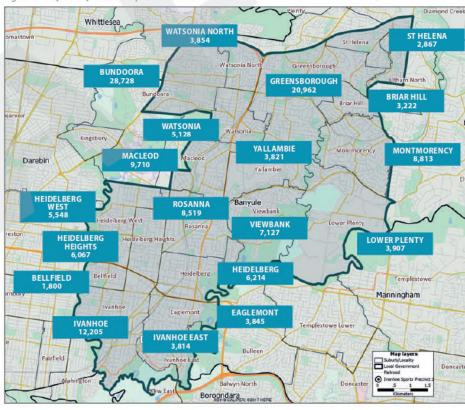




There is also a low level of diversity within the community when compared to the Greater Melboume region, with more residents having been born in Australia and English being the predominant language in more households.



Figure 2: Banyule City Council Population Distribution 2020





# 7. KEY ISSUES AND OPPORTUNITIES

The following key issues have been identified.

#### 7.1 Key Findings/Issues

#### **Programs and Services**

- · Opportunity to refocus on health and wellbeing outcomes for the community.
- · Ageing population who have a greater focus on maintaining healthy lifestyles.
- Important to address cultural diversity issues and barriers across the facilities.
- Growing population catchment which is putting pressure on the current facilities and programs at some sites.
- Clarity needed on the facility hierarchy of the four sites. Each caters for different and unique markets.

#### Infrastructure

- Capital funding is being allocated on a short term/reactionary basis which is impacting the lifecycle expectancy and quality of the infrastructure.
- Some of the facilities have problems with pool leakage and tiles maintenance.
- The Asset Management Plans need to be continually reviewed, resourced and implemented.

#### **Financial**

- The current vision/purpose of the aquatic facilities network may be too focused on financial performance.
- Pricing of entry fees including memberships and programs, may be a barrier for participation for some people. This is an opportunity to review and benchmark existing fees and charges structure.
- Future contract KPI's should consider participation and health and well being outcomes.





#### The following Challenges, Issues and Opportunities have been identified at each facility.

#### WATERMARC

- Attendance trends are lower than industry averages for similar size regional facilities.
- Price for entry and memberships may be a barrier to some in the community.
- With the facility now eight years old, it is starting to show signs of ageing infrastructure.
- Car parking congestion at peak times is a major issue and may be limiting participation growth.
- Opportunities for facility improvements and to broaden its reach in the community include 24/7 gym open hours, reformer Pilates studio, allied health partnerships and community outreach programming.

### IVANHOE AQUATIC CENTRE

- Ageing population catchment and membership profile.
- Need for flexible water space including larger spa, steam, and sauna facilities.
- Learn to Swim program at capacity in peak times. Opportunities to review the pool configuration and lane space allocation.
- Impact of new facility developments in the surrounding catchment must be considered when planning and designing future facility expansion.
- Car parking capacity at peak times is a barrier for growing participation.



#### OLYMPIC LEISURE CENTRE

- Low current participation levels across programs and services.
- Reduced operating hours have been implemented as a result of low participation numbers.

#### WATSONIA POOL

- Currently caters well for Learn to Swim market needs within the surrounding 5km catchment.
- Infrastructure and asset maintenance must continue to be invested in for the facility to remain fit for purpose, safe and relevant in a competitive market.
- Well managed and strong participation base given the small facility footprint.









# 8. WHAT INDUSTRY TRENDS AND CHALLENGES DO WE NEED TO CONSIDER?

Aquatic and leisure facilities provide a range of values and benefits for communities including:

- Health and fitness services allowing people to enjoy the benefits of physical activity.
- The provision of safe and welcoming spaces, supporting social inclusion and a sense of connection for all members of the community.
- Opportunities to participate for recreation, competition, or sport.
- Community development that contributes to the development of social capital, helping to create links in a community.
- Positive impacts on physical and mental wellbeing.
- Water safety/education and water confidence programs that can reduce the incidence of drownings in the community.
- · Fostering community pride.

The primary focus in contemporary aquatic and leisure facility design is on expanding the facility mix to include a combination of 'wet' and 'dry' options. These include spaces that accommodate a range of activities such as lap swimming, aquatic programs/learn-to-swim, adventure water, 'leisure water' with interactive water play elements, health and fitness, wellness services, multi-purpose program spaces, community meeting rooms/spaces, quality food and

beverage options and improved merchandising/ retail areas.

Contemporary aquatic leisure facilities are community destinations and meeting points for a range of physical and social activities. Facilities including these elements will attract the four key user markets outlined in figure 3 and are most likely to provide more reasons for people to visit and stay longer, improving health and wellbeing of the community and financial sustainability for the Centre. These types of facilities provide more reasons for people to visit and stay longer, thus facility viability is improved.



Major increases in energy and water costs in recent years (and predictions of higher energy costs into the future) require aquatic and leisure facilities to incorporate modern, environmentally sustainable features.

Table 4: Trends and Challenges

Community expectations about recreation, and how leisure time is used is changing. This is driven by several factors, as identified in the following table.

#### de.

#### -

- A gradual ageing of the population.
   Flexibility in the times when people
- Increased variety in leisure options.
- · Constraints to leisure participation.
- Changing employment structures, trading, and work hours.
- Aquatic areas usually require financial subsidy whilst health and fitness usually profitable.
- · Different people want different activities.
- Provision of high standards and quality of facilities and services.
- · Desire for activities to be affordable.
- Recognition of strong links between physical activity and health.
- · Expectations of equity and access.
- · Technology developments and impacts.
- More sustainable and eco-friendly infrastructure

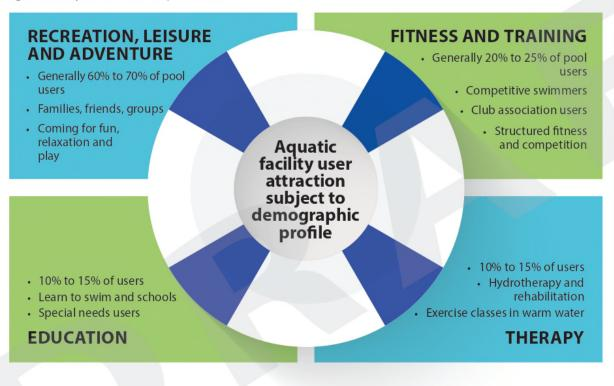
#### Challenges for Provider

- Consumer Expectations low cost / long operating hours.
- · Changing population demographics.
- · Competition for participants.
- High cost of aquatic areas due to labour and services costs.
- Need to operate commercial activities to help subsidise aquatic area costs.
- Maintaining and upgrading ageing and outdated facilities.
- Need for new facilities to accommodate population growth.
- Well-trained personnel volunteers and paid staff.
- Keeping 'pace' with technology development.
- Environmental sustainability to reduce energy and water usage and costs.
- Rate capping impact and competing priorities on Council budgets.



Based on the market research undertaken by the Otium Planning Group the following figure details the key markets that facilities must cater for to maximise the use and participation outcomes.

Figure 3: Main aquatic and leisure facility user markets







# 9. AQUATIC STRATEGY RECOMMENDATIONS

### RECOMMENDATION ONE

That Council adopt the recommended facility hierarchy that includes:

Banyule Facility	Service Hierarchy	
Watsonia Pool	Local Facility	
Ivanhoe Aquatic Centre	Major / Municipal	
WaterMarc	Regional	
Olympic Leisure Centre	Not part of aquatic hierarchy OLC to be reimagined in line with identified community need	

#### **RECOMMENDATION TWO**

That a detailed feasibility and planning study for the Olympic Leisure Centre be undertaken in consultation with the local community to determine the future role, use and priorities for the Centre.

#### **RECOMMENDATION THREE**

That the detailed scope for Stage Two of the Ivanhoe Aquatic Centre redevelopment will be prioritised and refined following review of the master plan, further stakeholder consultation and in response to budget constraints.

The review may include the following components:

- Program water for learn to swim and warm water therapy and rehabilitation activities
- Interactive leisure water/aqua play equipment
   Spa and sauna
  - · Extension of health and wellness areas

#### RECOMMENDATION FOUR

That Council work in collaboration with Belgravia Leisure to identify opportunities to increase usage and participation at the WaterMarc facility.

#### **RECOMMENDATION FIVE**

That Council undertakes a review of the fees and charges for the use of all aquatic and leisure centres to ensure they encourage participation.

#### **RECOMMENDATION SIX**

That Council continues to develop and implement it's 10-year asset management plan including universal design considerations for all aquatic centres.

#### RECOMMENDATION SEVEN

That Council continues to identify opportunities to include environmentally sustainable design initiatives in the development of facilities in recognition that our aquatic and leisure centres are a key focus to support Council in achieving its organisational carbon neutrality by 2028.



# 10. WARRANTIES AND DISCLAIMERS

The information contained in this report is provided in good faith. While Otium Planning Group has applied their own experience to the task, they have relied upon information supplied to them by other persons and organisations.


We have not conducted an audit of the information provided by others but have accepted it in good faith. Some of the information may have been provided 'commercial in confidence' and as such these venues or sources of information are not specifically identified. Readers should be aware that the preparation of this report may have necessitated projections of the future that are inherently uncertain and that our opinion is based on the underlying representations, assumptions and projections detailed in this report.

There will be differences between projected and actual results because events and circumstances frequently do not occur as expected and those differences may be material. We do not express an opinion as to whether actual results will approximate projected results, nor can we confirm, underwrite or guarantee the achievability of the projections as it is not possible to substantiate assumptions which are based on future events.

Accordingly, neither Otium Planning Group, nor any member or employee of Otium Planning Group, undertakes responsibility arising in any way whatsoever to any persons other than client in respect of this report, for any errors or omissions herein, arising through negligence or otherwise however caused.







Otium Planning Group Pty Ltd ABN 30 605 962 169 304/91 Murphy Street Richmond Victoria 3121 Phone: +61 3 9698 7300 Email: info@otiumplanning.com.au www.otiumplanning.com.au



# Re-Imagining Olympic Leisure Centre Engagement and Communications Plan Summary

This project involves three main components. These components are separate, but they are interconnected and are happening simultaneously. The below diagram outlines these project components.

# Activation of Olympic Village Precinct

#### •Short-term

•January 2022

#### •Purpose:

- To promote the OLC Re-imagining project and when community will be able to provide feedback
- •To promote and inform about the longer-term vision for Olympic Village Precinct and the Key Partners Collaborative Working Group
- To provide the community with evidenced-based activities, programs and services to enjoy during the summer school holiday period

# Re-imagining OLC Co-design Process

#### •Short-medium term

•October 2021 - June 2022

#### •Key feature:

•Community Co-Design Team

#### •Purpose:

- Bring community members and key stakeholders together to be part of a Co-Design Team to consider and build on previous community feedback to re-imagine OLC to help inform the development of draft concepts for the facility
- Undertake broader community engagement on the draft concept designs

# Heidelberg West Key Partners Collaborative Working Group

#### Long term

•2021-2031 (10 years)

#### • Key feature:

 Key Partners Collaborative Working Group

#### Purpose

 Bring key partners together to be part of a Collabortive Working Group to support and realise projects and opportunites for Heidelberg West, starting with Reimagining OLC

## **Objectives**

#### Big picture project objectives

- To undertake an engagement and co-design program with the community that explores the re-imagining of the OLC and provides a new vision and plan for the future of this facility.
- Transform OLC from a leisure and aquatic facility into a space that aligns with communities current and future needs
- Strengthen links and synergies with complementary services and programs in the area through systems thinking

### Primary objective of the community engagement

To provide Council and community with a clear direction on options for the future of OLC that:

- 1. makes best use of collective resources
- 2. unlocks the potential for systemic, collective impact for long term community benefit.

### The key objectives of the Re-imagining OLC community engagement are to:

- seek input from the community about the future of OLC through a co-design process, where people are genuinely engaged, and involved through a collaborative process; (IAP2-Collaborate level)
- consider and build on previous community feedback about the services, programs and facilities they would like to see in the area;
- ensure the engagement and project information is developed and targeted towards the diverse community of Heidelberg West;
- engage a diverse range of stakeholders including people from different backgrounds, ages, and those with different needs and abilities to ensure informed planning and decision making;
- increase awareness and inform the community about the project, engagement process and how people can get involved;
- build trust with the community through a co-design process and delivering on a much-needed facility project; and
- generate community excitement about the project and the future possibilities for OLC.

## **Engagement Stages**

Phase	High level details	Timelines
Inform	<ul> <li>Inform community, key stakeholders, community groups, Council staff about the project and engagement process including the Re-imagine Co-Design Team and process.</li> </ul>	October – Mid November 2021
	<ul> <li>Develop a Re-imagine OLC Community Co- Design Team Terms of Reference and recruit for the group.</li> </ul>	
	<ul> <li>Develop a Key Partners Collaborative</li> <li>Working Group – Convened by Ward</li> <li>Councillor and Mayor</li> </ul>	
	• Plan and prepare for Stage 1 Engagement.	

Co-Design	Stage 1 engagement	Mid November 2021 –
Process	<ul> <li>Facilitate sessions with the Re-imagine OLC Community Co-Design Team</li> </ul>	February 2022
	<ul> <li>Key Partners Collaborative Working Group meet</li> </ul>	
	<ul> <li>Olympic Village Precinct is activated in Jan with activities &amp; programs to promote the OLC project and how to get involved</li> </ul>	
Design Draft	Architect designs draft concepts for OLC	February 2022
Concepts	<ul> <li>Engagement report and draft concept designs are taken to Council for endorsement.</li> </ul>	March 2022
	<ul> <li>Key Partners Collaborative Working Group meet</li> </ul>	
	<ul> <li>Council develops advocacy materials for OLC</li> </ul>	
	<ul> <li>Plan and prepare for Stage 2 Engagement</li> </ul>	
Community	Stage 2 engagement	April 2022
Feedback on Draft Concepts	<ul> <li>Engagement activities to seek broader community feedback on OLC draft concept designs</li> </ul>	
Collate, analyse • Develop engagement report and finali concept plans		May 2022
Council Decision	<ul> <li>Engagement report and final concept plans for OLC are taken to Council for adoption</li> </ul>	June 2022

## Potential Stakeholders for Key Partners Collaborative Working Group

- BANSIC
- Banyule Community Health Service
- Exodus Community
- Himilo
- North East Healthy Communities
- Olympic Adult Education
- Olympic Village Primary School and St Pius X Primary School
- SACOV
- Yarra Plenty Regional Library

Interested community groups and potential members of the Re-Imaging OLC Co-Design Team


- 3081 Angles
- 3081 Residents Group
- Banyule Men's Shed
- Basketball programs at OLC and McLeod
- Bunna Reserve Community Garden
- Djilak-Djirri Playgroup
- Food Share
- Heidelberg United Football Club
- Heidelberg West Community Legal Services
- Heidelberg West Netball Football Club
- Neighbourhood House and Learning Centre
- Somali Australian Council of Victoria
- Somali Men's Social Support Group
- Women of Heidelberg West
- General Community members (residents of Heidelberg West)

# Greensborough North-East Gateway Integrated Strategic Plan

**Background Review** 

August 2021
Prepared for BANYULE CITY COUNCIL





#### CONTACT

Kristen Wilkes Associate Director kwilkes@ethosurban.com.au

 $Reproduction\ of\ this\ document\ or\ any\ part\ thereof\ is\ not\ permitted\ without\ prior\ written\ permission\ of\ Ethos\ Urban.$ 

This document has been prepared by:

This document has been reviewed by:

11/08/21

fwelker-

10.0

/
Nikki Hill & Jessica Farrugia 11/08/21 Kristen Wilkes

The information contained in this document is for submission to the City of Banyule. The client shall make its own enquiries, analysis and calculations and form its own views in relation to the use or development of the property including the application of local government and statutory controls. It is assumed that the client will rely on its own expertise in considering the information.

Ethos Urban operates under a Quality Management System that has been certified as complying with ISO 9001:2008. This report has been prepared and reviewed in accordance with that system. If the report is not signed above, it is a preliminary draft.

VERSION NO.	DATE OF ISSUE	OF ISSUE REVISION BY	APPROVED BY	
1.0 (DRAFT)	15.04.21	NH	KW	
2.0 (FINAL)	15.06.21	NH	KW	
3.0 (FINAL)	11.0 8.21	NH	KW	

# **CONTENTS**

#### PART A - KEY DIRECTIONS

#### Introduction 1.0 1.1 Purpose of this Background Review 6 1.2 Project Stages 7 1.3 Study Area Methodology 9 1.4 2.0 Context Existing Conditions 2.1 10 Design Critique 3.0 Vision & Principles 4.0 4.1 Vision 23 Principles & Objectives 24 4.2 **Next Steps and Options** 5.0

#### PART B - TECHNICAL ANALYSIS

9.0	Economic Analysis	
8.4	Next Steps	54
8.3	Segments and Classifications	44
8.2	Overview	41
8.1	Introduction	40
8.0	Movement & Place Framewo	ork
7.4	LXRP Sky Rail Stations	39
7.3	Footscray Station	38
7.2	Sunshine Station	37
7.1	Learnings for Greensborough	36
7.0	Case Studies	
6.3	Vision & Principles Review	35
6.2	Policy & Statutory Context	33
6.1	Planning Context	31
6.0	Planning & Policy Context	

#### Property Strategy 55 9.1 Regional and Economic Context 9.2 56 9.3 Development Context 60 Site Descriptions and Development Parameters 64 Market Considerations and Recommendations 67 Site Specific Considerations and Recommendations 73

#### **APPENDICES**

10.0 Appendix A - Strategio	Appendix A - Strategic Documents		
10.1 Strategic Documents	86		
11.0 Appendix B - Vision & I	Principles		
11.1 Summaries	112		
12.0 Appendix C- Planning	Context		
12.1 Planning Policy Framework	119		
12.2 Local Planning Policy Fram	ework 120		
12.3 Zones	121		
12.4 Overlays	123		
13.0 Appendix D - Policy & S Context	Statutory		
13.1 Summaries	130		

# PART A **KEY DIRECTIONS**

#### Item: 5.1



## 1.0 Introduction

Greensborough Activity Centre is the primary retail, commercial, service and civic node in north-eastern Melbourne. It serves a large catchment with the core extending across the northern suburbs of Banyule and into the adjoining Nillumbik Shire. Already well-serviced by transport infrastructure, its strategic advantages are soon to be further enhanced by the duplication of the Hurstbridge railway line and close proximity to the proposed North-East Link.

Recent investment in Greensborough, including the construction of new Banyule City Council offices, has enhanced its status as the pre-eminent employment hub for the north-eastern suburbs. Yet the centre's railway station and transport infrastructure have remained largely unchanged, reflecting 20th century approaches to activity centre planning with a heavy dependence on private motor vehicle usage and low-rise, low density development patterns in the immediate station surrounds. The variable topography of the centre, particularly around the station, exacerbates these factors, creating tangible barriers to access.

This Plan will provide a preferred development option that will respond to upgrades of Greensborough Train Station, as well as identify strategic and economically feasible opportunities on both Councilowned and private landholdings within the identified study area in the Greensborough Activity Centre.

5

### 1.1 Purpose of this Background Review

This project is influenced by recent infrastructure investments in and close to Greensborough, along with revisions to the Banyule Planning Scheme, which seek to enhance its role as a major retail, commercial, service and civic hub in north-eastern Melbourne. These changes include the rezoning of Greensborough Activity Centre to Activity Centre Zone (ACZ) in 2013, as set out in the previous Structure Plan, to allow for a significant increase in built floorspace, building heights and development intensity. Other significant projects include the duplication of Hurstbridge Rail Line, new active transport strategies for Greensborough and the construction of North East Link in the broader region.

The advent of another significant infrastructure investment - the construction of a new Greensborough Station as part of the Level Crossing Removal Project — represents both a challenge and an opportunity for the precinct. A challenge arises in relation to the initial proposal for the station, which retains the current poor location, and does not improve the location of pedestrian access, surrounding public realm or adequately provide for a future transport interchange. The opportunity presented by this new investment is to transform the way the train station interfaces with the precinct and the broader Activity Centre, setting the foundation for substantial progress towards Council's vision for an integrated and connected centre.

This report seeks to both frame a response to this project, as well as identify strategic opportunities on both Council-owned and private land holdings to achieve strategic goals in Greensborough.

### 1.2 Project Stages

This review will be undertaken across four individual stages, including:



Background, Vision and Principles
WE ARE HERE



**Concept Options** 




**Draft Integrated Strategy** 



Final Strategy

Greensborough North-East Gateway Integrated Strategic Plan - Background Review





# 1.3 Study Area

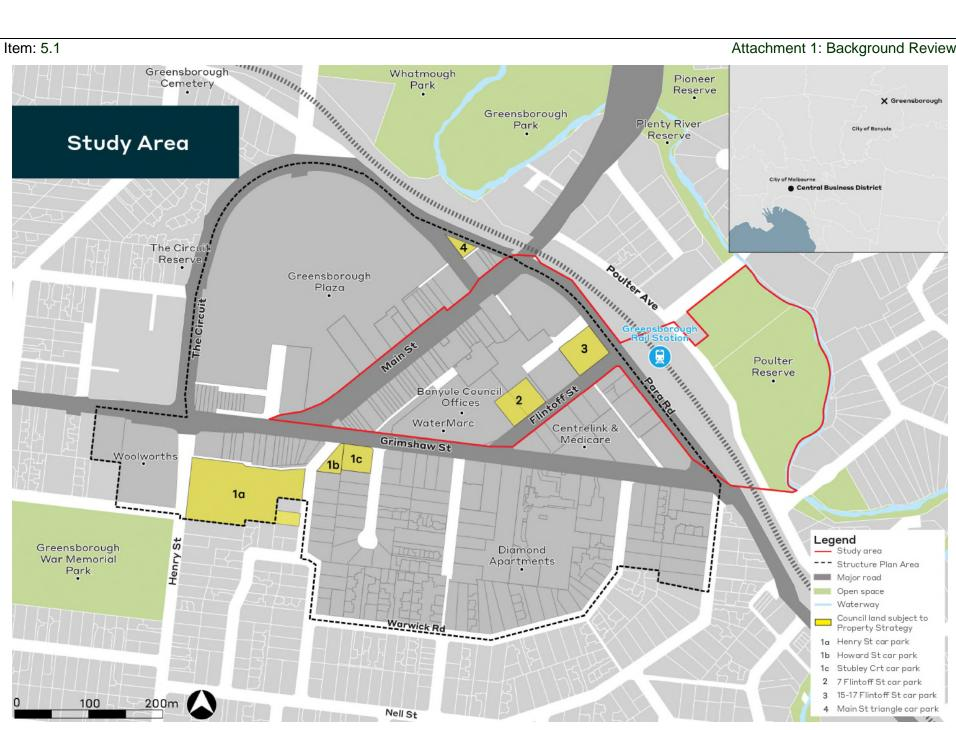
The suburb of Greensborough is located approximately 20 kilometres north-east of Melbourne, in the City of Banyule.

Greensborough Activity Centre is enclosed by The Circuit, Para Road, Grimshaw Street, Warwick Road, Howard Street and Henry Street. The Activity Centre provides a diverse range of uses including housing, retail, commercial and civic services. The study area is located within the heart of the Activity Centre and incorporates the land between Main Street and Flintoff Street. It is valued for its proximity to the Greensborough Railway Station and Main Street commercial core.

In addition to the core study area, as identified on the following map (p. 8), the economic property strategy provides long term recommendations for Council-owned sites throughout the Activity Centre, as shown in yellow.

Greensborough is a leafy green suburb with large areas of parkland and public open space on the periphery of the Activity Centre. The area outside of the Activity Centre is characterised by low-rise, detached residential dwellings. The area is serviced by bus, however there is high car dependence, particularly in areas further away from train infrastructure.

# Attachment 1: Background Review



# Item: 5.1



# **Background Review**

This Background Review includes a review of all strategies and policies relevant to the precinct, in particular The Greenbook and Transport Masterplan, given they are the overarching strategic planning documents for the Activity Centre.

A review of existing relevant vision and principles, a design critique of the Greensborough Activity Centre, a Property Assessment and a Movement and Place Assessment were also undertaken, to inform the preparation of a revised set of bespoke precinct based Vision and Principles for the study area.

## **Best Practice Examples**

A selection of best practice examples, of train station redevelopment, that successfully integrates public realm, open space and the broader urban setting have been identified to better inform and inspire the preparation of the concept designs in Stage 2 of this Study.

#### **Property Assessment**

A high level property market assessment, including a preliminary valuation of identified Council owned sites has also been prepared to further inform the best use of Council owned sites and in turn the concept options. These sites include:

- Henry Street car parks (subject only to the Property Market Assessment)
- 2. 7 Flintoff Street
- 3. 15-17 Flintoff Street
- Main Street Triangle car park (subject only to the Property Market Assessment)

Background Review - Greensborough North-East Gateway Integrated Strategic Plan



The findings from this Background Review will inform the preparation of design concepts and recommendations in subsequent project stages.

## Movement and Place Assessment (Modules 1 & 2)

A Movement and Place Assessment - Modules 1 & 2 has been undertaken for the entire Activity Centre. This involved a review of the existing network classifications set by The Department of Transport (DoT), recommendations for aspirational classifications and the identification of gaps in the Levels of Service performance.

#### Site Survey and Mapping

A site survey was undertaken by the project team with Council staff and subsequent mapping was prepared to identify the key opportunities and constraints of the study area.

#### Workshops

The project team undertook workshops with relevant Council staff, DoT and LXRP, to discuss preliminary findings from the Property Market Assessment and the Movement and Place Assessment to further inform this Background Review.

## **Design Critique**

The Design Critique adopts a critical lens on the existing study area and provides opportunities to address identified issues. This takes into account the new station design and potential for the Council owned sites to deliver new infrastructure and uses.

# 2.0 Context

# 2.1 Existing Conditions

This section provides an overview of existing conditions of the study area within the Greensborough Activity Centre. The following attributes, opportunities and constraints are noted:



# **Activity & Land Use**

#### **Activity Centre**

- Land uses generally consist of retail, community services and residential. Although there is food and beverage offerings, it should be noted that there is limited provision of uses to encourage or facilitate a night time economy.
- Development generally consists of a low to mid rise scale, with the exception of more recent development fronting Greensborough Walk.
- A large portion of land is used for a mix of at grade and multi-deck car parking, which further encourages private vehicle usage.
- The existing Activity Centre Zone (ACZ) height controls enable the development of significant building heights.

#### Study area

- Centrally located in Greensborough and is proximal to Main Street shopping centre (north) and an established residential area (south).
- Comprises a cluster of civic uses and community facilities, including Banyule Council offices, WaterMarc, Youth Services, Greensborough Day Surgery and Greensborough Train Station.
- Provision of public open space including Poulter Avenue Reserve.
- A large portion of land is used for car parking, resulting in a lot of underutilised space.



# Public Transport & Vehicle Movement

- The study area is well serviced by public transport (rail and bus), however is also largely connected by private vehicles.
- Passenger rail services are available at Greensborough Train Station (Hurstbridge Line) and provide access to the Melbourne CBD and inner areas for employment opportunities.
- Greensborough Train Station is situated south-east of Main Street and is poorly connected to the rest of the study area, including Main Street retail core.
- Several bus stops are located in the study area, including on Main Street, Grimshaw Street, Para Road and Flintoff Street.
- Bus stops often lack basic infrastructure, such as shelter, seats, lighting and passenger waiting areas.
- Bus stops are located on the opposite side of the road to Greensborough Train Station and require pedestrians to cross Para Road
- Various locations are used for car parking and include both at-grade and multi-deck structures. A number of these sites are Council owned assets.
- The location of car parking is poorly connected to attractions in Greensborough. The Stubley Court car park, Henry Street car park and the Howard Street car park require people to cross Grimshaw Street to access Banyule Council offices, Watermarc and Main Street retail core.

# Item: 5.1





# Active Transit & Connectivity

- Pedestrian connectivity is compromised by the hilly topography and lack of integration between major transport nodes, shopping precincts and community infrastructure.
- The quality of the pedestrian experience between Main Street and Greensborough Train Station is poor, due to the lack of public infrastructure, minimal way-finding signage and connectivity constraints caused by major roads.
- Recent improvements to the pedestrian experience include Greensborough Walk, that provides a pedestrian and cycling connection from Main Street through to Flintoff Street.
- Provision of pedestrian-friendly infrastructure on Main Street and Greensborough Walk including wide footpaths, street furniture and street lighting.
- With the exception of Main Street (on road), there is limited dedicated cycling paths.
- The existing footbridge over the rail line, offers pedestrian and cycling connectivity from Main Street to Poulter Reserve and the Plenty River Trail from surrounding residential areas.
- Existing areas at the rear of Main Street present as an undesirable pedestrian experience due to retail loading areas and prioritisation of cars through the space.
- Poor connectivity to nearby green spaces as disrupted by roads, topographical variations and a rail barrier.



# Public Realm & Environment

- Although the Greensborough Activity Centre has experienced some growth over the last 10 years, there has been limited to no public realm upgrades, with the exception of Greensborough Walk and recent Main Street streetscape upgrades.
- The study area is characterised by its undulating topography with the heavily treed ridgeline to the north-east, providing a distinctive and highly valued backdrop.
- The lack of a legible street network, way-finding (formal and passive) and varied topography restricts line of sight to key amenities, i.e. the existing train station entrance.
- Inactive side streets and laneways with minimal passive surveillance or lighting leading to safety concerns.
- The Plenty River Trail adds recreational value to Greensborough and features playgrounds, sports fields and bushland.
- Sense of arrival to Greensborough from the train station is diminished by the view of the gravel carpark at 15-17 Flintoff Street.
- Lack of break out spaces with suitable street furniture and shading for pedestrian comfort and safety, with the exception of Main Street and Greensborough Walk.
- Poor connectivity to the open space abutting the existing vehicle accessway from Grimshaw Street to Para Road.
- The majority of public toilets in Greensborough are provided at Greensborough Plaza, Watermarc and parks, and are not accessible at all times of the day.



#### LXRP Station Design

As part of the Hurstbridge Line Duplication, the existing Greensborough station will be redeveloped.

It is understood that the proposed station design includes:

- Continued use of the existing pedestrian crossings on Para Road and Flintoff Street to access the station precinct.
- At grade access to a new station building, positioned in a similar location to the existing building.
- A covered pedestrian bridge and concourse with 24/7 access, with stair and lift access to Poulter Ave.
- One bicycle storage facility and additional bicycle hoops.
- Realigned car parking spaces.
- Space for a future bus interchange has been considered, but there
  is no commitment to it's delivery in this location, or any other in the
  centre.

The provision of a new station is a significant investment in the centre that had the potential to resolve many access and connectivity issues. Space for a future bus interchange has been considered, but there is no commitment to it's delivery in this location, or any other in the centre. The limited scope of works means that improved pedestrian and cycling access to and from the station and throughout the Activity Centre still need to be provided.

Council has provided feedback on the designs and has adopted it's preferred Urban Design Principles for the project. These have not been directly responded to by LXRP, however Council continues to advocate for improvements, including the delivery of a bus interchange and shared user path between Greensborough and Eltham.

The current status (at the time of this report) of the project is outlined below.



#### 2019

- Site investigations
- Community consultation



## Early 2020

- · Site investigations
- · Planning consultation



#### Late 2020

- Community consultation
- · Station precinct layouts announced
- · Enabling works begin



#### 2021

- · Station designs released
- · Construction begins



#### 2022

Works complete

Greensborough North-East Gateway Integrated Strategic Plan - Background Review

# Item: 5.1



"igure 01 - Design of the new Greensborough Station entrance from Main Street

Figure 02 - Design of the new Greensborough Station entrance from Poulter Avenue

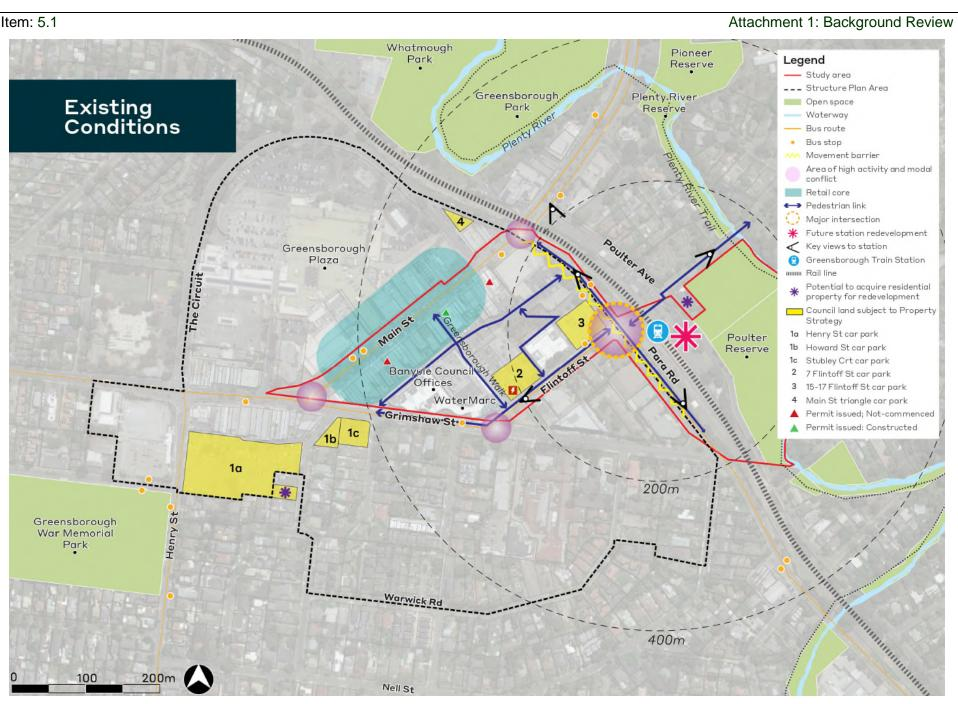
## Opportunity that a New Station Provides

Council must now decide how to respond to the new station, acknowledging the improvements on the existing infrastructure whilst recognising the opportunities that have been missed. Council can now begin the process of addressing the challenges of creating a more integrated, connected and accessible Activity Centre.

The ability to catalyse development and high-quality public realm are opportunities that a new train station present for Council. Council can now use the provision of this new infrastructure, in addition to Council owned sites within the precinct, as a basis for urban renewal and further investment in the centre to improve the public realm and catalyse private investment in the locality. In turn this will lift the image, perceptions, safety, functionality and overall attractiveness of the centre.

The Property Strategy provided at Section 9 of this report identifies some opportunites that can be further investigated to support further urban renewal.

# Attachment 1: Background Review



# Attachment 1: Background Review

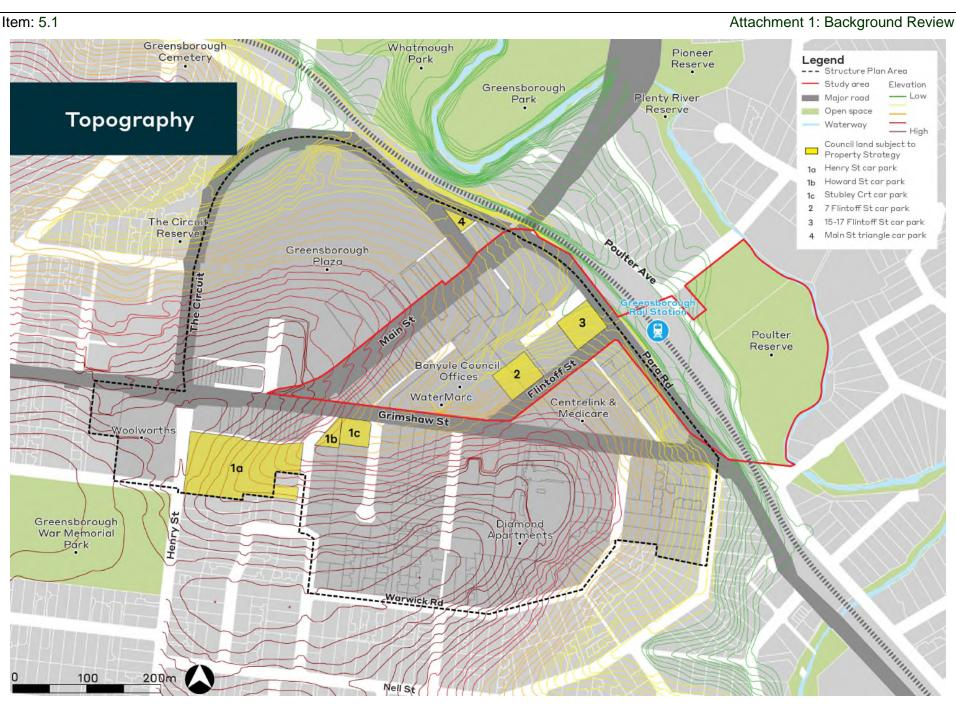




Figure 03 - View of commercial building on Main Street looking south-east



Figure 04 - View from Flintoff Street looking north-west towards 7 Flintoff Street car park



Figure 05 - View of Flintoff Street looking south-east



Figure 06 - View of pedestrian laneway from Main Street looking south



Figure 07 - View of bus stop on Flintoff



Figure 08 – View of railway tracks from pedestrian overpass looking north



Figure 09 - View of Pope Place looking



**Figure 10** - View of staircases looking south towards 7 Flintoff Street carpark



Figure 11 – View of pedestrian overpass from Poulter Avenue looking west



Figure 12 – View of Poulter Reserve playground



Figure 13 - View of Grimshaw Street looking south-east towards Flintoff Street



**Figure 14** - View of Flintoff Street looking east towards Greensborough Train Station

16

Greensborough North-East Gateway Integrated Strategic Plan - Background Review

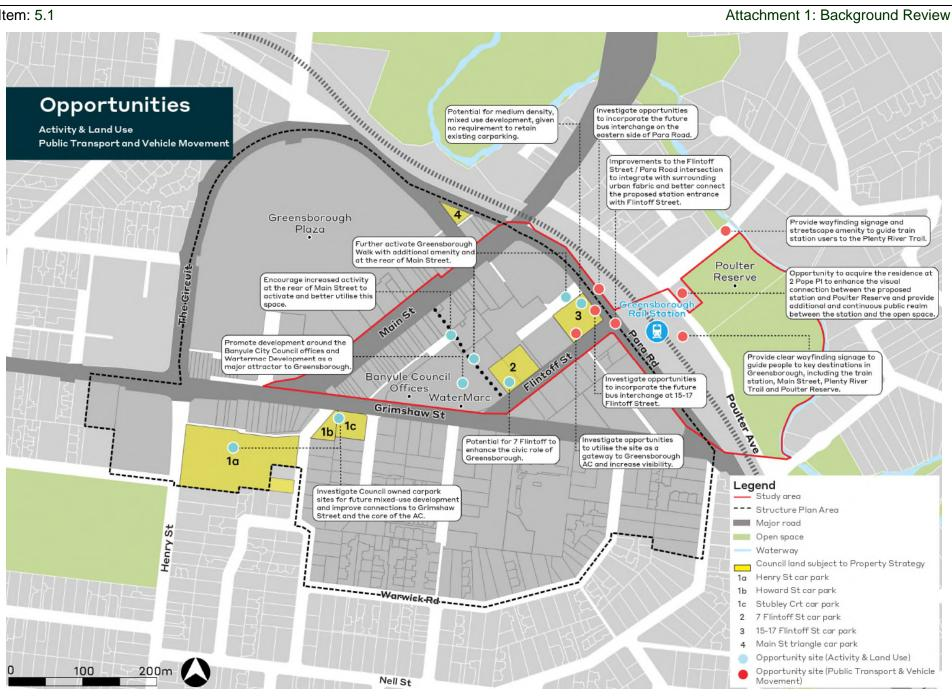
# 3.0 Design Critique

This section provides a critical analysis from an urban design perspective of the study area and Council-owned sites throughout the Activity Centre. Identified opportunities will explored in the following Stage 'Concept Options'.

Design Critique	Opportunity	
The Greenbook is the overarching Strategic document that sets the preferred vision for the AC. It seeks to encourage innovative urban design, ease of movement and connectivity and public realm and landscape improvements. However, since it's endorsement in 2006, little to none of the strategies have been realised.	This project will build on the relevant recommendations of the Greenbook (among other strategic documents) to identify and promote best practice design interventions, built form and land use that are economically sound and ensure a net community benefit, where possible.	
Existing policy identifies the roof space of the existing multi-deck car park located at the rear of 7 Flintoff Street, as a potential future 'town square'. It is noted that there is minimal civic space within the study area and indeed the AC, however the notion of one large 'space', which is fairly detached both physically and visually from much of the AC, is not considered the best approach.	Although there is potential for 7 Flintoff Street (including the roof space) to enhance the civic role of Greensborough, given its proximity to community facilities and Council services, further thought should be given into a series or hierarchy of 'breakout' civic spaces, that are more usable and more aligned with an AC of this size.	
Lack of higher density, mixed use and transit oriented development in central areas of Greensborough to provide opportunities to eat, sleep, work, and live in the location.	Utilise council owned car park sites to promote this mixed use, multi-storey development, in particular 7 and 15-17 Flintoff Street due to proximity to Greensborough Train Station. 15-17 Flintoff Street also plays an important entry/gateway role to the precinct and Activity Centre and should be highlighted through built form and public realm improvements.	
	Facilitation of a night-time economy should also be encouraged through mixed use development opportunities.	
The study area lacks a consistent character, given the current mix of; more recent institutional scale built form, smaller scale community buildings (low scale medical facility under-development at 13 Flintoff Street), streetscape 'voids' (at grade car parking) and low scale residential dwellings. Contributing to this is the poor public realm treatment and lack of consistent street tree planting and landscaping.	Encourage multi-storey developments in Greensborough AC with active ground floor uses that positively contribute to the streetscape amenity and provide economic and community benefit. Attention should be paid to the 'voids' in the streetscape and how future built form/uses integrates with the public realm.	
Lack of residential development in Greensborough AC to stimulate the day and night-time economy.	Promote mixed-use development with a residential component to enable residents to live close to services and amenities in Greensborough AC.	
	Promote development in transitional interface areas around Greensborough Train Station to provide a link between the station and the core,	
Absence of an anchor / major attractor in Greensborough, such as a hospital or university, to make it a specialised Activity Centre.	Promote development around the Banyule City Council offices and WaterMarc Development as a major attractor to Greensborough,	
Large amount of land in Greensborough AC is used for car parking - approximately 4,700 car park paces (Greensborough Parking Plan)	Consider the integration and consolidation of council car park sites in future redevelopment. Potential for high density, mixed use development at 15-17 Flintoff Street with alternative solutions for basement parking.	
Curved streets and irregular grid layout result in impaired way-finding within the study area.	Provide clear wayfinding signage to guide people to key destinations in Greensborough, including the train station, Main Street, Plenty River Trail and Poulter Reserve.	

Background Review - Greensborough North-East Gateway Integrated Strategic Plan

Design Critique	Opportunity
A future bus interchange to service Greensborough Station is unfunded and not included in the delivery of the station redevelopment.  A potential future bus interchange station on Para Road (opposite Greensborough	Investigate opportunities to incorporate the bus interchange on 15-17 Flintoff Street and/or on the same side as the train station on Para Road for a more seamless connection.
A potential roture bus interchange station on Para Road (opposite Greensborough Station) presents an issue for pedestrian and cycling safety and will need to be appropriately addressed.	If the future bus interchange is to be located at 15-17 Flintoff Street, consideration should be given to the use and built form outcome of the air space above.
	Connectivity and public realm improvements to the Flintoff Street/Para Road intersection are required as the upgraded station development does not seek to integrate with the surrounding urban fabric or existing connections.
There is a lack of formal and/or passive way-finding throughout the AC, to direct users to Greensborough Train Station, Plenty River Trial, Main Street or Poulter Reserve.	The dramatic topography and the proposed location of the upgraded station building (on Para Road), further demonstrates the importance of a considered way-finding strategy in the form of formal signage and consistent material and streetscape treatments.
Limited connectivity between the Plenty River Trail and Greensborough Train Station (and the study area and broader AC).	Upgrade Pope Place and the road reserve between Grimshaw Street and Para Road as a green corridor for attractive pedestrian and cycle access to Greensborough Train Station and the Plenty River Trail.
	Improve access between the Plenty River Trail and Greensborough train station to encourage greater usage of broader trail connections to the Yarra River, Diamond Creek and Hurstbridge off-road trail networks.
It is understood that the proposed concourse and stair/lift approach identified in the LXRP station upgrade, hampers connectivity and ease of movement between the Plenty River Trail and Greensborough Train Station (and the study area and broader AC).	If a more desired connectivity outcome can not be achieved as part of the station upgrade, additional way-finding and surrounding public realm improvements will be required to ensure physical and visual connection between the study area and the Plenty River Trial and Poulter Reserve.
It is noted that the existing footbridge over the rail line provides greater connectivity and ease of movement between Para Road and Poulter Avenue. This is due to the provision of an uninterrupted bridge and ramp, allowing access for both pedestrians and cyclist.	Opportunity to acquire the existing residential dwelling located at 2 Pope Place, to further enhance the visual connection from the proposed station concourse to Poulter Reserve and the treed backdrop.
Poorly developed links between car parking and Main Street shops.	Improve connections between car parking and destinations through public realm improvements and more pedestrian crossings, especially along Grimshaw Street and Para Road.



Ordinary Meeting of Council - 4 October 2021 Page 49

- 2	
-6	
	τι

Design Critique	Opportunity	
Although Greensborough Walk provides improved pedestrian access from the study area to Main Street, there is still further interventions and improvements required to	Investigate the vehicle accessway connecting Grimshaw Street and Para Road to create a more direct connection through to the station ie. A raised 'walk/platform'.	
ensure improved connectivity from Main Street/study area, to the station.	There is opportunity to further activate Greensborough Walk with additional public realm improvements (shade and vegetation) and encouraging activated uses such as food and beverage along the walk to facilitate a more vibrant and interactive streetscape experience.	
	Note: A successful outcome may result in part of 15-17 Flintoff Street being used for civic/connectivity purposes.	
Given the heavy reliance on private vehicle usage within the AC, there is poor cycle connectivity, due to mode conflicts.	There is an increased need to identify and provide dedicated/safe cycling connections within the AC - in particular to the station. Investigate the incorporation of safe cycle lanes along Para Road.	
The existing station provides a bike storage facility within the Poulter Ave car park, resulting in cyclists on the Para Road side, being required to cross the foot bridge in order to utilise the facilities.	The Station design response should consider provision of additional bike parking and bike storage along Para Road. There is opportunity to further integrate this into the surrounding public realm.	
Steep slopes along Grimshaw Street and Flintoff Street impede walking and cycling in the Activity Centre.	Carefully respond to topography to ensure direct connection between public transport nodes. Encourage the utilisation of existing side streets and laneways to provide through connections.	
The amount of staircases, inclines and level changes in the AC makes it difficult and uncomfortable to traverse.	Provide level access through elevated walkways to facilitate safe and convenient access through the AC.	
	Note: It is acknowledged that inclines/ramps are considered one of the most uncomfortable walking conditions - further consideration is required to ensure any elevated walkway, provides a comfortable and safe walking experience.	
Streets around Greensborough AC are characterised by an absence of activated street interfaces.	Explore opportunities for wall treatments on blank interfaces, such as public art and green walls.	
	Increase active edges along priority pedestrian streets to encourage increased continuity of activity and informal surveillance along walking links and streets.	
The gateway from Greensborough AC to the train station lacks identity and prioritises vehicle access.	Create a sense of arrival through the use of built form, landscaping, street design and artworks to reinforce sense of place and legibility between the station and retail core.	

7	Design Critique	Opportunity
7	Lack of inviting public realm, civic spaces for people to gather and socialise and activated streets along key pedestrian routes (i.e. Main Street and Grimshaw Street).	See opportunities re: civic break out space in 'Activity Centre'.
		It is noted that Greensborough Walk and its potential for better connection with the vehicle access way connecting Grimshaw Street and Para Road, provides a canvas for future civic spaces and active/vibrant uses.
ment		Improve the public realm experience along main roads with widened footpaths and community infrastructure where space permits or can be attained through setbacks or street design (e.g. acquiring on road car parks).
	Car-centric streetscapes dominated by car parking and road infrastructure.	Improve the public realm and quality of streets through consistent treatment improvements and targeted interventions, such as street trees, wayfinding measures, consistent palette of materials etc.
		Provide active ground floor uses in new development, with car parking located at upper levels to create a vibrant streetscape tailored to pedestrians.
	Although Greensborough and indeed Banyule is recognised and valued as 'green' in character, Greensborough AC offers little in the way of street greening, resulting in an increase to the urban heat island effect in the area.	Provide more greenery/street trees and landscaped areas to promote benefits of the urban forest in the AC, especially through any redesign of the road at the rear of Main Street.
		Use increased 'greening' as a way of better visually connecting Poulter Reserve with Main Street.
Ī	With the exception of Main Street and Greensborough Walk, the widths and quality of footpaths are not considered conducive to a pedestrian friendly streetscape. This is of particular concern along Para Road, directly connecting the station concourse (existing and proposed station).	Opportunity to improve the immediate public realm around the station to ensure pedestrian flow and safety is considered.
		Use public realm improvements and landscaping to contribute to a gateway presence on Para Road, adjacent to the train station.
	Lack of landscaping treatments surrounding Greensborough Station (existing and proposed station).	Maximise opportunities for landscaping on streets surrounding the train station to enhance the public realm and provide a form of passive way-finding to the station.
	Poor connectivity to green spaces in Greensborough, disrupted by roads, topographical variations and rail barrier.	Utilise Council land assets and the road reserve connecting Grimshaw Street and Para Road for public realm improvements and to form connections between public spaces.

environment)

# 4.0 Vision & Principles

# 4.1 Vision

The Greensborough Integrated Plan presents an opportunity to present a long-term vision for the study area to guide better development outcomes and improved public realm design, utilising significant Councilowned sites within the Activity Centre. The vision is a working draft that is intended to be tested further with the community and key stakeholders. It is informed by an analysis of vision and principles in existing strategies (see Appendix B) and will undergo further community testing.


This vision aims to guide the detailed strategies and actions for the Plan and is based on a consolidated set of principles, as shown on the following pages.

Enhanced permeability and built form design within the civic core of Greensborough drive the development of an integrated and people-focused centre. Quality public realm and landscaping contribute to an overall sense of identity and provide important pedestrian linkages between precincts, to contribute to a cohesive centre.

People move easily between the Poulter Reserve/ Plenty River trail, the proposed train station and the Main Street retail core, through activated public spaces and a 'green spine' along the rear of Main Street shops where they also gather and recreate.

Higher density-built form offer opportunities for increased service provision and a diversity of activity that is accessible to all.

Background Review - Greensborough North-East Gateway Integrated Strategic Plan



# 4.2 Principles & Objectives

# Place & Identity

# Create a new 'heart' for Greensborough that is a vibrant civic space with urban environments that promote a sense of place.

- Create a strong sense of civic identity through the development of 7 and 15-17 Flintoff Street, with urban realm improvements that respond to the steep topography of this precinct, including its interface with shops on Main Street.
- Provide a human scale streetscape interface along key pedestrian routes, including Flintoff and at the rear of Main Street shops, to encourage increased active movement from Main Street to the train station.
- Visually link the Greensborough station, Main Street and abutting streetscapes, through a major pedestrian and public open space connector at the rear of Main Street shops.
- Promote Greensborough Walk and pedestrian routes through the inclusion of local art installations and active uses that encourage kerb side dining.

# **Connection & Integration**

# Integrate all built form, public spaces and pedestrian connections through creative design and improved activation.

- Enhance streetscape amenity along Para Road, Flintoff Street and at the rear of Main Street shops by:
  - Incorporating passive and formal wayfinding.
  - Consistent landscaping and canopy tree provision.
  - Activated front facades, that improve passive surveillance for safety and amenity.
  - Urban realmenhancements that carefully consider the topography and improve pedestrian amenity and ease of movement.
- Create a new and significant pedestrian and open space connection along the rear of Main Street by:
  - Re-prioritising vehicle movement and pedestrian right-of-way, to create a pedestrianised thoroughfare, partly closed to vehicles.
  - Ensuring any new development has dual frontage, with activated facades to the rear.
  - Encourage uses that spill-out into the shared space.
  - Create clear and direct access from this space to Greensborough walk and the station.
- Encourage fine grain movement through development sites, including
  pedestrian links through 7 Flintoff Street and as necessary through
  15-17 Flintoff Street, to allow for improved connectivity from
  Greensborough Walk through to the station.
- Ensure all pedestrian connections and spaces are safe, well-lit, provide passive surveillance and are activated through a diversity of uses.

# Accessibility

# Character and Design

# Improve access to transport options, and in particular improved walking and cycling links.

- Create safe, direct, and visually engaging access for pedestrians and cyclists from Main Street (south) to the train station, via the rear of Main Street.
- Provide improved public realm interventions and community infrastructure along Para Road and Flintoff Street, as well along new pedestrian connections.
- Provide direct access to and from transport/bus interchanges, with the train station and retail core, that promotes safety for users and clear crossing points.
- Utilise innovative design and landscaping to carefully consider topographical constraints at the rear of Main Street, to provide accessibility for all.
- Ensure all new pedestrian links through 7 Flintoff and 15-17 Flintoff sites are designed to provide access for all.
- Improve linkages through Greensborough Station to the Activity
  Centre and with Poulter Avenue Reserve through active and passive
  wayfinding and prioritisation of pedestrian movement to and from the
  station.
- Facilitate movement through Greensborough Walk as a major pedestrian thoroughfare to key destinations in Greensborough Activity Centre.

# Enhance the streetscape character through excellence in urban and built form design.

- Achieve high quality design outcomes along Flintoff Street and Para Road, that aligns with the areas strategic prominence, to encourage a 'preferred' character for the Activity Centre. To be used as a precedent for future development proposals.
- Enhance the 'green' character of the precinct with development
  that incorporates streetscape planting and landscaping in the
  private domain. Setbacks should be provided along Flintoff Street
  that respond to the adjacent residential context, with space for tree
  retention and planting of new large canopy trees.
- Utilise any development opportunity to promote sustainability and ESD principles in the design of new buildings and streetscapes, that will encourage growth and change on other sites.
- Design buildings to provide natural surveillance opportunities of public spaces (using CPTED principles) in both the public and private domain to increase safety and comfort for the community.
- Retain Greensborough's significant landscape character by contributing to the overall tree canopy cover and ensuring key viewlines are uninterrupted.

# Adaptability

Promote a resilient and adaptable activity centre through a diversity of activities and spaces.

- Use Council-owned development sites to set a clear precedence for high-quality and adaptable/mixed-use building designs.
- Promote an economically feasible and efficient use of Council owned sites, that aim to provide a level of community benefit.
- Ensure any interim uses or built form within Council owned sites are future proofed to allow for future higher order outcomes.
- Encourage a diversity of land uses along Flintoff Street, Para Road and at the rear of Main Street that seek to promote vitality and extend the hours of activity and use of Activity Centre infrastructure.
- Where practicable, encourage the provision of housing diversity on Council owned sites, including social and/or affordable housing.
- Development of Council owned sites should be designed to allow for short and long term opportunities for street activation and public realm integration.



# 5.0 Next Steps and Options

The next step for the Greensborough Integrated Plan project is to bring all the technical background inputs together, to consider urban design and land use options for the study area. This will include considering options for the sale or retention of Council owned sites and their integration with surrounding streets and land uses.

The table below gives a high-level summary of the factors to be considered in the development of options that would be guided by the vision, objectives, and principles of this plan.

Table 1 - Summary of Options

Council lever	Options	Principle/ Objective	Cost/ Issues
Investment in existing public realm/ streetscape works	<ul> <li>Enhance the existing street network with public realm works and planting (including street trees that reduce the urban heat island effect)</li> <li>Improve frontages on Flintoff St with setbacks on sites and canopy tree planting</li> <li>Improve the public realm along/within the 'Grimshaw to Para Rd accessway' and its connection with Greensborough Walk – incl. break-out spaces, pedestrian thoroughfare to station, landscaping and open space.</li> <li>Create a strong civic identity through the study area.</li> <li>Enhance the Flintoff St/ Para Rd intersection with a gateway site and increased pedestrian permeability (incl. signage, materials and designs that create links with the station entrance and design).</li> </ul>	Place and Identity	Cost is variable and subject to preferred level of investment & preferred commitment to renewal strategy. Short- and long-term delivery options.
Investment in road traffic improvements and movement	<ul> <li>Improve integration and movement with the train station, especially a pedestrian crossing at Flintoff/Para Rd.</li> <li>Investigate location and design options for a bus interchange.</li> <li>Consider on-road bicycle lanes (either markings or protected).</li> <li>Incorporate end-of-trip cycle infrastructure on Para Rd.</li> </ul>	Connection/ Integration     Accessibility	Cost is variable     Dependent on negotiations with DoT and VicRoads for works and/or funding.
Property rating and charging schemes	<ul> <li>Activate unused spaces with kerb-side dining/trading.</li> <li>Encourage dual frontage of retail buildings on Main Street (with rear access to the accessway, with kerb-side dining at the rear frontage to further create a shared-space.</li> <li>Improve pedestrian links to Henry St carpark from Flintoff St, through existing development or new links.</li> </ul>	Adaptability	Positive to business     Loss of rate revenue to Council (could be seen as investment in kind?)     Could possibly be targeted to certain outcomes?

Background Review - Greensborough North-East Gateway Integrated Strategic Plan

Council lever	Options	Principle/ Objective	Cost/ Issues
Develop/ sell/ Council land parcels	<ul> <li>Increase setbacks that contribute to public realm to create wider public spaces.</li> <li>Improve access and pedestrian movement through the Henry Street carpark (between Henry and Howard Streets).</li> <li>Improve pedestrian movement and signage through 7 Flintoff St to Greensborough Walk/'Grimshaw to Para Rd accessway'.</li> <li>Consider development options at 7 Flintoff St carpark that enhances the public realm at Greensborough Walk.</li> <li>Investigate development outcomes that activate adjacent streets /accessways and provide potential open space opportunities.</li> <li>Work with adjoining property owners to consider development opportunities.</li> <li>Consider the sale of some sites to assist in retaining others for net community benefit.</li> <li>Consider any interim uses or built form on Council owned sites that can be future proofed to allow for future higher order outcomes.</li> <li>Investigate both long and short term land use opportunities.</li> </ul>	Place and Identity Connection/ Integration Character and Design Adaptability	Market dependent     Council can give up control of outcome/ timing     Cost and risks to Council (if joint venture or own development)     Can engineer better conditions for investment (e.g. land swap)     Loss of sale income balanced against any net benefit to community     Provide incentives to encourage private sector investment.
Land use planning	<ul> <li>Create conditions that provide opportunity for urban renewal and future urban transformation.</li> <li>Encourage a diversity of land uses, including uses that encourage activation of the public realm, both day and night.</li> <li>Investigate appropriate planning scheme mechanisms to support land use and development outcomes.</li> <li>Consider Planning Policy to require high quality design outcomes and ESD standards.</li> <li>Investigate public-private partnerships to deliver social and affordable housing outcomes.</li> <li>Increase public open space and passive spaces within development sites.</li> </ul>	Place and identity Character and Design Connection/ Integration	Possible planning scheme amendments     May need to offer greater development opportunity (into the future) in return for greater public benefits

Council lever	Options	Principle/ Objective	Cost/ Issues
Land acquisition	<ul> <li>Investigate integrating Council sites with adjacent lots to enhance development opportunities, as well as create consistent public realm interfaces, and improved options for highest and best use with a community benefit (e.g. social/affordable housing and private residential above).</li> <li>Investigate access through the rear of the Savers car park to provide continuous at-grade access from the rear accessway to Para Rd.</li> </ul>	Place and identity     Character and Design     Connection/ Integration	Expensive     Planning scheme amendment may be required e.g. PAO application     Time and clear strategy needed + justification
Marketing and vision	Set a clear vision and commitment to revitalisation that the market can see and respond to.  Set a precedence for design excellence by developing one site e.g. design competition.  Enhance the public realm as a first step to set a vision for change.  Implement a vision for significant public realm works in the 'Grimshaw to Para Rd accessway'/Greensborough Walk, with design and development overlays for adjacent sites.	Place and identity	Market will have something more tangible to respond to.     Most likely needs to be accompanied by actions and investment by Council     Value proposition not clear     Target investment market unclear
Seek State Government Assistance	Work with DoT and VicRoads to provide a bus interchange close to the train station.  Negotiate opportunities to provide a protected bicycle lane on Para Rd and Flintoff St.  Explore opportunities for Government services or regional working hub building as a post COVID opportunity.  Use Council land to work with State Government on shared opportunities, where appropriate.	Accessibility     Connection     Integration	Likely to be viewed as peripheral location State budget limitations Likely to need Council to demonstrate value proposition. Rationalisation of public transport and use of VicRoads roads could improve amenity and land use outcomes

# PART B TECHNICAL ANALYSIS

# 6.0 Planning & Policy Context

# 6.1 Planning Context

# 6.1.1 Planning Policy Framework

The Planning Policy Framework (PPF) provides a context for planning and decision making. It seeks to ensure that the objectives of planning are fostered through appropriate land use and development policies and practices which integrate relevant environmental, social and economic factors in the interests of net community benefit and sustainable development.

The PPF recognises the importance of activity centres, as focal points for investment, high-quality development, activity and living. Activity centres provide for a wide range of land uses and are opportunistic for housing and mixed use development close to amenities.

# 6.1.2 Municipal Strategic Statement

The Municipal Strategic Statement - MSS for Banyule outlines a number of objectives and strategies relating to various land use and development themes including, housing, transport and infrastructure, natural environment and cultural heritage. It recognises the key issues relating to each theme and provides policy directions and objectives.

# 6.1.3 Local Policy Framework

The City of Darebin Planning Scheme contains local policies relating to Greensborough Activity Centre. **Clause 21.08** identifies local places in Banyule of strategic significance. Greensborough Activity Centre is well-placed to develop as a desirable urban centre and provide a range of residential, leisure, recreational, retail, health and well-being, and commercial opportunities.

**Clause 21.07** promotes a mix of land uses and greater housing densities n locations that offer access to public transport. Greensborough Activity Centre is serviced by rail and bus and is a preferred location to facilitate sustainable transport.

It is noted that the Local Planning Policy Framework is currently being translated to into the new integrated PPF and Municipal Planning Strategy (MPS) as part of amendment VC148. Although the translation exercise will require a review of LPPF content, key local issues and strategic directions from the LPPF will be retained.

#### 6.1.4 Relevant Policies

The following list is a selection of State and Local policies relating to Greensborough Activity Centre in the City of Banyule.

For the complete summary of the policies referred to, see Appendix C.

#### State Planning Policy Framework

- Clause 11 Settlement
- Clause 15 Built Environment and Heritage
- Clause 16 Housing
- Clause 17 Economic Development
- Clause 18 Transport
- · Clause 19 Infrastructure

## **Local Planning Policy Framework**

- Clause 21.03 Cultural Heritage
- Clause 21.04 Land Use
- Clause 21.06 Built Environment
- Clause 21.07 Transport and Infrastructure
- Clause 21.08 Local Places
- Clause 22.02 Residential Neighbourhood Character Policy
- Clause 22.04 Non-residential Use and Development in Residential Zones Policy

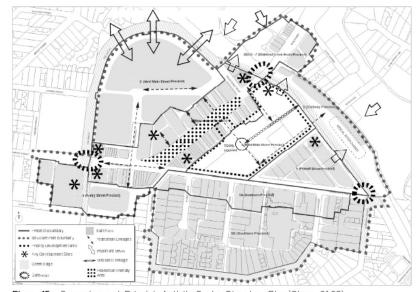


Figure 15 - Greensborough Principle Activity Centre Structure Plan (Clause 21.08)

# 6.2 Policy & Statutory Context

A review of relevant State, Regional (Banyule) and the Local policy specific to Greensborough has been undertaken. Findings relevant to Greensborough Activity Centre and future development opportunities within the study area are noted. Strategic documents have been grouped by theme, as shown.

A complete summary of the strategic documents that have been reviewed is provided in Appendix D.



# **Activity Centre**

Plan for the growth and development of activity centres.

# **Transport**



Focus on improving access and mobility.

#### Public Realm



Facilitate public space opportunities and place-making



#### **Environment**

Maintain and enhance natural landscapes and embed sustainable change.



#### **Arts and Culture**

Promote the arts and cultural sector.



## Community

Plan for current and future residents, workers and visitors.

# Strategic Documents

### **Activity Centre**

- Plan Melbourne
- The Greenbook Greensborough Principal Activity Centre Plan
- Greensborough Activity Centre Urban and Landscape Design Guidelines for Precincts 2, 5 and 6

## **Transport**

- Banyule Integrated Transport Plan
- Greensborough Activity Centre Transport Masterplan
- Banyule Walking Strategy
- Banyule Bicycle Strategy

#### **Public Realm**

- Banyule Public Open Space Plan
- Urban Forest Strategic Plan

#### Arts and Culture

- Banyule Arts & Culture Strategic Plan
- Banyule Recreation Plan

#### Community

- · Banyule Council Plan
- Banyule Public Toilet Strategy
- · Banyule Disability Plan
- Banyule Economic Development Plan

33



# 6.2.1 Key Findings

#### **Activity Centre**

The study area is located in Greensborough Activity Centre, which is identified as a Major Activity Centre in strategic policy. Future development of Greensborough Activity Centre is intended to include higher building densities, a mix of land uses, intense development around transport nodes and maintain the visual prominence of natural attributes and visual linkages. The study area is situated in 'East Main Precinct' where the preferred development includes a Town Square. This precinct also provides opportunities to develop a mixed use city block that incorporates retail, commercial and residential uses in the heart of Greensborough Activity Centre.

## **Transport**

The study area provides opportunities to encourage active transit given proximity to public transport infrastructure and centralised location in Greensborough Activity Centre. Upgrades to transport infrastructure in Greensborough Activity Centre consist of Greensborough Station redevelopment, road upgrades and intersection improvements.

#### Environment / Public Realm

Banyule has an abundance of valued vegetation and open spaces, which are integral to urban character. The urban forest contributes to the aesthetic and functional value of urban environments for residents, workers and visitors to visit, dwell and spend. New development should embed sustainable practices to address key environmental challenges. The urban forest can create a more walkable urban fabric by reducing surface temperatures and enhance community conceptions of public spaces.

#### Arts and Culture

Banyule is recognised as having a rich cultural heritage and dynamic artistic and cultural community. New development should promote the sector to increase its appeal to residents and visitors, by establishing dedicated cultural spaces and providing opportunities to integrate with planning for activity centres.

Recreation and leisure is a key component for livability and placemaking outcomes. Greensborough has an array of community leisure facilities to support the community. Consideration for changing demographics and shift in cultural attitudes will help guide the provision of facilities in Banyule.

### Community

Improvements to the built form in Greensborough will create a more attractive environment for residents, workers and visitors to visit, dwell and spend. Economic strengths of Greensborough include the strong retail core, road/rail access and service-based activity, such as health and education. Key issues for progressing the local economy include a declining manufacturing base, slowing retail growth and rising unemployment.

Opportunities for economic development include a more diversified employment base, a focus on professional employment and entertainment uses, greater uses for industrial sites, a focus on tourism offer and opportunities for social enterprise support that promote economic growth while contributing to social or environmental goals.

# 6.3 Vision & Principles Review

A review of existing visions/principles/objectives from strategic planning documents and Council information was undertaken to inform the preferred future outcomes of the project study area.

The analysis adopts a traffic-light system to indicate the level of relevance of each vision/principle/objective for the study area. A brief explanation justifies the level of relevance that has been assigned to the Principle/Vision/Objective.

The analysis informs the revised vision and principles for the study area in Appendix B.

Vision/principles/objectives from the following existing strategic documents (as provided by Council) have been reviewed:

- The Greenbook (Greensborough Principle Activity Centre Plan);
- The Greensborough Urban and Landscape Design Guidelines;
- Local Planning Policy 37.08 Activity Centre Zone (East Main Street Precinct);
- Greensborough Urban and Landscape Design Guidelines Precincts 2, 5 and 6;
- The Greensborough Transport Masterplan; and
- · Property Objectives.

# 6.3.1 Key Findings

Analysis of the existing relevant vision/principles/objectives from strategic documents demonstrates that given the high-level nature of most of these vision/principles/objectives, they are generally applicable and consistent with the preferred future vision of the study area precinct. There is an opportunity to use Council's land assets to ensure that community expectations are met for improvements to living conditions and economic performance to accompany population growth and change.

It should be noted that these vision/principles/objectives could be applicable to most urban activity centres, therefore there is a clear need to prepare a bespoke Vision and set of Principles that are reflective of the precincts unique status and future potential.



Background Review - Greensborough North-East Gateway Integrated Strategic Plan

# 7.0 Case Studies

This section outlines a number of case studies that demonstrate best practice design outcomes for station redevelopments. Key features of these stations include:

- Pedestrian accessibility
- Integration with abutting interfaces and surrounding areas
- · Provision of high quality open space
- · Formal and passive wayfinding
- DDA compliance
- Materiality and design
- CPTED and ESD Design Principles

Note: Stage 2 of this project will also investigate best practice outcomes for urban renewal sites and public open spaces, focusing on similar themes to those listed above. This analysis will be informed in part by the economic viability of each individual site.



# 7.1 Learnings for Greensborough

The following projects recognise train stations as a key public space and piece of infrastructure in a community. Key design features include public open space, wayfinding signage, eye-catching entrances, bus interchanges and end-of-trip facilities.

A key learning for Greensborough is the need to prioritise pedestrian and cyclist movement through the station. The case studies provide multiple entry and exit points on either side of the rail line in the form of staircases, lifts and DDA compliant ramps to ensure access for cyclists, pedestrians and disabled patrons. This can support the cycling based strategies, as well as public transport oriented policies, such as the Greensborough Activity Centre Transport Masterplan.

A key consideration for Greensborough Train Station are linking elements to integrate the train station with the activity centre and residential areas. Exemplar design responses provide formal and passive wayfinding, to direct users through the station and out into the town centre and the residential areas. The colour schemes at each station are vibrant and easily identifiable. Bus interchanges that are co-located with the train station are provided within the development or on the same side as the station, to increase the interconnectedness of the station.

The stations provide attractive and functional landscaping. This is important to ensure the station is inviting and attractive place to be in. The extent of space that has been reclaimed allows for significant public spaces that feature sports courts, bicycle trails and high level vegetation planting.

Figure 16 - Aerial view of Footscray Station

Greensborough North-East Gateway Integrated Strategic Plan - Background Review

# 7.2 Sunshine Station

Sunshine Station, located in Melbourne's west, is a key transport interchange that will continue to play a significant role within the transport network once the Melbourne Airport Rail project is complete.

The station is highly accessible, providing multiple entry and exit points on either side of the rail line. Importantly, the new station design includes elevators to and from platforms to ensure accessibility for people who are disabled or have poor mobility.

Public space is also provided at the station forecourt which helps to clearly identify the station entrance, as well as to integrate the development with the surrounding area.







Figure 17 - Sunshine Station

37

# 7.3 Footscray Station

Footscray Station is located in Melbourne's inner west, and serves as a key transport interchange for Footscray and surrounding suburbs.

The station is notable for its high levels of accessibility, particularly when it comes to making connections between the northern and southern side of the railway line. Staircases, lifts and DDA compliant ramps ensure that people of all abilities can easily access the station's platforms located under the superstructure. Further enhancing accessibility are clear wayfinding signs that direct users through the station and out into the Footscray town centre and the residential streets south of the rail line.

The station is located in a prominent position, flanking the southern edge of the town centre. The station's design responds to this interface by providing high quality public space that opens the station to the surrounding street scape.

The use of striking, modern design features and materials throughout the station precinct enhance it's prominence as a key destination within the Footscray town centre, while still ensuring that the design response is complementary to the heritage platform structures that have been retained on site.







Figure 18 - Footscray Station

Greensborough North-East Gateway Integrated Strategic Plan - Background Review

# 7.4 LXRP Sky Rail Stations

As part of the Level Crossing Removal Project, a number of elevated 'sky rail' stations have been built across Melbourne's south eastern suburbs. Stations that have been delivered include Carnegie, Murrumbeena and Hughesdale stations on the Cranbourne/Pakenham line.

A notable feature of the new stations is the high levels of public open space that have been created through the elevation of both the station and the rail line. The extent of space that has been reclaimed allows for significant public spaces that feature sports courts, bicycle trails and high level vegetation planting.

Station access is provided via escalators and lifts directly up to the platforms. The elevated design removes the need for long ramps and pedestrian bridges connecting across sunken rail lines, allowing for direct pedestrian access from all surrounding sides.







Figure 19 - LXRP Sky Rail Elevated Stations (various)

39

# 8.0 Movement & Place Framework

# 8.1 Introduction



Duplication of the Hurstbridge railway line and North-East Link projects are going to further enhance the transport network serving Greensborough Activity Centre. The railway duplication project includes construction of a new Greensborough Station. The concept design retains the Station's current isolated location, and fails to capitalise on the opportunities of the current site (particularly the potential to use the topography to better integrate the bus interchange into the Activity Centre).

Transport is an important element of the work — especially with the opportunity to leverage off the upgrade to Greensborough railway station as part of the Hurstbridge Rail Duplication project. To ensure the transport outcomes are optimised Council has requested a Movement and Place Framework Assessment be undertaken to help inform improvement options.



Ethos Urban and Movement & Place Consulting (M&PC) are currently preparing the Greensborough North East Gateway Integrated Strategic Plan for Banyule City Council (BCC). Council will use that Plan as a foundation to improve connectivity, land use planning and accessibility in the area and advocate for State, Commonwealth and private sector investment in the Activity Centre.

This report details M&PC's work on the first two modules of a Movement and Place analysis of the transport network around Greensborough. Those modules identify and classify the functions of the various movement modes around Greensborough, as well as their place functions. These are important before identifying any shortfalls in network performance and then addressing those shortfalls in the context of Council's vision for the area.

# 8.2 Overview

#### 8.2.1 The Movement and Place Framework

The Movement and Place Framework (M&PF) is a tool to translate the broad transport outcomes envisioned by overarching state-level strategies, legislation, and policies into actionable changes to improve movement and place performances for communities.

The M&PF provides high-level guidance on place and modal priorities. This in effect informs the technical specifications of how the transport network is designed.

At its core, the M&PF recognises that streets perform multiple functions. This includes the traditional consideration roads are used for the movement of goods and people but also considers transport links as key places and destinations.

Often these two functions have competing demands. Not all streets can be popular destinations, just as not all streets can prioritise movement. It is important to balance these functions to ensure an integrated transport and land use outcome.



The M&PF addresses this by aiming to balance the competing needs more equitably. This ensures a more holistic approach can be taken when planning out how best to allocate the limited public space for various uses. Applying the M&PF, the aim is to enhance transport outcomes, but also create vibrant and safe dwelling spots which enrich the lives of the people around it.

Through four modules, the framework organises the transport links by their movement and place roles. A set of priority uses, performance measures and potential interventions are then developed for each road and street. The scope for each module is detailed in Figure 20.

#### The Focus of Each Model

**Module 1:** The aspirational movement and place function is defined for each individual transport link. The movement classification is broken down further to the function each mode plays on each link. Often these functions can change several times along a road's length.

**Module 2:** The current performance (level of service) is analysed for the themes of movement, place, road safety and environment. This is benchmarked against the aspirational level of service for each theme. The 'gap' between aspirational and existing, also known as the strategic focus score (SFS), informs Module 3.

**Module 3:** This module turns strategic aspirations into action. The level of service 'gap' informs the development of different intervention options.

**Module 4:** Each option is assessed based on the improvement to the level of service.

#### Overview of the Movement and Place Framework

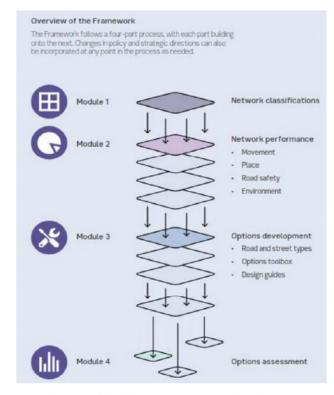


Figure 20 - Four Modules of the Movement and Place Framework.

Source: Department of Transport (2020)

42

Greensborough North-East Gateway Integrated Strategic Plan - Background Review

# 8.2.2 Methodology

This report covers the first of the four modules described above, with the latter modules to be reported separately.

The methodology for conducting the assessment is set out in the Movement and Place User Guide (Department of Transport, 2020) and comprises ten steps, the first six of which are:

- Step 1 Confirming network classifications and setting the network context;
- Step 2 Understanding local network performance;
- Step 3 Identify local network M&P objectives;
- Step 4 Identify target minimum performance levels;
- · Step 5 Apply weightings and adjust; and
- Step 6 Determine existing performance.

The remaining four steps (7 to 10), make up the last two modules for the assessment. These modules conduct the options assessment, in which potential interventions are analysed to address and performance shortfall that has been identified.



### 8.2.3 Movement and Place Classifications

Movement and Place network classifications can be sourced from the Department of Transport work on the Movement and Place Framework. An outline of the classification levels is provided in Table 2 below. These classifications make up the desirable/aspirational classifications for the road links.

Classification is conducted on a modal basis with separate reporting for General Traffic, Tram, Bus, Freight, Cycling and Walking modes. Also classified is the Place characterisation and public transport interchanges.

Table 2 - Movement and Place Classifications

Classification Level	Classification Definition
1	Mass movement of people and/or goods on routes with a State or National level movement function or primary access to a State level place.
	Associated with Place of State or National significance.
2	Significant movement of people and/or goods on routes connecting across multiple municipalities or primary access to Regional level places.
	Associated with Place of Regional Significance
3	Moderate movement of people and/or goods on routes connecting municipalities or primary access to Regional level places.
	Associated with Place of Municipal Significance
4	Movement of people and/or goods within a municipality.
	Associated with Place of Neighbourhood importance.
5	Local movement.
	Associated with Place of Local importance.

43

# 8.3 Segments and Classifications

A recommended set of segments and classifications was developed to better represent the Movement and Place Framework applied to Greensborough. These segments and classifications are recommended to be used in subsequent Movement and Place analysis of Greensborough and its surrounds. These modules will identify any shortfalls in the performance of specific segments of the network and propose potential interventions to address those shortfalls.



### 8.3.1 Original (DOT) Segments and Classifications

Segments and classifications to be used in a Movement and Place analysis can be sourced directly from the Movement and Place Framework produced by the Department of Transport. The 21 onroad vehicle-based segments representing the network around Greensborough are shown in Figure 21.

These only cover on-road vehicle-based segments, within the Greensborough Activity Centre. As such, they cannot accurately account for active transport modes which make use of non-road paths such as Greensborough Walk and Shared Use Paths such as along the Plenty River Trail.

Also, the original (DOT) segments only include arterial roads and major local roads. To best characterise travel around Greensborough, we need to include some of the local roads close by. These include Ester Street and Henry Street which carry the 513 and 517 bus routes, and Alexandra Street which forms part of the Strategic Cycling Corridor.



Figure 21 - Original Transport Segments

Greensborough North-East Gateway Integrated Strategic Plan - Background Review

### 8.3.2 Recommended Segments

An enhanced set of 55 segments (Figure 22) has been developed by M&PC, and is recommended to be used in their further analyses. These include the 21 original segments, plus off-road and non-vehicle-based transport links within the Greensborough activity centre and extending out into the surrounding neighbourhood.

There are several new connections shown on the map. These include:

- A proposed walkway between Greensborough Station at Para Road and Greensborough Walk near Council's Office. This would provide a direct line-of-sight 'gateway' connection from the station to the heart of the Greensborough Activity Centre.
- A proposed Shared Use Path to the east of Greensborough Station, extending from Poulter Avenue on the north side of the railway reservation. This would form part of the Strategic Cycling Corridor and would leverage off construction of the Hurstbridge line duplication project.

The classifications used on these segments was revised following feedback from Council and other stakeholders. For the new recommended segments, appropriate Movement and Place classifications were developed. These segment classifications are discussed in the following sub-sections.

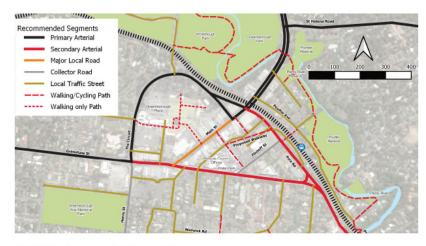


Figure 22 - Recommended Transport Segments

### 8.3.3 Place Classification

The original DOT and Recommended Place Classifications are presented in Figure 23 and Figure 24, respectively. The original DOT classifications apply a uniform classification of P3 to the entire Greensborough Activity Centre. P3 corresponds to a place of municipal significance, whereas much of Greensborough is significant at a regional level, beyond the municipal region of Banyule. Use of a uniform classification is not appropriate where clearly some links are more attractive as places than others – Main Street is more attractive than the loading docks of Greensborough Plaza Shopping Centre.

With the benefit of local knowledge, this uniform classification has been replaced by a graduated classification better representing the range of importance of the different segments within the study area:

- Main Street has been reclassified as P2 (was P3), corresponding to a place
  of regional significance, in recognition of the role it has as the traditional
  and current on-road core of Greensborough.
- Greensborough Walk is currently a prominent route and place of activity in Greensborough with active frontage at each end and high level pedestrian amenity. A P2 classification would reflect the current circumstances and give opportunity for the area to be further utilised.
- Additional segments have been included to represent the walking paths
  within Greensborough Plaza Shopping Centre. These have been given
  a high place classification of P2, recognising that the shopping centre
  provides much of the commercial activity and social amenity of the Activity
  Centre.
- Further out from the Activity Centre, the parklands around the Plenty River contribute to the public realm and environment around Greensborough. These have been given a place classification of P4, corresponding to a place of neighbourhood importance.
- Local roads to the south of Greensborough Activity Centre, such as
  Warwick Road and Alexandra Street, have been included in this analysis
  since they provide direct local access to the core of the Activity Centre by
  more-sustainable active transport modes, but have a place classification
  of P5, corresponding to a place of local importance.

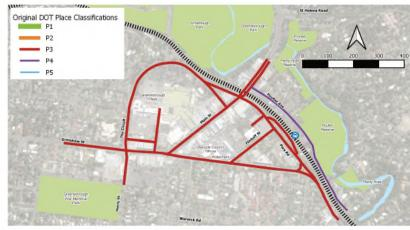


Figure 23 - Original Place Classifications



Figure 24 - Recommended Place Classifications

Greensborough North-East Gateway Integrated Strategic Plan - Background Review

### 8.3.4 General Traffic Classification

The original DOT and Recommended General Traffic Classifications are presented in Figure 25 and Figure 26, respectively. The existing general traffic classifications around the study area reflect the existing conditions of a 'ring-road', that directs general traffic away from Main Street. Several recommended changes to General Traffic Classifications have been included, following comments by Banyule City Council and others.

The most noticeable of these is the reclassification of Grimshaw Street between The Circuit and Para Road to GT4 (originally was GT3). This clarifies the strategic purpose of The Circuit as the local bypass route for traffic from Watsonia to the west heading either north to Diamond Creek or east to Montmorency.

This classification change would ensure that the options development is able to accurately prioritise alternative transport modes along Grimshaw Street, while continuing to maintain access for private vehicles.

The Greensborough Bypass provides a greater network-level bypass for General Traffic and Freight of the entire suburb of Greensborough. In providing that bypass function, it has freed up capacity to improve access to Greensborough Activity Centre by all transport modes and to improve public realm and amenity.



Figure 25 - Original General Traffic Classifications

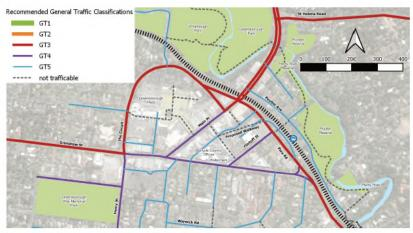


Figure 26 - Recommended General Traffic Classifications

47

### 8.3.5 Bus Classifications

Bus classifications are intended for roads along the bus network, and generally encourage the provision of service amenities such as infrastructure to reduce delays to bus services.

The bus classifications are based on the number of bus services operating on the particular road segment. Segments such as Main Street and Para Road carrying multiple routes with many services are given higher classifications than segments such as Henry Street with fewer services.

Related to this, interchange classifications are used to identify locations serving as interchanges between transport modes. These are used to inform the provision of public transport passenger amenities such as shelter and pedestrian crossings.

The original DOT and Recommended Bus Classifications are presented in Figure 27 and Figure 28, respectively. There are no changes to the bus classifications on the original (DOT) segments.

The additional segments carrying buses have had appropriate bus classifications identified. These include Henry Street and Ester Street (near Greensborough War Memorial Park), which carry a few services on routes 513 and 517.

Bus services around Greensborough generally have two purposes —providing access to the core of the Activity Centre (around Main Street) and connectivity to Greensborough Train Station (via Para Road or Flintoff Street). Designation of a primary bus interchange area and provision of greater walking connectivity from the station to Main Street would contribute to improving access and amenity to bus users.



Figure 27 - Original Bus Classifications



Figure 28 - Recommended Bus Classifications

Greensborough North-East Gateway Integrated Strategic Plan - Background Review

# 8.3.6 Freight Classifications

Freight Classifications serve two purposes – to represent routes carrying high volumes of freight vehicles, and for local delivery purposes such as to Greensborough Plaza.

The original DOT and Recommended Freight Classifications are presented in Figure 29 and Figure 30, respectively. These classifications have been improved to better represent local delivery freight movements, such as to Greensborough Plaza shopping centre.

Two segments have been added to those having a freight classification of F3 – the right-of ways between The Circuit and Church Street, and between Grimshaw Street and Para Road. These provide for local goods deliveries to shops in Greensborough Plaza and Main Street.



Figure 29 - Original Freight Classifications

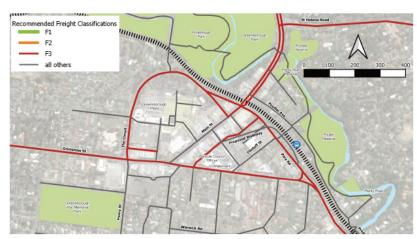


Figure 30 - Recommended Freight Classifications

49

# 8.3.7 Cycling Classifications

The original DOT and Recommended Cycling Classifications are presented in Figure 31 and Figure 32, respectively.

The original DOT cycling classifications comprise a C1 connection along Para Road and the north end of The Circuit, and C2 connections on Flintoff Street and the north end of Main Street. These match the limited number of on-road segments immediately around Greensborough Activity Centre, but do not entirely reflect the utility of the proposed cycling network as outlined in the Department of Transport network of Strategic Cycling Corridors (SCC).





Figure 31 - Original Cycling Classifications

Greensborough North-East Gateway Integrated Strategic Plan - Background Review

To provide better cyclist permeability and advocacy through the options development stages, additional cycling segments have been included, based upon content in the Draft Banyule Bicycle Strategy (Cardno, 2021), and feedback from Council and others:

- The C1 connection along Para Road has been replace with a parallel connection to the north of the railway corridor, using Poulter Street and a proposed Shared Use Path. The existing connection on Para Road carries large volumes of general traffic and is poorly suited to active transport modes. By leveraging off the construction opportunities provided by the Hurstbridge Rail Line Duplication project, a new Share Use Path would provide a safer, more amenable access to Greensborough from the north and east by active transport.
- The C2 connection from Diamond Creek through Greensborough to Watsonia has been more clearly identified to match the Strategic Cycling Corridor, using several local roads and the right-of-way between Eldale Avenue and Warwick Road.
- C3 connections have been allocated to segments within the core of the Greensborough Activity Centre (Main Street and Greensborough Walk), since they provide access from the Strategic Cycling Corridor to key activities. Access to Greensborough Station has been included as a C3 connection.

The Movement and Place Framework provide several specialised classifications for bicycle riding connections not on the SCC that would be used by certain bicycle users for particular purposes. These include:

- CD (Cycling Direct) connections along Grimshaw Street, The Circuit
  and Para Road. These provide direct cycling routes as an alternative
  to C1 and C2 routes. These routes are expected to be mainly used
  by cyclists who are comfortable riding in higher traffic stress
  environments.
- CR (Cycling Recreational) route along the Plenty River Trail. This
  provides a quieter cycling environment for recreation and tourism.
   These routes usually run beside rivers, creeks and rail lines

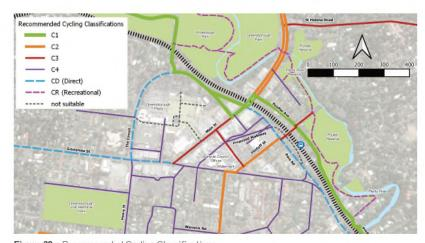


Figure 32 - Recommended Cycling Classifications

# 8.3.8 Walking Classifications

The original DOT and Recommended Walking Classifications are presented in Figure 33 and Figure 34, respectively.

The existing walking classifications focus on the main links throughout the study area. There is opportunity to improve walkability by way of improving minor links and pedestrian permeability, which is important in moving people between the main activity centre at the top of Main Street and the transport hub on Para Road.

The proposed classification changes include:

- A proposed new walkway connection (W2) between Greensborough Station at Para Road and the core of the Greensborough Activity Centre at Greensborough Walk. This link will provide a key connection from the centre of the precinct into the transport hub and has connections to Grimshaw Street, Main Street, and Flintoff Street.
- A proposed new Shared Use Path (W3) from Greensborough Station heading east towards Montmorency, located to the north of the railway reserve. This proposal would leverage off construction of the Hurstbridge Line Duplication project and provide enhanced gateway access to Greensborough from the north and east.
- The railway overpass (W2) between Para Road and Poulter Avenue, which is to form the concourse of Greensborough Station;
- Greensborough Walk (W1) between Main Street and Flintoff Street;
- Additional segments (W1) representing the walking paths within Greensborough Plaza;
- Reclassifying Grimshaw Street east of Flintoff Street as W3 (was W2). The preferred walking route would be along Para Road;
- Reclassifying Poulter Avenue as W3. Poulter Avenue provides a key connection through to the train station from the Main Street catchment and bus stops. It also provides connectivity to the eastern residential catchment and the proposed Shared Use Path along the north side of the railway reserve.



Figure 33 - Original Walking Classifications



Figure 34 - Recommended Walking Classifications

Greensborough North-East Gateway Integrated Strategic Plan - Background Review

## 8.3.9 Interchange Classifications

Public transport Interchange classifications identify locations serving as interchanges between transport modes. These are used to inform the provision of public transport passenger amenities such as bus shelters and pedestrian crossings near interchanges.

The original DOT and Recommended Interchange classifications are presented in Figure 35 and Figure 36, respectively.

Under the original DOT classifications, all segments within an Activity Centre such as Greensborough are classified as I3. This is despite many of those segments having no public transport services or stops.

The number of segments having an interchange classification has been reduced to only those segments within the Activity Centre that have bus stops or are beside the railway station.





Figure 35 - Original Interchange Classifications



Figure 36 - Recommended Interchange Classifications

53


# 8.4 Next Steps

This report covers the first module of several in the Movement and Place Framework analysis of Greensborough, reporting on the recommended segments and classifications to be used for the subsequent analysis.

Following confirmation of these recommended Movement and Place Framework aspirational classifications with Council, M&PC will work through the remaining modules of the Framework:

- Module 2 (Network Performance) will identify the current and aspiration Levels of Service of the various modes and uses of the segments, and find where shortfalls in those Levels of Service exist.
- Module 3 (Options Development) will develop options intended to address those shortfalls at a range of levels.
- Module 4 (Options Assessment) will assess those options as to how they would affect the performance of all modes on specific links and across the entire network.

The last two of these modules would be of most interest to Council in providing an evidence base to support development of the Greensborough North East Gateway Integrated Strategic Plan.



54

# 9.0 Economic Analysis

# 9.1 Property Strategy

This section of the report is a property strategy that considers four key Council owned sites and provides recommendations in regard to the future of these sites.

The property strategy includes the following:

- · Recent and proposed population growth.
- Recent and proposed commercial, retail, residential and other development within the town centre.
- Median house price growth in the surrounding area (to understand the economic fundamentals underpinning potential higher density residential development in the area).
- Context analysis outlining the underlying attributes of Greensborough as a location for investment.
- A high level comparison of Greensborough with other selected town centres as an investment destination.
- Consideration of potential public investment options and their potential to act as a catalyst for urban renewal.
- High level market appraisal of the potential opportunities in the Greensborough North-East Gateway precinct.
- High level consideration of the value of the Council-owned properties based on conceivable development options.



Figure 37 - Six Council owned car parks in Greensborough Activity Centre

Legend
Council land subject to Property Strategy
1a Henry St car park
1b Howard St car park
1c Stubley Crt car park
2 7 Flintoff St car park
3 15-17 Flintoff St car park
4 Main St triangle car park

Background Review - Greensborough North-East Gateway Integrated Strategic Plan


# 9.2 Regional and Economic Context

Greensborough is situated approximately 17.5 kilometres (direct) northeast of the Melbourne CBD. It is considered the largest 'suburb' in the City of Banyule; and the furthest from the Melbourne CBD within Council's jurisdiction. Other key suburbs within Banyule include Ivanhoe, Heidelberg, Rosanna, Lower Plenty and Watsonia. Of these, Ivanhoe and Heidelberg are considered particularly relevant given the redevelopment that has occurred in each suburb's primary activity centre.

At the heart of the suburb of Greensborough is the Greensborough Major Activity Centre (GMAC) which forms the commercial and retail heart of Greensborough, covering an area of approximately 38 hectares.

A number of key characteristics define the GMAC. These include:

- A ring road (The Circuit and Para Road) that wraps around the west, north and east of the GMAC.
- **Greensborough railway line and Train Station,** the former of which follows the alignment of The Circuit and Para Road.
- Topography that graduates down towards the perimeter road and rail line to the west, north and east.
- Greensborough Plaza Shopping Mall, an enclosed shopping mall of approximately 71,000m2 of retail floorspace and comprising some 185 retail and commercial premises. Anchor tenants include Coles, Kmart, Target, Aldi and a Hoyts Cinema complex. Greensborough Plaza includes approximately 2,700 car parking spaces.
- A primary retail street (Main Street) that includes access to Greensborough Plaza along with a range of retail outlets.
- · Significant areas of Council-owned at-grade car parking.



- · Other key uses in the GMAC include:
  - A Woolworths supermarket (recently refurbished)
  - Multi-level Banyule City Council offices
  - An aquatic centre (Watermarc) that forms part of the broader Council office precinct.

The GMAC is a product of its era; the 1960's to the 1980's, when the majority of the centre's built form was constructed and the 'ring road' was created to improve traffic flows. The majority of the GMAC's built form can be described as functional. The centre lacks the built form and heritage character that defines many major activity centres closer to Melbourne's CBD and creates a sense of amenity. This is particularly apparent in the eastern part of the centre between the train station and the eastern end of Main Street.

The suburb of Greensborough (which is used for statistical purposes) is identified in Figure 36 and the GMAC area is highlighted within the suburb. More broadly, key regional attractors such as Latrobe University and RMIT Bundoora are identified.

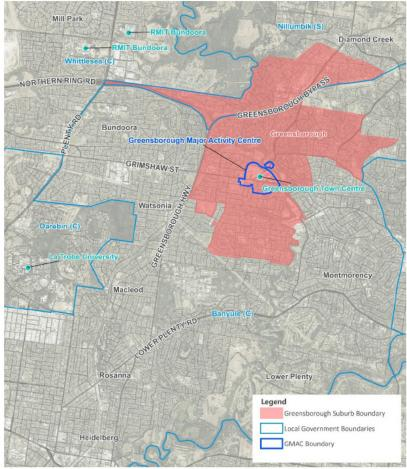


Figure 38 - Greensborough Local Context

Background Review - Greensborough North-East Gateway Integrated Strategic Plan



# 9.2.1 Population

Over the period 2011 to 2021, Greensborough's residential population increased by +1,010 persons or 0.5% per year to 22,380 residents; a rate of growth that was broadly consistent with that of the municipality (0.7% per year).

Between 2021 and 2036, Greensborough is projected to accommodate an additional +2,070 residents, a rate of 0.6% per year, increasing the resident population to 24,450 residents; again broadly in-line with Ivanhoe (0.6%), Heidelberg (0.7%), and the City of Banyule (0.8%) but

below the projected growth for Greater Melbourne (1.8%). Banyule and Greensborough's projected population growth reflects the established nature of the region where future growth is almost entirely reliant on urban consolidation (or intensification).

Greensborough is expected to require an additional +940 dwellings to support projected population growth, a rate of 0.7% per year over the period to 2036. In comparison, the City of Banyule is projected to require an additional +7,810 dwellings to 2036, a rate of 0.9% per year.

**Table 3** – Recent and Projected Population and Dwelling Growth - City of Banyule and Greensborough, 2011 to 2036

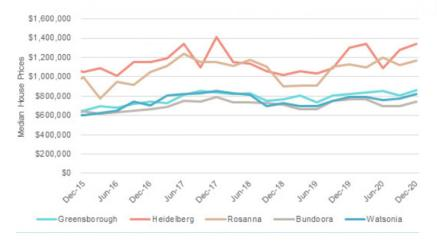
	2011	2021	2026	2031	2036	(No.)	(%)
Population							
Greensborough	21,369	22,380	22,970	23,660	24,450	2,070	0.6%
Heidelberg	11,570	7,080	7,260	7,510	7,820	740	0.7%
Ivanhoe	6,670	13,850	14,180	14,640	15,190	1,340	0.6%
City of Banyule	122,980	132,480	137,920	143,470	149,500	17,020	0.8%
Greater Melbourne	4,169,370	5,309,390	5,846,930	6,371,230	6,888,360	1,578,970	1.8%
Implied Dwelling F	Requirement	t					
Greensborough	-	8,490	8,820	9,100	9,430	940	0.7%
		53,380	56,040	58,350	61,190	7,810	0.9%



### 9.2.2 House Prices

The median house price in Greensborough (\$865,000) is higher than nearby suburbs such as Watsonia (\$820,000) and Bundoora (\$746,250) but well below suburbs further south such as Heidelberg (\$1,340,000) and Rosanna (\$1,171,000).

Price growth over the six years to December 2020 averaged 7.6% per year, higher than the three-year average to December 2020 of 5.8%. In comparison the six-year average for other relevant suburbs was Heidelberg (9.9%), Watsonia (8.2%), Rosanna (7.5%) and Bundoora (5.5%).





Background Review - Greensborough North-East Gateway Integrated Strategic Plan

# 9.3 Development Context

### 9.3.1 How Activity Centres Develop

Over the past twenty years, Melbourne's middle ring activity centres experienced significant commercial and, increasingly, residential development. The latter — characterised by higher density forms of residential development — has occurred at different rates and intensity. Typically, activity centres nearer to the Melbourne CBD, or those regarded as having a high sense of amenity, have proved most attractive in terms of higher density forms of residential development.

Centres such as South Yarra, Port Melbourne and Prahran experienced significant high-density residential development from the 1990's and have continued to intensity since. From the 2000's, additional suburbs including Caulfield, Elsternwick, Footscray, Moonee Ponds, Brunswick, Doncaster and Box Hill followed as such development moved beyond the inner city fringe and into key activity centres.

In establishing whether a specific area is likely to prove viable for the development of higher density residential dwellings, a correlation has been observed (including in research undertaken by Ethos Urban) in the link between median house prices and the selling price of a new apartment. In summary, and as a rule of thumb, the selling price of a new apartment (2 bedroom and in the order of, say, 80-85m2) should be no more than 75% of the median house price of the surrounding area (and preferably closer to 65%) for there to be any prospect of an ongoing and viable residential apartment market.

The underlying reason relates to the choice before the homebuyer who must decide between a new two-bedroom apartment in a multi-level development (and for which a body corporate fee will apply) or a detached dwelling on a parcel of land. Unless a material difference exists between the two, it is probable the homebuyer (and their financier) will lean towards the detached dwelling with land.

With a median house price of \$865,000, a \$600,000 apartment represents 70% of the median house price in Greensborough. At present, Greensborough is competing directly with other activity centres such as Heidelberg and Ivanhoe as an apartment market.

In this regard, it is relevant to consider the way in which higher-density forms of residential development have occurred in Banyule.

It is evident that Ivanhoe and Heidelberg have reached the point at which a sustainable high density residential market exists. Notwithstanding that median house prices in both centres are both well above \$1 million, it is also useful to understand the differences between the two centres.

The suburb of Ivanhoe is a highly regarded residential market with a range of sought-after heritage housing, well-regarded schools and an activity centre that reflects the affluent nature of the surrounding area. Located 8.6 kilometres from Melbourne's CBD and anchored by Ivanhoe train station, higher density forms of residential development are considered commercially viable in the Ivanhoe activity centre with development constrained only by the availability of development sites and the planning controls that apply to the centre.

The market in Heidelberg market is a little more complex than that of Ivanhoe. Located 10.8 kilometres from Melbourne's CBD, Heidelberg meets the 'rule of thumb' measure that characterises suburbs that should have a higher density residential market, but does so less emphatically than Ivanhoe.



In contrast however, Heidelberg is a more substantive commercial and retail centre with a train station and a major attractor in the form of the Austin Hospital which is located adjacent to the main retail and commercial area. Over the past ten years, Heidelberg has become a significant higher-density residential market with a number of multi-level apartment buildings of 6 and more levels, typically with a commercial or retail use at street level and apartments above.

In many respects, Heidelberg has emerged as the typical activity centre envisaged in the Plan Melbourne strategy (2017). As in any activity centre, the extent of development is governed by the availability of development sites and the planning controls that apply to the centre.

Heidelberg can however, be regarded as an appropriate reference point in terms of assessing and understanding the current and future capacity for higher-density development in Greensborough.

It is also useful to consider the evolving nature of activity centre development in other areas of Melbourne's north. The Plenty Road corridor is relevant in this context in terms of the emergence of a number of medium rise (6-10 levels) development emerging along the corridor in areas such as Bundoora. Although such development is relevant in a regional context, it is noted that much of the development occurring along Plenty Road is driven by its proximity to Latrobe University and RMIT Bundoora campus. It is noticeable that apartments in this corridor are frequently pitched at the student accommodation market (at a level well below that of Heidelberg and Ivanhoe). The presence of a tram route along Plenty Road is also noted.

Finally, it is noted that higher density forms of commercial development – in the form of commercial or corporate office space – are under-represented in the northern suburbs of Melbourne. The primary exception is the University Hill development where several commercial office buildings have been undertaken by the developer (MAB Corporation). Although planning policy encourages such development in activity centre, the University Hill development enjoys three key advantages over established activity centres:

- The developer has a large unfragmented site to work with and has successfully integrated a wide mix of uses in a high amenity setting;
- The site is strategically located at the junction of the Northern Ring Road and Plenty Road; and
- The Plenty Road tram route provides north-south fixed rail public transport.

### 9.3.2 Development Drivers in Greensborough

It is against the above context that the potential for higher-density development in Greensborough must be assessed. In this regard, the following key factors and characteristics that present a favourable outlook for higher-density forms of development include:



- Attractive geographic setting: The well-vegetated rolling hills surrounding the GMAC provides a physical setting with the potential for attractive views from medium and higher-rise buildings.
- Council has lead form the front: Council has introduced strategic
  planning policies that encourage higher density development in the
  GMAC. Just as importantly, Council has undertaken a high-quality,
  multi-level development accommodating Council's corporate offices
  in the GMAC, showcasing a potential development scale and image
  for future development. Adjoining Council's corporate offices, Council
  has invested in the Watermarc aquatic and leisure centre, providing a
  significant attractor within the GMAC.



- New station precinct: The Victorian Government is undertaken a major upgrade of the Hurstbridge line which will include additional duplication between Greensborough and Eltham, and the construction of a new station at Greensborough. Although the extent to which the new station precinct will improve connectivity to the GMAC is unclear, a new station will almost certainly provide amenity improvements and an improved perception in the area around the station.
- Improved retail offering: Although the Greensborough Plaza is well-presented, there is little evidence of reinvestment in other parts of the GMAC. It is noticeable however, that new retail offerings and accompanying shop refurbishments at the western end of Grimshaw Street (proximate to the Henry Street car park) provide signs of improving retail presentation and an emerging food precinct.

Item: 5.1

The following factors and characteristics are likely to prove unfavourable in successfully undertaking higher-density forms of development in the GMAC:

- The fact few higher density developments have been undertaken to date provides a strong indication that the market does not yet recognise Greensborough as a viable proposition for such development.
- Median house price of surrounding area: As outlined, at approximately \$865,000 the median house price of the surrounding area is unlikely to be at the level required to remove the tension that exists for home-buyers in making a choice between a 2-bedroom apartment and a detached house.
- Lack of character and amenity: As noted, the GMAC presently lacks the sense of character particularly in regard to built form, that can act as a catalyst for redevelopment.
- Lack of a major attractor: The GMAC lacks a major attractor (for example, a major university or health campus) to act as a catalyst for residential development for student accommodation and health-related workers.
- Sites that are difficult to develop: Like many activity centres, the GMAC is characterised by fragmented ownership. This, along with hilly topography, can make the development proposition more difficult, particularly in an area that is already concerned marginal in terms of development viability. The development proposition for Council-owned sites is explored further in section 9.4.

The construction of the North East Link project will provide freeway connectivity between the Northern Ring Road at Greensborough and the Eastern Freeway at Bulleen. Given the Greensborough Highway (one kilometre west of the GMAC) already performs the role of a bypass, it is considered unlikely that the North East Link will have a significant impact on the current or future function of the GMAC.



63

# 9.4 Site Descriptions and Development Parameters

# 9.4.1 Site 1a: Henry Street Car Park

Parameter	Description			
Address	212 Henry Street			
Area	10,500m²			
Current Use	Public car park comprising 360 at-grade car parks			
Site Topography	Slight undulation			
Surrounding Uses	To the north, shops and commercial buildings on Grimshaw Street			
	To the east, residential properties			
	To the west, Woolworth supermarket and car park			
	To the south, residential properties			
	Activity Centre Zone 1 (ACZ1)			
Zone	Activity Centre Zone 1 (ACZ1)			
Zone	Activity Centre Zone 1 (ACZ1)  Precinct 2 (Henry Street East)			
Zone Preferred Height				
	Precinct 2 (Henry Street East)			
	Precinct 2 (Henry Street East)  A: 20 metres			
	Precinct 2 (Henry Street East)  A: 20 metres B: 17 metres			
	Precinct 2 (Henry Street East)  A: 20 metres B: 17 metres C: 11 metres			
Preferred Height	Precinct 2 (Henry Street East)  A: 20 metres B: 17 metres C: 11 metres D: 11 metres			
Preferred Height	Precinct 2 (Henry Street East)  A: 20 metres B: 17 metres C: 11 metres D: 11 metres A: 0 metre setback to Henry Street and mid-block link.			

# 9.4.2 Site 1b: Howard Street Car Park

Parameter	Description				
Address	30 Howard Street				
Area	760m²				
Current Use	Public car park comprising 22 at-grade car parks				
Site Topography	Sloping				
Surrounding Uses	To the north, shops and commercial buildings on Main Street				
	To the east, Stubley Court car park				
	To the west, shops and commercial buildings on Grimshaw Street				
	To the south, residential properties				
Zone	Activity Centre Zone 1 (ACZ1)				
	Precinct 5a (Southern Residential)				
Preferred Height	5A: 20 metres				
Setback Requirements	13 metre street wall height				
	Minimum setback of 3 metres to Grimshaw Street.				

# 9.4.3 Site 1c: Stubley Court Car Park

Parameter	Description				
Address	2-4 Stubley Court				
Area	1,420m²				
Current Use	Public car park comprising 72 at-grade car parks				
Site Topography	Slight undulation				
Surrounding Uses	To the north, shops and commercial buildings on Main Street				
	To the east, residential properties				
	<ul> <li>To the west, shops and commercial buildings on Grimshaw Street</li> </ul>				
	To the south, residential properties				
Zone	Activity Centre Zone 1 (ACZ1)				
	Precinct 5a (Southern Residential)				
Preferred Height	5A: 20 metres				
Setback Requirements	13 metre street wall height				
	Minimum setback of 3 metres to Grimshaw Street.				

# 9.4.4 Site 2: 7 Flintoff Street Car Park

Parameter	Description
Address	7 Flintoff Street
Area	2,500m²
Current Use	Public car park comprising 33 at-grade car parks, an access point off Flintoff Street to provide access to 7 Flintoff Street car parks and multi deck car park located directly north. Three access points to multi deck car park are provided at northern end of 7 Flintoff Street car park.
Site Topography	The existing at-grade car park contains a fall from south to north.
Surrounding Uses	To the north, a Council owned multi deck car park To the east, a 3 level office building accommodating Greensborough Day Surgery and Dorevitch Pathology To the south, a mix of commercial office space and residential dwellings To the west, Banyule City Council offices and WaterMarc
Zone	Activity Centre Zone 1 (ACZ1)  Precinct 3c (East Main Street Precinct)
Preferred Height	<ul> <li>73 metres AHD within 6 metres of the Para Road frontage.</li> <li>10 metres above the floor level of the Town Square</li> <li>89 metres AHD overall.</li> </ul>
Setback Requirements	0 metres from all road frontages

# 9.4.5 Site 3: 15-17 Flintoff Street Car Park

Parameter	Description			
Address	15-17 Flintoff Street			
Area	2,300m²			
Current Use	Gravel (un-made) public car park comprising approximately 65 car parks (estimate).			
Site Topography	The existing at-grade car park contains a fall from south to north and from south-west to north-east.			
Surrounding Uses	<ul> <li>To the north, Commercial undercroft car parking and retail/commercial buildings.</li> <li>To the east, Greensborough train station.</li> <li>To the south, a mix of residential and commercial properties.</li> <li>To the west, a 3 level office building accommodating Greensborough Day Surgery and Dorevitch Pathology.</li> </ul>			
Zone	Activity Centre Zone 1 (ACZ1)  Precinct 3c (East Main Street Precinct)			
Preferred Height	<ul> <li>73 metres AHD within 6 metres of the Para Road frontage.</li> <li>10 metres above the floor level of the Town Square</li> <li>89 metres AHD overall.</li> </ul>			
Setback Requirements	0 metres from all road frontages			

# 9.4.6 Site 4: Main Street Triangle Car Park

Parameter	Description			
Address	6 Hailes Street			
Area	390m²			
Current Use	Public car park comprising 21 at-grade car parking spaces			
Site Topography	Flat			
Surrounding Uses	<ul> <li>To the north, Hurstbridge rail line.</li> <li>To the east, Hurstbridge rail line.</li> <li>To the south, retail and commercial properties.</li> <li>To the west, retail and commercial properties, and additional at grade car parking.</li> </ul>			
Zone	Activity Centre Zone 1 (ACZ1)  • Precinct 1A (Core Retail)			
Preferred Height	11.5 metres within 8 metres of the Main Street frontage boundary, and 18.5 metres elsewhere (excluding Key Development Sites shown on the Precinct Zone Map).			
Setback Requirements	0 metre front and side setbacks			

# 9.5 Market Considerations and Recommendations

### 9.5.1 Land values

In activity centres such as Greensborough, land and property values will be informed by a combination of:

- The income that be derived from the site/property in the short to medium term; and
- The potential for capital gain as the site's value increases over time. The extent to which this occurs, and how quickly it occurs, will be shaped by expectations concerning the future redevelopment potential of land. This relies on assumptions concerning the intensity of any future development and when such development may occur.

In Greensborough, property appears to be relatively tightly held which is not uncommon in many activity centres around Melbourne. It is considered probable that many owners are 'playing the long game' in terms of their willingness to hold property for a significant period of time until the property cycles provides value uplift based on higher density development outcomes.

Several sales (all recorded in 2018) provide a guide as to the land values in the GMAC:

- 106-126 Main Street: Retail and commercial buildings on a substantial 5,797m² site, currently occupied by Savers and several smaller tenancies. The property sold in December 2018 for \$10.9 million with a remaining lease of weighted average lease expiry (WALE) of 2.2 years (at \$505,939 per annum), and an indicative development scheme based on a 27-level apartment building. The price paid reflects land and building rate of \$1,880/m². If the income stream is capitalised at 8% (to reflect the risk of vacancy at the end of leases), the value attributed to lease income would be approximately \$6.3 million resulting in an indicative land value of \$4.5 million (including the implied value of buildings). This result is an attributable vacant land value of approximately \$800/m².
- 279 Para Road: Dwelling in the form of a detached brick house on 610m² of land, and previously used as a commercial business. The property, which is located on the corner of Para Road and Flintoff Street (opposite the 15-17 Flintoff Street car park) sold in October 2018 for \$1.45 million which represents a value of \$2,377/m² for the house and land. Sales literature at the time also focussed on the redevelopment potential of the site. It can be expected that the house could generate short term income for the purchaser and should add some value to the underlying land value.

Attachment 1: Background Review

34 Main Street: Single level retail premises on the south side of Main Street with a land area of 207m². The property was sold with vacant possession (but is now tenanted) and appears to represent a typical retail investment in a strip shopping centre. The property was sold in May 2018 for \$965,000 which represents a value of \$4,660/m² for the building and land. In this instance however, the sales price is likely to reflect a combination of the land and the existing building through which a typical retail yield (based on rental income) is likely to be realised. Although the sales literature at the time focussed on the redevelopment potential of the site (up to 7 levels) the narrow frontage of the site is unlikely to prove to be a redevelopment

Broader insight can be gained by reviewing recent sales data of in comparable areas of Melbourne.

 Table 4 provides an overview of recent sales of land parcels in middle suburban areas with a comparable land area to the two Flintoff Street car park sites, and a reasonable expectation that in the future, apartment developments will be viable on the site. Notably, the land values are in the order of \$1,060/m² to \$1,400/m².

Table 4 - Recent sales and land parcels in middle suburb areas

proposition in the short to medium term.

Address	Sale Price	Sale Date (contract)	Zone	Permit Status	Residential Development Typology	Land Area (2)	Late Rate (\$/m2)
56-58 Oakover Road, Preston	\$2,650,000	Sep-19	MUZ	No permit	Apartments	1,881m²	\$1,409
1188 Plenty Road, Preston	\$4,322,000	Nov-19	C1Z	No permit	Apartments	2,535m²	\$1,705
2-6 Ramleh Road, Reservoir	\$2,750,000	Oct-18	GRZ2	No permit	Townhouses	2,576m²	\$1,068
356-362 Murray Road, Preston	\$3,150,000	Mar-18	PDZ2	No permit	Apartments	2,873m²	\$1,096

Item: 5.1

Item: 5.1

To provide comparable sales evidence to assess the Henry Street car park site it is necessary to examine sales data where the land area and potential outcome is similar. In this regard, sites where a medium density or townhouse development outcome is anticipated, represents a more appropriate comparison. This data is provided in Table 5.

It is evident that the sales rate per square metre of land varies between from  $431/m^2$  to  $964/m^2$ .

In both Tables 4 and 5, the value of land will be influenced by a range of factors including location; perceived amenity of the surrounding location; the planning zone; whether a permit exists for development; the extent to which planning policy supports a redevelopment of the site; the anticipate yield available from the site; and expectations around when a redevelopment of the site may be viable. The ability to generate short term income from the site will also be a factor.

In ascribing indicative values to the four car park sites, regard is had for the different circumstances and potential different development outcomes on each.

Table 5 - Recent sales and land parcels in middle suburb areas

Address	Sale Price	Sale Date (contract)	Zone	Permit status	Residential Development Typology	Land Area (2)	Late Rate (\$/m2)
37-43 Moore Road, Vermont	\$4,010,000	Jun-20	GRZ	No permit	Townhouse/Medium Density	9,302m²	\$431
1005 Plenty Road, South Morang	\$6,220,000	Feb-18	GRZ	Permit approved	Townhouse/Medium Density	14,000 m²	\$444
96a-98 Plymouth Road, Ringwood	\$6,050,000	Dec-17	GRZ	No permit	Townhouse/Medium Density	9,964m²	\$607
191-193 Bayswater Road, Bayswater North	\$7,500,000	Jan-19	NRZ	No permit	Townhouse/Medium Density	12,200 m²	\$615
325-329 Canterbury Road, Bayswater North	\$8,250,000	Dec-17	GRZ	No permit	Townhouse/Medium Density	12,417m²	\$664
7b Copernicus Way, Keilor Downs	\$12,881,000	Mar-17	C1Z	Permit approved	Townhouse/Medium Density	18,990 m²	\$678
8-10 Emma Road, Croydon	\$8,950,000	Mar-17	GRZ	No permit	Townhouse/Medium Density	12,541m²	\$714
22 Wood Street, Preston	\$13,600,000	Jun-17	RGZ1	No permit	Retirement - Independent Living Units	18,270m²	\$744
56 Kingloch Parade, Wantirna	\$9,709,000	Jun-19	GRZ1	Scheme	Townhouse/Medium Density	12,540m²	\$774
1227-1233 Stud Road, Rowville	\$7,000,000	Sep-17	RGZ	No permit	Townhouse/Medium Density	7,791m²	\$898
321 Wantirna Road, Wantirna	\$9,800,000	Feb-16	RGZ	Permit approved	Townhouse/Medium Density	10,169m²	\$964

Background Review - Greensborough North-East Gateway Integrated Strategic Plan

### 9.5.2 Development Options

Potential development options of the Council owned car park sites are limited to three primary outcomes: retail, commercial (office) and residential.

### Retail

The GMAC is a well-established retail activity centre anchored by Greensborough Plaza, and with most major retailers already represented in the centre. The prospect of major retail expansion on any of the car park sites is therefore considered limited.

The two Flintoff Street sites in particular are remote from the primary retail area and topography introduces additional challenges in developing either site for retail purposes.

At almost 1.2 hectares, the Henry Street car park represents a site of significant scale that could prove to be attractive to a bulky goods/ restricted retail-style large format retailer. It is understood, for example, that the site was identified for a Masters store prior to the collapse of that venture. Alternatives include Officeworks, where the nearest store is in Bundoora, and Bunnings, where the nearest stores are in Eltham, Northland and Thomastown.

It is questionable however, as to whether such a use represents a highest and best use for the site, and whether the site would attract such retailers given their established network and the absence of main road frontage.

The Triangular Car Park is unlikely to represent a prime retail site given its configuration and location (behind a row of established retail premises).



### Commercial (Office)

Melbourne's North and West Region represents the smallest suburban office market in Greater Melbourne (the other regions being City Fringe, Inner East, Outer East and South East).

In particular, middle and outer suburban locations in the North and West Region do not easily attract major corporate tenants. Instead, the office market primarily caters for localised office needs such as law firms, accounting firms, real estate agents, other professional services providers, along with the local or regional offices of government departments and agencies. Medical and allied health services represent another, and growing, area for commercial office space.

In the broader regional context, the University Hill development has provided an example of a masterplanned development that has captured some (albeit limited) corporate office tenants and a significant element of the local and regional office market. Medical and allied health services are provided at University Hill, and are also prominent in Heidelberg.

Having regard for these factors, it is considered unlikely that the Council owned car park sites are likely to attract interest as office-focussed development sites.

The exception could potentially be the 7 Flintoff Street site which faces a number of constraints in terms of its future development.

70

Greensborough North-East Gateway Integrated Strategic Plan - Background Review

### Residential

Residential development of the Council owned car park sites in the form of apartment-based development represents a higher order development outcome of the sites in that it is:

- · Consistent with the aspirations of the Banyule Planning Scheme.
- Represents a form of development that maximises the yield available from a fixed grea of land.
- Provides a range of economic and social benefits to the Greensborough MAC, including increasing the immediate residential catchment, increasing the number of persons within walking distance of retail businesses, providing a boost to the food and beverage sector, and (with more persons 'on the street') improving safety and surveillance in the centre.

Although a number of sites within and near to the GMAC have sought and been granted permits to proceed with higher density residential developments, few have proceeded to date due primarily to the inability of proponents to pre-sell a sufficient number of dwellings to secure support from a financial institution to provide finance for construction. This indicates that the market dynamics are not yet at a point in Greensborough where a deep and sustainable higher density residential market is commercially viable (as already noted).

The COVID-19 pandemic is likely to further delay such development occurring in Greensborough. At a metropolitan level, the year-to-year change in the median house price was +8.8%, while the year-to-year change in the median unit price was +0.6%, indicating a strong market sentiment for detached housing (CBRE Australian Residential Marketview, December Qtr 2020). Encouragingly, the December quarter provided a strong increase in the median house price (+9.5%) and a more modest increase in the median unit price (+2.5%).

The same data records a year-to-year decline in unit approvals (-3.0%), while house approvals increased by +14.1%.

Informing these trends, are a series of demographic shocks as a result of closed borders and restricted movement during the pandemic. Victoria's net interstate migration has turned negative for the first time since 2008, while Melbourne has also lost population to regional Victoria. Couple with the pause in overseas migration (a critical component of Melbourne's overall population growth), the impacts are likely to delay the recovery in the higher density development market and rental markets.

Already, challenges in the higher density residential market has seen sales commissions on new apartment sales increase significantly to try to induce agency involvement. In immature markets like Greensborough, it is understood that sales commissions are in the order of 6-7%, with a further 1-2% required for marketing and advertising costs. This is significantly higher than the standard 4-5% required for sales and marketing and further reduces the viability of higher density residential development in marginal markets such as Greensborough.

Item: 5.1

It is important to note however that the market is expected to rebound at some point, particularly when overseas migration is restored. In this regard, it is important to remember that although aspects of the higher density market (particularly the investor market) have stalled at this point of time, the general trend in which a growing number of suburban markets have become viable with the passage of time, is expected to continue in the future. It is generally just a question of 'when'.

A final factor worth considering is that different forms of higher density residential development may become viable at different times. For example, in some activity centres three-level townhouses or apartments built to a price and designed to cater for the lower end of the market, may become commercially viable relatively early in an activity centre's evolution. If the same parcel of land however had been developed, say, five years later, a far more significant built form outcome and of far higher quality may have been viable.

In this regard, it is important for Council not to lose sight of its overall objectives and vision for the GMAC. This results in something of a quarry for Council as achieving a result that is consistent with its longer term vision for the GMAC, may result in little to no active in the short to medium term.

In this regard, a consideration of site specific options must address
and consider options that deal with longer term objectives as well as
the opportunity cost to the community of sterilising parcels of land for
a period of time. Within this context, it is also necessary to consider
options that may provide a socially desirable outcome. Finally, it is
appropriate to consider interim solution for some sites, acknowledging
that outcomes perfectly aligned with the longer term vision for the
GMAC may not be achievable for many year.

### **Public Realm Improvements**

Improvements to the streetscape and areas outside the car park property areas, have potential to improve the development potential of Greensborough Activity Centre. This is particularly the case if tree plantings, for example, are well established and create green canopy over streets. Similarly, streetscaping in the form of themed paving and/or public art will generally have a positive influence on the development potential of nearby land.

In terms or the Main Street Triangle Car Park and the two car parks on Flintoff Street it is considered unlikely that site-based public investment will assist in advancing the development prospects of the site.

In the case of the Henry Street car parks, where the scale and location offers a different context, the following possibilities are provided for consideration:

- Streetscaping and planting along Henry Street to improve amenity at the eastern end of the car park.
- Early determination as access arrangements through the northern part of the car park (including to provide access to premises fronting Grimshaw Street). Should a permanent alignment of what would become an east-west public street be determined, streetscaping could occur which would provide a significant enhancement to what would become a redevelopment site to the south.
- A medium term outcome, though not the ultimate, or long-term, outcome, could be a retail option on a part of the site. Such an outcome would condition users to the idea that the car park has an active future.
- A short term outcome, could be the occasional use of part of the site
  for the purposes of a market or food trailer park. Again, this would
  condition users to the idea that the Henry Street car park will have an
  alternative and active use in the future.

# 9.6 Site Specific Considerations and Recommendations

### 9.6.1 7 Flintoff Street Car Park

### Discussion

The 7 Flintoff Street site represents a difficult development proposition due to constraints around the requirement for ongoing provision of vehicular access to the adjoining site.

The site's location, adjacent to Council's offices and Greensborough Walk, is a strategically important one. The ongoing provision for vehicular access across the site however, means that interim and long term development of the site will be challenging.

A number of potential options exist that may provide pathways for redevelopment and improved amenity outcomes that align with Council's broader objectives for the GMAC.

It should be noted however, that most options are likely to result in significant costs to Council each option involves a potentially complex process to achieve an outcome.



A significant issue in any future development of the 7 Flintoff Street site is that it must continue to provide vehicular access through the site to the Flintoff Street multi-deck car park (located directly north of the site).

This arrangement is likely to prove a significant hurdle in attracting buyers and developers, with a range of logistical, operational and, potentially, legal matters to overcome before a viable development scheme can be pursued.

Although planning controls encourage a significant redevelopment of the site, the present and significant encumbrances that apply to the site mean it is unlikely to attract market interest, unless the value of the site was minimal or even of negative value.

Without a detailed understanding of the legal and cost implications involved in ensuring ongoing vehicular access through the site, it is considered too difficult to attribute a nominal site value.

Table 6 - Pros and cons of 7 Flintoff Street Car Park

7 Flintoff Street	Pros	Cons
Council acquires the 9-13 Flintoff Street site to create a combined site with 7 Flintoff Street and 15-17 Flintoff Street) of approximately 0.75ha)	A redevelopment of a larger site (involving 2 or 3 of the sites) allows costs associated with existing constraints at 7 Flintoff Street to be dispersed across a larger development footprint.  Council owns major redevelopment site and controls direction and scale of future development.  Council can ensure future development aligns with broader objectives for GMAC.  Constraints relating to 7 Flintoff Street site proportionally less significant as part of a larger redevelopment site.	Likely to represent a lengthy and, potentially, costly, administrative process to achieve an acceptable outcome to Council. Significant financial outlay required for Council to acquire 9-13 Flintoff Street site. Unlikely to result in a short-term or interim development outcome. Likely reluctance of Council to re-acquire the site.
Council approaches Australian Unity to discuss the potential for a land swap involving the Australian Unity site (9-13 Flintoff Street) and Council's site at 15-17 Flintoff Street. This is considered in the table that considers the pros and cons of 15-17 Flintoff Street options.	Activation of the site for an employment-based outcome.     Development occurs in the short term.	Development may not occur in the short term.  Development may not activate the site in a way envisaged in long term planning objectives for the GMAC.  Development outcome may not represent best use of a site located close to a train station.  Sale price falls well short of what may have been achievable in the future.  Development may impact on potential for future bus change.
Council develops the site for purposes of multi- deck car parking including, potentially, conversion of the top deck of new structure and existing structure to the north, to a public realm use (e.g. A park or community use)	Provides Council with an option for additional parking to offset parking lost from potential sale of other sites. Could potentially be delivered in the short to medium term. Potentially provides for an open space or other community use on the deck adjoining Greensborough Walk.	Represents a significant financial outlay for Council.  Does not deliver an active frontage to Flintoff Street.  Development outcome does not align with planning objectives for the GMAC.
If Council determines it requires additional office floorspace requirements, it could provide a commitment to a willing developer to be the anchor tenant in a commercial office development on the site	Results in an outcome consistent with the planning objectives for the GMAC. Potentially short to medium term development outcome. Provides an active outcome for a difficult site and energises the precinct. With likely direct access on to Greensborough Walk, provides additional foot traffic to utilise investment in the Walk itself and provides for easy access for foot traffic to Main Street.	Likely to represent a lengthy and, potentially, costly, administrative process to achieve an acceptable outcome to Council.  Even with a pre-commitment for office space, the vehicular access constraints may still represent challenges that undermine the viability of development.  Council unlikely to require additional office floorspace due to increasing movement to flexible work arrangements.  Would require a long term commitment from Council to provide certainty for a future developer.  Car parking lost through development of the site would need to be provided elsewhere in the GMAC at Council expense.
Retain property as car park and await improved market conditions before determining a future direction for the site.	Provides an opportunity for market dynamics to evolve and, potentially, for Council to achieve a greater return on its property holding.	Does not address the considerable constraints that apply to the site in terms of ongoing vehicular access through the site. Does not fulfil planning objectives for the GMAC. Results in an outcome where a significant and strategic site remains underutilised.

#### Recommendation

The 7 Flintoff Street site is a challenging development proposition. With the existing and ongoing constraints relating to vehicular access through the site, achieving a viable development outcome may prove difficult. However, the site is strategic in terms of its position adjacent to Council's core landholdings and Council's objectives for the future of the GMAC.

It is considered important however, that a resolution to the site's future be pursued rather than allowing the site to remain as an at-grade car park in the longer term. Moreover, as some of the potential options require the acquisition or use of other sites, it is important that options for 7 Flintoff Street be exhausted before decisions are made by Council in relation to 15-17 Flintoff Street, or by Australian Unity in relation to 9-13 Flintoff Street.

Accordingly, it is recommended that:

- As a first priority, discussions be held with Australian Unity to determine the potential for Council to acquire the 9-13 Flintoff Street site
- Secondly, and also in discussion with Australian Unity, determine the
  potential for a land swap involving the 9-13 Flintoff Street site and
  Council's site at 15-17 Flintoff Street.
- Thirdly, Council considers its future office needs and, if additional space is required, determine the potential for office space to be incorporated into a redevelopment of the 7 Flintoff Street site by Council, or by a private developer.

- Fourthly, Council considers whether a multi-deck parking structure
  could be constructed on the site that would be effectively tied to the
  existing multi-level car park to the north. Options would be to include
  a top deck that would expand the Greensborough Walk platform
  and include a public space. An alternative option may be to consider
  the potential to combine options three and four with a larger scale
  outcome that includes both parking and commercial office space.
- As a final outcome, retain the site for parking and, in the longer term, potential development.

### **Future Built Form Outcome**

 Future Built Form Outcome: Potential commercial or residential multilevel development combined with similar built form on the 9-13 Flintoff Street site.



### 9.6.2 15-17 Flintoff Street Car Park

### Discussion

The 15-17 Flintoff Street site has no obvious encumbrances and represents an attractive proposition for future redevelopment. The key question is when development at a suitable scale will be commercially viable to ensure the site's location and scale (2,300m²) is fully utilised.

As noted, the site is not considered suitable for retail development (except as a small component at street level of a more significant development) and a development comprised entirely, or mainly, of commercial office space is also considered unlikely to prove viable even in the medium to long term.

A multi-level residential apartment development is considered the highest order use for the site however, as noted, Greensborough presently represents a marginal prospect for such development, particularly at the scale encouraged in local policy. The COVID-19 pandemic has further diminished the prospects of centres such as Greensborough evolving into a higher density residential market in the short term.

However, Council retaining ownership of the site and the site itself remaining effectively vacant for an undetermined period of time results in an opportunity cost to the community. Equally however, a short-term development at a lower scale may represent an under-development of the site and also represent an opportunity cost to the community, particularly if short term development resulted in the subdivision of the property and subsequent fragmentation of ownership

The need for additional social and affordable housing, as well as demand

for aged care and retirement living, provides an alternative and, potentially, interim development arrangement particularly if accommodation at a lower scale and short-to-medium term nature could be achieved.

In this regard, a ground lease with a Community Housing Provider or similar Housing Association who could fund the construction of additional dwellings (albeit at a lower scale than ultimately achievable) to meet community need whilst preserving council's ownership. A range of variations to this strategy could be investigated in detail should initial interest be established.

Finally, the adjoining owner of the site at 9-13 Flintoff Street (Australian Unity) is an active participant in a range of non-permanent accommodation asset classes including independent living, aged care and disability housing. An approach could be made to consider the potential for a development of the site (or both sites) with, potentially, Council continuing as the owner of the 15-17 Flintoff Street site. Similarly, an opportunity may exist with Australian Unity to determine their interest in a process to explore creative solutions, including a land swap or similar arrangement, in order to stimulate development of the currently vacant corner site and better integration of 9-13 Flintoff Street to the 7 Flintoff Street site and Council's other core land holdings.

An indicative land value in the order of \$1,500/m² to \$1,750/m² is considered likely for the 15-17 Flintoff Street site. This figure is at the higher end of the land values in Table 4 but has regard for the site's proximity to Greensborough station and the potential for a significant development at some point in the future (noting that a development of significant scale is unlikely to be viable at this point of time). This would provide an unencumbered value of \$3.5 million to \$4 million.

Table 7 - Pros and cons of 15-17 Flintoff Street Car Park

15-17 Flintoff Street	Pros	Cons
Council offers a ground lease to a provider of social, affordable housing, or an aged care services provider with a view to providing an interim accommodation solution on the site, albeit at a significantly lower scale than set out in the objectives for development in the GMAC.	Activation of the site for the purposes of a socially desirable outcome. Activation occurs in the short term. Council retains ongoing ownership of the site. Longer term use of the site retained to accommodate a significantly higher density outcome more aligned to the longer term objectives for the GMAC.	Likely to represent a lengthy and, potentially, costly, administrative process to achieve an interim use.  Outcome would be fixed for a still significant period of time during which considerably higher density uses may become viable.  Once interim use is established, it may be difficult to progress to a longerterm vision for the site.
Council looks to sell the site to a provider of social or affordable housing, or an aged care provider; or similar.	Activation of the site for the purposes of a socially desirable outcome.     Development occurs in the short term.	Development may not activate the site in a way envisaged in long term planning objectives for the GMAC.  Development outcome may not represent best use of a site located close to a train station.  Sale price falls well short of what may have been achievable in the future.
Council directly approaches Australian Unity (owner of the adjoining site at 9-13 Flintoff Street with a view to working together to achieve an interim or ultimate development outcome on the site.	Activation of the site for the purposes of a potentially socially desirable outcome. Development occurs in the short term. Could result in redevelopment of both sites.	<ul> <li>Likely to represent a lengthy and, potentially, costly, administrative process to achieve an acceptable use to Council.</li> <li>Development may not activate the site in a way envisaged in long term planning objectives for the GMAC.</li> <li>Development outcome may not represent best use of a site located close to a train station.</li> <li>Sale price falls well short of what may have been achievable in the future.</li> <li>If an interim use is established, it may be difficult to progress to a longer-term vision for the site.</li> </ul>
Council directly approaches Australian Unity (owner of the adjoining site at 9-13 Flintoff Street with a view to establishing the viability of a land swap or similar arrangement.	Provides Council with a consolidate land holding rather than the existing fragmented situation. Provides greater flexibility in regard to the future development and use of the 7 Flintoff Street site.	Likely to represent a lengthy and, potentially, costly, administrative process to achieve an acceptable outcome to Council.  Development of the 15-17 Flintoff Street site may not activate the site in a way envisaged in long term planning objectives for the GMAC.  Development outcome may not represent best use of a site located close to a train station.
Retain property as car park and await improved market conditions before selling the site for a high density development outcome (most likely residential)	Council retains control of the direction and scale of future development of the site.  When the viability of the higher density residential market in Greensborough is sufficiently advanced, Council realises significant return from sale of site.  Greater certainty that in the longer term, a quality, higher density development is achieved on a strategically important gateway site.	Site remains inactive in the short to medium term (5 to 10 years).     Delay in realising the objectives for development in the GMAC.
Use of the site as a bus interchange. It is assumed the Public Transport Victoria (or other relevant government agency) would purchase the site from Council, and undertake works. It is further assumed that a bus interchange accommodating six buses along with associated infrastructure and landscaping would require the full site.	Establishment of important public transport infrastructure in a convenient location adjacent to Greensborough train station.     Active use that attracts a significant foot traffic potentially provides advantage for nearby properties.	Use of land inconsistent with planning objectives for the site. Results in a significant underutilisation of a key site in the GMAC.

### Recommendation

The potential for an interim built form solution to occur on the site is considered limited as even a commitment to a low scale development incorporating social or affordable housing, or aged care, is likely to require a relatively long ground lease to amortise development costs.

Additionally, once an interim built form outcome is established on the site, removing that use for the purposes of sale to a private developer for the purposes of a higher density development outcome may be problematic.

A discussion with Australian Unity concerning the potential for a land swap or similar arrangement is considered an appropriate step in determining the future of the site however, any such outcome is likely to prove complex and administratively difficult. Even so, a conversation may be to the advantage of both parties simply to explore the potential for more detailed discussions.

Given the site's high exposure and location proximate to what will be the new Greensborough train station, it is considered that the optimal future for the site should involve a high quality development of significant scale; when the market is ready.

Accordingly, it is recommended that Council retains ownership of the site at 15-17 Flintoff Street.

### **Future Built Form Outcome**

Based on the recommendation, the future built form outcome on the site is likely to involve a significant residential development that takes full advantage of the eight controls that apply to the site.



### 9.6.3 Henry Street Car Parks

#### Discussion

At almost 1.2 hectares, the main Henry Street car park site represents a significant land holding. Moreover, the site is situated directly south of Main Street in an area that has experienced signs of regeneration and directly east of a refurbished Woolworths supermarket.

Combined, the additional car park sites in Howard Street and Stubley Court provide a further 2,100m2 in land area, and an additional future development opportunity. Notably, the smaller land area of these sites, along quieter nearby residential setting provide a different context in terms of development opportunity.

In considering the future of the sites, the Stubley Court and Howard Street sites could be considered as a standalone site as they are separated (by Howard Street) from the main Henry Street site.

The Henry St car park represents one of the GMAC's most significant land holdings, though its future development is likely to prove complex due to the medium density nature of the preferred development outcome (3-6 levels) and the need for Council to replace the high number of car parks that would be lost should the site be redeveloped. A mechanism (likely to prove costly and complex) may require the inclusion of some of the public car parking within a redevelopment scheme for the site to manage community and trader expectations of

car parking retention in this part of the GMAC. This may be achieved by delivery of a multi-deck car park on part of the site that could be sleeved by appropriate development to enable the balance of the site to be made available for less constrained development. As note however, such an outcome is likely to be costly. Alternatively, replacement car parks could be located elsewhere in the GMAC.

The site may also be of interest to large format retailers not presently represented in the GMAC though the most likely option in a retail sense would be a large format restricted retailer such as Officeworks. Effectively, this would see a large shed-like structure constructed on the site unless integrated with other commercial and retail uses. Either way, a retail development of the site is likely to represent a low-rise development outcome on a significant and strategic site.

The planning scheme encourages development with some vertical scale (between 3 and 6 levels across the site with some capacity to increase the number of levels by using the contours of the site). This suggests a residential development, though the yield (number of dwellings) is likely to be limited through the need for on-site parking for future residents, along with any public parking required to be retained on the site.

Having regard for the comparable sales data set out in Table 5, it is considered that an indicate rate to adopt for the Henry Street car park is likely to be in the order of \$600/m² to \$700/m². This rate is in the midrange of the rates outlined in Table 5, and reflects the site's location adjacent to a major activity centre, walking distance to public transport infrastructure (Greensborough Station) and the significant land area. This suggests an unencumbered value in the order of \$7 milllion to \$8 million.

Table 8 - Pros and cons of Henry Street Car Parks

Henry Street Car Parks	Pros	Cons	
	Provides a potential catalyst development to assist in showcasing the potential for future development in the GMAC.		
Call the Hayand Ctreet and Ctubley Court sites	Provides Council with additional funding to provide offset parking and, potentially, other amenity improvement.	Council must provide alternative parking elsewhere including, potentially, within the Henry Street car park.	
Sell the Howard Street and Stubley Court sites for the purpose of a mixed-use development.	Represents a discrete area and does not compromise the potential for the larger Henry Street landholding.	Potential for sites to remain undeveloped in the short to medium term.	
	Aligns with the planning objectives for the GMAC.		
	Provides a relatively short term development outcome.		
Seek expressions of interest on the main Henry Street site to establish market interest in	Establishes potential market interest for the site including insight into possible development outcomes without having to commit to an outcome.	Council must provide alternative parking elsewhere.     Provision of offset parking within the site represent a potentially costly and difficult exercise.	
acquiring all or part of the site.	May lead to an unexpected high-quality outcome for the site.	Likely to represent a complex and costly exercise for Council to undertake.	
Seek expressions of interest in potential use part or all of the site for a ground lease to establish interim business or accommodation uses. This option may include the interim use of the land by, for example, social housing providers.  • Provides a potential short-term outcome for part (or all) of the site along with an interim income for the site.		Council must provide alternative parking elsewhere. Likely to represent a complex and costly exercise for Council to undertake. If interim uses included socially advantageous outcomes, the interim nature of the solution may become permanent, compromising the longer term value of the site to Council.	
etain all properties for current use and await nproved market conditions.  • Provides Council with a longer term financial asset as market conditions improve.		Planning objectives for GMAC not realised in the short to medium term.	

#### Recommendation

- The Stubley Court and Howard Street properties are considered to represent genuine mixed use development opportunities and this opportunity should be tested by Council through an expression of interest process or direct sale of the properties. The objective would be to ensure the resultant development represents a quality multilevel outcome (appropriate to the site's context) that provides an example of what can be achieved in the GMAC and acts as a catalyst for future development.
- If the recommendation is adopted, the replacement and provision of new car parking will be a matter Council will have to consider.
- Based on the interest and success, or otherwise, of this process, a more informed decision can be made in relation to the main Henry Street car park site.

#### **Future Built Form Outcome**

A 3-4 level mixed use development in the Stubley Court and Howard Street properties, with the main Henry Street car park retained in the short term. In the medium to long term, a primarily residential development of 3-6 levels on the main Henry Street car park with basement or undercroft parking underneath.





#### Discussion

The triangular car park site at 6 Hailes Street is approximately 390m<sup>2</sup>. In its favour, the site enjoys high exposure to passing traffic, and is proximate to both Greensborough Plaza and Greensborough train station.

The Triangle car park site represents a difficult, but not impossible, development proposition. If the site was to be sold, it is considered unlikely the site would be viable as a multi-level mixed-use development site in the current market. Given the site's high exposure to passing traffic, it is more likely that a fast food development would be proposed.

For conventional retail or office development, the site's triangular configuration would result in an inefficient development outcome, and a relatively expensive construction.

Having regard for these attributes and the potential of the site to accommodate a multi-level mixed-use development (albeit one that is somewhat limited in scale due to the size of the site and its configuration), it is considered that an indicative unencumbered value of \$1.0 million to \$1.3 million is likely to apply.

Several options exist for the site:

- · Council sells property (presumably for private sector development).
- Council retains property but offers a long term ground lease to encourage interim activity, including potentially a short to medium term built form outcome on the site. At the conclusion of the ground lease Council may resume control of the site and determine an appropriate outcome.
- A social or affordable housing provider is sought to undertake a redevelopment of the site (with Council selling the site or entering into a long term lease).
- Council retains the site as a car park until a more suitable or higher order option becomes apparent.

Table 9 - Pros and cons of Main Street Triangle Car Park

Main Street triangle car park (6 Hailes Street)	Pros	Cons	
Sell property	Provides Council with cash funds for alternative parking measures or other purposes. Potentially activates high exposure site (extent of activation dependent on use and design). Facilitates development in the GMAC.	Given nature of site (exposure to passing traffic), strong likelihood that subsequent commercial development would be as a fast food outlet. Such an outcome is unlikely to facilitate the broader development objectives for the GMAC.	
Retain property but offer long term ground lease (say, 20 years) through expression of interest process for business or other use.	Site is retained by Council in the longer term to assist in achieving longer term GMAC objectives. Provides interim use and (potentially) activation of high exposure site. Provides Council with an interim (albeit limited) income stream.	No guarantee a lessee will make an offer for the site. Interim built form is unlikely to represent quality built form outcome. No guarantee that at the expiry of the ground lease, market conditions will have improved sufficiently to support a development of the site consistent with longer term objectives.	
Explore the potential for social and affordable housing with the social and affordable housing sector.	Potential entry point in GMAC for important and expanding housing.	Triangular configuration of site results in higher construction costs in a market sector that is highly cost sensitive. Ground level commercial or retail tenancies may be difficult to attract given lack of direct foot traffic.	
Retain property as car park and await improved market conditions before making a decision.	Site is retained by Council in the longer term to assist in achieving longer term GMAC objectives. Minimal administrative burden on Council in the short to medium term as current use is retained.	Unattractive and high exposure site is retained as at-grade car park for an undetermined period.  Present value of site is locked with Council unable to release funds for amenity or parking improvements elsewhere in the GMAC.	

#### Recommendation

Although a sales process may achieve an outcome for Council, the likelihood is that a subsequent development of the site would result in a single-level, lower order use that does little to advance the longer-term objectives for the GMAC.

Even so, at present, the high exposure site does little to contribute to the public realm and life of the activity centre.

It is recommended that Council further investigates the potential for a medium-term ground lease (of, say, 20 to 30 years) with a view to attracting business activity to the site (potentially, for example, a drive through coffee shop). The key advantage of this outcome is that Council retains property over the medium to longer term with the potential to reassess the viability of a more intensive redevelopment of the site at a future date.

#### Future Built Form Outcome

If the recommendation is adopted, the replacement and provision of new car parking is a matter Council will have to consider.

If the recommendations are adopted, an interim use may involve a retail premises such as a drive through coffee shop. In the longer term, a mixed-use development involving retail facilities at ground level with 3-4 levels of residential (including potentially, social and affordable housing) and/or commercial floorspace above.

# **APPENDICES**

# 10.0 Appendix A - Strategic Documents

### 10.1 Strategic Documents

Appendix A provides a detailed summary of existing relevant strategic documents, for the study area and the Greensborough Activity Centre more broadly. Analysis from this review informs and contributes to the key findings identified throughout this report.

#### The Greenbook: Greensborough Principal Activity Centre Plan Greensborough and Partners (October 2006)



The Greensborough Principal Activity Centre Plan incorporates a structure plan, urban design framework and transport plan to describe the conditions and requirements for the future development and growth of Greensborough. The Plan is geared towards expanding the town's appeal to visitors and patrons beyond the City of Banyule and is predicated on the platform of growth, renewal and sustainability.

The seven principles of the Plan are: sustainability, innovative urban design, diversity, ease of movement and connectivity, greener Greensborough, the public realm, and in integrated centre.

Of key relevance to this study, are the guidelines and recommendations relating to the public realm and built form.

#### Principle 2 - Innovative Urban Design

Seeks to "transform Greensborough through innovative urban design that is unique, site specific, diverse, understandable and adaptable."

Strategies to achieve this include:

- Encourage high quality urban design that is responsive to and reinforces the locally distinctive topography, features, characteristics and landscape of the centre.
- Encourage highest density built form in locations which have the greatest access to public transport and where building design can ensure significant amenity impacts on existing residential areas outside the Activity Centre are minimised.
- Promote high quality and distinctive built form outcomes on prominent corner and infill sites.
- Require the "visual bulk" of new development to respond to the grain
  of the existing urban environment.
- Encourage building forms which can accommodate a variety of uses and changes of uses throughout the life cycle of the building.
- Promote the provision of gateways, landmarks and focal points throughout the centre.
- Encourage buildings to be designed to take advantage of views and vistas towards the nearby Plenty River Valley and parkland.
- Encourage consolidation of land to facilitate the creation of viable development sites.

#### Principle 4 - Ease of Movement and Connectivity

Seeks to "promote a sustainable traffic and transport network and maximise mobility for all." Relevant strategies include:

- Develop a modal interchange to improve access, transfer and amenity for users of train and bus services to ensure that public transport is a more attractive, viable and easy alternative to using a car.
- Give priority to pedestrian movements within the centre by creating a new pedestrian network and rationalising the vehicle network without compromising the viability of commercial interests or traffic flow.

86

Greensborough North-East Gateway Integrated Strategic Plan - Background Review

 Create a network of major pedestrian routes within and around the Activity Centre.

#### Principle 6 - Public Realm

Seeks to "promote the civic role and function of the Greensborough Principal Activity Centre." Relevant strategies include:

- Create a series of new public spaces across the centre, each with a distinctive character and scale.
- Ensure the public realm is coordinated and presents a cohesive, attractive and safe environment.

#### Landscape Design Principles

#### Main Street

- Improve the pavements, using high quality materials to create a cohesive and uniform redevelopment of the streetscape that gives Main Street a unique and distinctive identity.
- Create wider pavements, particularly on the southern side of the road to encourage pedestrian use and on street activity.
- Emphasise the view and visual connection to the surrounding Plenty River Valley, Greensborough Walk and Town Square.

#### Flintoff Street

- A landscape that is connected to the aquatic centre and the public realm of Main Street and Flintoff Street.
- A landscape space that is flexible enough to accommodate a wide range and scale of public events.
- Spaces that are usable in all weather conditions, providing shade in summer and shelter in winter.
- A landscape that is a showcase of environmental best practice and reflects the environmental values of the community and council.

- A landscape that is integrated with the adjacent building developments to ensure connectivity and active edges to all adjacent developments.
- A landscape that provides a safe place for all people, at all times.
- Consideration must be given to crime prevention through the design of this environment. Ensuring that the space is well lit at night, that there is good public surveillance and no areas of potential entrapment.
- The design of the landscape must allow for equal and equitable access for all people.

#### Para Road and Railway Connection

• Creating strong pedestrian links from Flintoff Street to the station and the adjacent parkland.

#### Grimshaw Street

- Extensive tree planting to contribute to the overall greening of Greensborough.
- Avenue planting that visually connects to the surrounding landscape of the Plenty River Valley.

#### Desired Future Character

Within the Activity Centre (AC) boundary the renewed Greensborough will provide a hierarchy of public spaces ranging from the generous Greensborough Walk and landmark Town Square, and the 'high street' experience of Main Street down to more intimate spaces.

With the traffic network in the AC modified to encourage perimeteroriented access, pedestrians will be better accommodated and able to move more easily about the City. Main Street will no longer mark a division in the AC, with pedestrians given priority over vehicles and central barriers to pedestrian movement removed.

Background Review - Greensborough North-East Gateway Integrated Strategic Plan

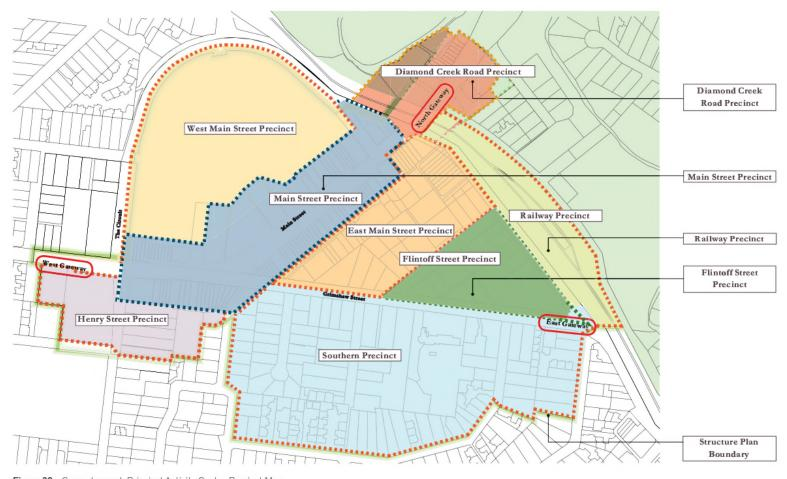


Figure 39 - Greensborough Principal Activity Centre Precinct Map

88

Greensborough North-East Gateway Integrated Strategic Plan - Background Review

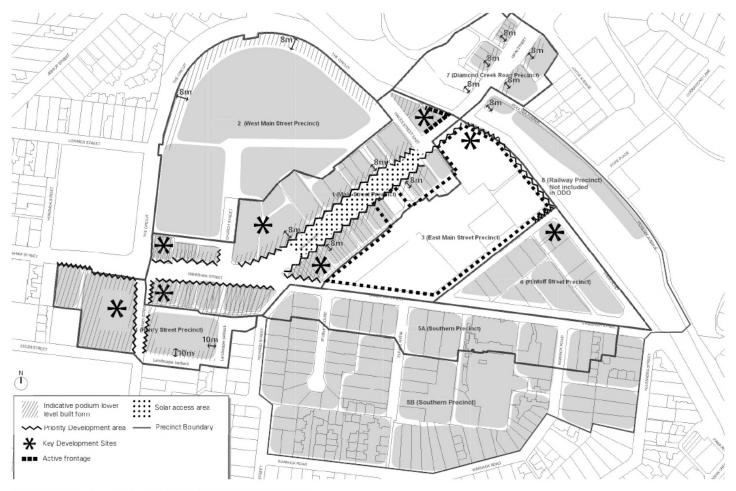


Figure 40 - Greensborough Principal Activity Centre Built Form Outcomes

Background Review - Greensborough North-East Gateway Integrated Strategic Plan

89

#### **Precincts and Design Guidelines**

#### Main Street Precinct

#### Objectives

- To ensure Main Street retains the character and characteristics of a retail strip, with a high priority on pedestrian access and amenity along the street.
- To ensure development along the Main Street is of a pedestrian scale.
- To maintain and encourage safe and easy pedestrian movement.
- To provide linkages between Main Street and the surrounding areas.
- To provide for the physical and functional integration of Main Street, with Greensborough Walk, Town Square and Greensborough Plaza.
- To encourage all buildings to have active and transparent shop fronts at ground level to allow for natural surveillance of the street.

#### Built Form Character

Building heights have been established to preserve a lower height at the frontage, with zero lot setback up to four levels forming a continuous frontage at street level. Beyond this higher building form is allowed, with setbacks preserving the appearance of the street. All frontages must be activated and facing the street, with no 'blanked-out' facades at street level.

Additional height is permitted on key development sites, at the entry to the Activity Centre. It is expected that new development at gateway locations will be significant landmark buildings.

#### Aspirations for the Main Street Precinct

- Main Street will establish new strategies for the integration of the 'high street' strip shopping experience with that of the Greensborough Plaza.
- Main Street will be an urban 'high street' in the civic sense.
- To ensure Main Street is an active interface between the adjoining precincts and that pedestrian movement across the street and from the railway station to the top of Main Street is maximised.

 To provide for linkages between Main Street and the surrounding area, including open space networks and housing.

#### East Main Street Precinct

#### Objectives

- To enhance the public realm by creating new public spaces that are safe, attractive and interesting places.
- To support a mixture of uses with active frontages and uses with nonactive frontages located at upper levels.
- To encourage higher density residential development.
- To encourage pedestrian movement between the precinct, Main Street Precinct, the West Main Street Precinct and the railway station.

#### Built Form Character

The East Main Street precinct provides Greensborough with a unique opportunity to develop an integrated, mixed use city block. A high priority for this precinct is the development of a new town square.

New development will need to take the sloping topography of the land into account allowing for sub-floor and above ground development. Built form is organised around an extended podium base, the upper height of which is defined by a series of public spaces linked to Main Street. Above the podium a series of development envelopes have been defined to accommodate a range of uses and activities. Heights in this precinct are controlled to maintain appropriate scale relationships to public spaces and adjoining streets. New development will also be designed to take advantage of the views of the Plenty River Valley and address the views back into the precinct from the valley.

The street frontage is to be developed with commercial frontage facing Para Road and Flintoff Street and the upper level provided with a treated facade to screen the deck car park. The street edge of Para Road and Flintoff Street is to be maintained in a manner that enables an active frontage to be provided at street level in the future.

Aspirations for the East Main Street Precinct

- The East Main Street Precinct features the Greensborough Walk and Town Square the heart of a revitalised Greensborough.
- Links between bus and rail services and the Town Square are also of primary importance, and consideration of accessibility issues will play a major role in the redevelopment of the East Main Street Precinct.
- The Plan aims to encourage well designed car parking facilities which do not dominate other uses and minimise hard paved at grade parking, to be located beneath the substantive built form.
- The proposed transformation of the Precinct is the key to the
  integration of the town centre. This precinct contains the Town
  Square and Greensborough Walk, which will create a focus for a
  broader network of pedestrian paths. The connection between the
  Town Square and Main Street will be important in activating the
  space.
- The Plan also aims to provide for a high quality pedestrian connectivity with the railway precinct and associated intermodal interchange.

#### Railway Precinct

Objectives

- To encourage the development of a Modal Interchange.
- To improve connectivity between the station to the rest of the Activity Centre, particularly Main Street and the Plenty River Valley parkland.
- To improve the pedestrian access to the station.
- To improve the appearance and design of the station building and surrounds.
- To investigate development that maximises the operation of the station, while accessing views of the Plenty River Valley and surrounding hills, including opportunities for higher density residential development on land surplus to public transport requirements

#### Built Form Character

New development within the precinct will include a modal interchange for rail and bus services. The modal interchange will provide improved access, transfer and amenity for users of public transport users within the Activity Centre. Good urban design solutions will address the difficulties with the topography of the land to improve access to the rest of the Activity Centre, particularly Main Street.

It is intended that further strategic work will be undertaken to identify sites within the precinct that are surplus to public transport needs that can be developed for higher density residential development. No height limits have been placed within the precinct but it would be expected that new development will be designed to take advantage of the views of the Plenty River Valley and provide an appropriate interface when viewed from the residential properties to the east of the railway.

#### Aspirations for the Railway Precinct

- The Plan demands an innovative solution for the connection between the railway and the rest of the GPAC. This aspiration is made more difficult due to height of the escarpment.
- Improving intermodal connections, and the connection between the rail precinct and the central GPAC, will help contribute to the creation of a sustainable transport network. Managing the interface between pedestrian and vehicle flows will be a high priority.
- Improving the accessibility and design of the Station will contribute to the public realm of Greensborough, providing an attractive pedestrian link between the centre of the GPAC and the Station.

#### Key Urban Elements of Relevance

#### Pedestrian Network

The GPAC will be characterized as an environment where the pedestrian is given priority. This will be achieved through the implementation of an improved network of public pedestrian paths, in both new and existing developments and neighbourhoods.

Links between the Greensborough Plaza shopping mall, Main Street and the new facilities clustered around the Town Square will be designed for accessibility, and for passive safety at all hours of the day and night. Links from the Railway Station to the new Town centre and Greensborough Walk will be equally accessible and legible in the urban environment.

#### Greensborough Walk and Town Square

The new Town Square and Greensborough Walk will be the new civic heart of the transformed urbane public piazza. The main urban design outcomes for the Town Square are the creation of an accessible, pedestrian friendly, activated space that is fully integrated with the major community aspects of Greensborough.

Safety and passive surveillance of the Town Square is important making the mix of retail, residential and commercial programming integral to creating a positive, well utilised space. Residential development adjacent to the Town Square is essential to the creation of a precinct that is 'alive' at all hours of the day.

#### Main Street

Main Street is currently geared to the rapid movement of traffic, in particular the passage of buses. In the interests of creating a safer pedestrian environment the Street has been divided down the middle by a fence that effectively separates the north western and south eastern sides of the Street.

The existing landscape will be upgraded to reflect the renewed role of Main Street as a premier public and retail space. Creating a material and thematic consistency between Main Street and a broader network of pedestrian paths, both existing and new, will improve the quality and experience of the public realm in Greensborough, and form the basis of a newly walkable and accessible town centre.

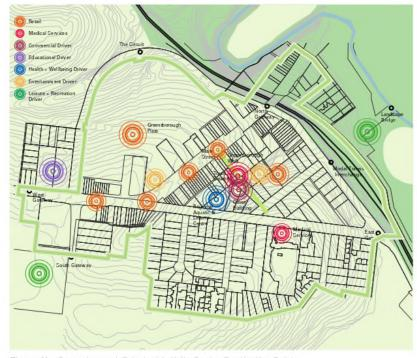


Figure 41 - Greensborough Principal Activity Centre Destination Points

92

Greensborough North-East Gateway Integrated Strategic Plan - Background Review

#### Greensborough Activity Centre - Urban and Landscape Design Guidelines for Precincts 2, 5 and 6

David Lock Associates for Banyule City Council (November 2015)



The purpose of the Urban Landscape and Design Guidelines (the Guidelines) was to reappraise the heights and setbacks in Precincts 2, 5 and 6 within the Greensborough Principal Activity Centre. Currently, the guidance in relation to Precincts 2, 5 and 6 is provided within Activity Centre Zone, Schedule 1 contained within the Banyule Planning Scheme.

The reappraisal was required as the current provisions in relation to the precincts do not provide clear or suitable guidance for achieving maximum building heights and minimum floor level setbacks. Council sought a succinct set of design guidelines that maximise the opportunity for development whilst at the same time, reflecting the identity and character of Greensborough.

Under the ACZ Schedule, the Guidelines are included in the Banyule Planning Scheme as a Reference Document. Accordingly, the Guidelines must be used when assessing relevant planning permit applications for use and development in Precincts 2, 5 and 6.

The Guidelines provide detailed requirements in relation to the following:

· Building heights and setbacks;

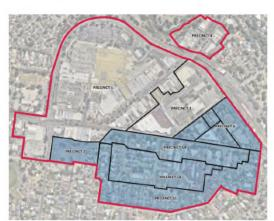
- · Public and private realm landscaping;
- An appropriate built form response to topography and managing visual impact of the buildings outside the Activity Centre boundary;
- · Interfaces between residential and non-residential areas of land; and
- · Amenity impacts of higher built form on neighbouring areas of land.

#### Aims and Objectives

The Guidelines seek to achieve three high order aims.

- 1. Support higher density, mixed use and transit oriented development.
- 2. Respond to extraordinary natural attributes and visual linkages.
- 3. Maximise landscape opportunities.

The study area for the Guidelines does not include the study area subject to the background review. However, as some of the Objectives are relevant to the wider Activity Centre and Precinct 6 and Precinct 5A share interfaces with the study area it has been included in this analysis.







Background Review - Greensborough North-East Gateway Integrated Strategic Plan

Item: 5.1

The following Objectives from the Activity Centre Urban Design Guidelines have been found to be relevant and have been addressed in the Guidelines. These Objectives apply to all Precincts.

- Integrate transit stops and interchanges into the design and layout of the Activity Centre, and locate them centrally.
- 2. To design streets that comfortably and safely accommodate the pedestrian and cyclist.
- 3. To provide a focus for the local community and reinforce a local sense of place or identity.
- 4. Ensure the scale and form of higher density housing in Greensborough Activity Centre is appropriate.
- To ensure higher density housing sensitively responds to the surrounding neighbourhoods.

#### Precinct 6 - Flintoff Street

The northern and eastern boundaries of Precinct 6 abut the study area and therefore are of relevance.

#### **Precinct Objectives**

The Objectives of this Precinct seek to encourage development of high density commercial and residential buildings, enhance the pedestrian experience of Flintoff Street connecting the station with Main Street, and provide improved pedestrian connections to Main Street through the Key Pedestrian Areas.

Objectives relating to views and vistas focus on responding to the natural setting, building spacing and improvements to physical and visual connectivity.

#### **Precinct Guidelines**

Guidelines for the Precinct focus on contemporary architectural styles and distinctive elements on prominent corners. Development facing Flintoff Street and Grimshaw Street should have active frontages at the ground level. Street walls should be no greater than 4 storeys and development should make a positive contribution to the centres skyline by avoiding excessively tall or bulky buildings. Importantly, development should provide internal and external pedestrian connections with key pedestrian routes linking Main Street, the railway station and the Plenty River Parkland.

The Guidelines seek to minimise impacts on views by reducing visual bulk and ensure views between buildings through recessing upper floor elements. Where possible, development is encouraged to retain remnant and skyline trees into the streetscape and building design.

Landscape treatments of setback areas should reflect the appearance of those in adjoining streets. To blend buildings into the landscape, rooftop planting should be provided where possible.



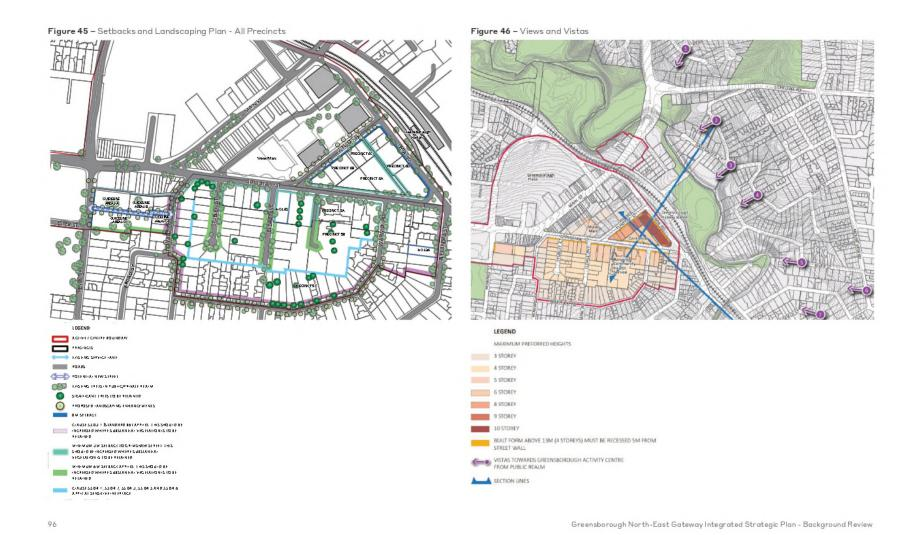
Figure 43 - Building Heights and Massing Plan - All Precincts

Sub-Precinct	Preferred maximum building height (vertical measurement taken at the centre of the site frontage at the front building wall).	Preferred street wall treatment (vertical measurement taken at the centre of the site frontage).	Preferred setback
6A	20 metre maximum building height.	13 metre (4 storey) street wall height.	3 metre setback.
6B	26 metre maximum building height.	As above.	O metre front set back on Flintoff Street, 3 metre front setback on Grimshaw Street.
6C	29 metre maximum building height.	As above.	0 metre front set back.
6D	32 metre maximum building height.	As above.	O metre front setback on Para Road, 3 metre setback on Grimshaw Street

Figure 44 - Precinct 6 Precinct Requirements

Background Review - Greensborough North-East Gateway Integrated Strategic Plan

95



# Level Crossing Removal Project Urban Design Framework LXRP (2020)

#### **Key Implications**

The principles and objectives outlined within this document will have a high-level impact on the proposed redevelopment of Greensborough Station, provided that future development considers these objectives as part of any design response.

Specifically, these guidelines will encourage a well-connected station precinct that is easily accessible and integrates with the existing activity centre through high-quality public realm design, signage and wayfinding.

Importantly, the existing character and identity of the Greensborough Activity Centre will be enhanced by ensuring that design outcomes embody existing character attributes and considers its relationship to the local community. This will help to generate a well-defined identity and sense of place, contributing to a strong and vibrant Activity Centre.

Any development at Greensborough Station will also need to ensure an appropriate response to the existing and likely future land uses in the immediate vicinity. This will ensure that the station is future proofed and capable of integrating with future development within the Activity Centre.



Figure 47 - LXRP Urban Design Framework

Background Review - Greensborough North-East Gateway Integrated Strategic Plan

#### Purpose of the Urban Design Framework

The Level Crossing Removal Project Urban Design Framework (UDF) provides site specific urban design guidelines that influence the delivery of future train stations associated with the project.

The UDF sets out key principles, objectives and measures that:

- Ensure good urban design considerations are integral to project design considerations;
- Guide the evaluation of design proposals and facilitate ongoing advice and feedback; and
- Establish the minimum quality expected by the Victorian Government for development associated with the Level Crossing Removal Project.

#### Vision, Principles and Objectives

The overarching vision of the UDF is to achieve high quality design outcomes for the Level Crossing Removal Project, and to align with the strategic intent for each precinct and place.

To achieve this, the UDF outlines a number of key principles and associated objectives which relate to the following themes:

- Identity
- · Urban Integration
- · Connectivity and Wayfinding
- Accessibility
- Safety Amenity
- Vibrancy
- · Environmental Sustainability

Specific guidance is provided in the form of detailed measures that provide performance requirements which demonstrate how the above principles and objectives can be achieved.

#### Application

The vision, principles and objectives have been drafted as general guidance for all Level Crossing Removal Project proposals. All proposed development as part of this project will need to consider design responses that achieve these high level objectives.

#### Plan Melbourne

Victoria State Government (2017)



Plan Melbourne is the strategic planning document for metropolitan Melbourne. The Plan identifies Greensborough as a Major Activity Centre (MAC) that provides a wide range of goods and services.

Outcome 2 relates to the role of Major Activity Centres and includes the following directions and policy:

- Support new housing in activity centres and other places that offer good access to jobs, services and public transport.
- Deliver more housing closer to jobs and public transport.

The Plan states that MACs provide opportunities for more medium- and higherdensity development in middle suburbs close to jobs and services.

The opportunities for investment and growth clearly extend into the study area given the central location in Greensborough, near employment and transport, commercial uses and public amenity.

Public Open Space Plan Banyule City Council (2016)



The guiding principle of the Public Open Space Plan is focused on community health and wellbeing. The vision for Banyule is "A green City that provides high quality, sustainable, accessible and well maintained public open space within 5 minutes walk of residents."

The guiding principle and vision are supported by six objectives that underpin the basis of the Melbourne Metropolitan Public Open Space Strategy:

- Quantity
- Quality
- · Access and Connectivity
- Equitable Distribution
- Diversity
- Sustainability

The North Precinct consists entirely of the suburb of Greensborough, and contained 92.12ha of public open space (at the time of publication).

The Plan found that this Precinct is generally well catered for in terms of public open space, but there are pockets where ease of local access to public open space is made difficult by barriers of various types.

The Greensborough Activity Centre is a prime example of this. Whilst at present there are a limited number of residents living within the Activity Centre, as proposed development

proceeds the issue of improving access will become increasingly important.

The Plan recommends the following actions.

- Develop further strategies to strengthen pedestrian and cyclist connection between the Greensborough Activity Centre, public open space and the Principle Bicycle Network.
- Prepare a local open space strategy for the Greensborough Principal Activity Centre, to address specific and complex public open space needs, including improving connectivity and investment in appropriate open space related infrastructure.
- Increase pedestrian and cycling connectivity to public open space from areas with, or earmarked to have, high-density residential development by investing in appropriate infrastructure, such as Greensborough Activity Centre.

100

#### **Economic Development Plan**

Banyule Business (2015)



The Banyule Economic Development Plan is Council's plan for facilitating growth in the local economy. The Plan identifies the key strengths, weaknesses, opportunities and challenges to economic development in the municipality.

Strengths of the Banyule economy include a significant business base, vibrant activity centres, strong entrepreneurial culture and a regionally significant health sector. Greensborough's strengths are a strong retail centre, road/ rail access and service-based activity such as health and education.

Key issues for economic development in Banyule include a declining manufacturing base, slowing retail growth and rising unemployment. These issues are slowing economic development in Greensborough.


The Plan highlights recent infrastructure improvements that have contributed to the development of Greensborough and reinforced it's role as a MAC. This includes improvements to Greensborough Walk, increase in recreational infrastructure (Watermarc) and further apartment development.

The Plan offers further opportunities to facilitate economic development in the municipality, and are applicable to Greensborough.

- Diversify it's employment base through the development of further office space, professional employment and entertainment uses.
- Explore greater uses for industrial sites in accommodating new business growth.
- Increases to commercial floor space within strategic sites to support home-based business expansions.
- Explore the role of tourism and visitation to stimulate economic activity.
- Explore opportunities for social enterprise support that promote economic growth while contributing to social or environmental goals.

#### **Banyule Integrated Transport Plan**

Banyule City Council (2015)



The Integrated Transport Plan provides long-term direction in transport and land use decisions in Banyule, with a vision where "Banyule is a city with accessible, sustainable and active communities, with good access to jobs, education, shopping and community opportunities within a safe transport network."

The Plan identifies six themes and objectives, which are: accessibility and mobility, land use and development, walking and cycling, public transport, streets and public spaces, and advocacy and leadership.

Approaches used to deliver the strategies and actions will include updating and creating new policies and processes; providing useful information and promoting ways to sustainably travel; advocating and collaborating with other stakeholders; and supporting and enabling sustainable transport use through upgrading infrastructure.

Strategic Directions and Actions of particular relevance to the study site include the following.

- Streets and public spaces will incorporate environmentally sensitive design features (SD17).
- Parking will be approached as a limited shared resource (SD18). The Plan identifies a need to develop and implement Parking Plans and Parking Overlays for the Greensborough Activity Centre.

#### Greensborough Activity Centre Transport Masterplan

ARUP for Banyule City Council (November 2017)



The Greensborough Activity Centre Transport Masterplan promotes the Activity Centre as a major public transport hub for the northeast region of Melbourne.

The Plan outlines the immediate transport challenges facing the Activity Centre, including poorly integrated public transport services, lack of cycling access and a lack of pedestrian amenity.

Of particular priority is investment in the development of a high quality integrated bus and rail transport interchange, at the heart of the Activity Centre.

The four objectives are as follows:

- Plan for a new integrated Greensborough Transport Interchange, improved bus routes, stop locations, frequency and services within and to Greensborough, duplication of the Hurstbridge rail line between Greensborough and Eltham, and a 10 minute rail service frequency to Greensborough.
- Manage through traffic to facilitate pedestrian, cycling, and public transport priority in the Greensborough Activity Centre.
- 3. Improve pedestrian access within the Greensborough Activity Centre.
- 4. Improve cycle access to and within the Greensborough Activity Centre.

The Masterplan proposes an integrated transport interchange, achieved through decking over the existing railway station. The construction of the facility would unlock opportunities to improve accessibility and connectivity, as well as development opportunities on the northern side of Para Road.

A Movement and Place Framework developed by Transport for Victoria recommended the improvements shown in the next figure.

Actions relevant to the study area include:

- Design and construct a fully accessible Greensborough Transport Interchange to facilitate bus to rail and bus to bus connectivity and provide a major hub for public transport in the Northeast region.
- Develop and deliver local projects to facilitate bus, cycle and pedestrian movement within and to the Greensborough Activity Centre includina:
- Improvements to Para Road and the Para Road/ Flintoff Street intersection, to facilitate bus, pedestrian and cycling movement to the proposed Greensborough Transport Interchange. (2018-2022).
- Main Street The Circuit Hailes Street intersection reconfiguration to facilitate traffic movement between Para Road and Grimshaw Street via the Circuit (2019-2020).

Background Review - Greensborough North-East Gateway Integrated Strategic Plan

- Grimshaw Street Para Road intersection improvements to facilitate pedestrian crossing movement (2018-2022).
- Grimshaw Street Treatments to improve bus priority along with walking and cycling amenity between The Circuit and Para Road (2018-2019).
- Grimshaw Street Main Street Intersection improvements to facilitate pedestrian crossing movement (2018-2019).

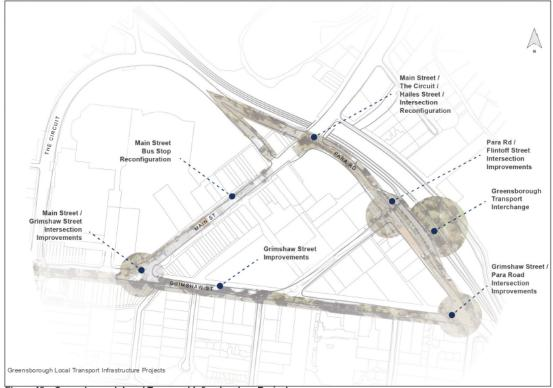


Figure 48 – Greensborough Local Transport Infrastructure Projects

Council Plan Banyule City Council (2017)



Banyule's Council Plan 2017-2021 sets the strategic direction for Council over the next four years. It outlines priorities and helps guide the services that Council provide to the community.

The key objectives outlined by Council are:


- Strong, Healthy and Inclusive Communities
- Environmental Sustainability
- · Great Places and Spaces
- Efficiency and Good Governance
- Engagement and Advocacy

The Plan identifies several strategic actions, that are applicable to the built form and urban realm within the Greensborough Activity Centre and the study area, as identified below:

- Improvements to local park facilities across the municipality, and particularly Greensborough.
- Complete improvements to the Grimshaw Street/Flintoff Street intersection, Greensborough in a partnership project with the transport Accident Commission and VicRoads.
- Continue planning, development and implementation of Council's activity centre parking plans, including Planning Scheme Amendments (PSA) for Parking Overlays in Greensborough.

- Develop public realm plans for key activity centres, including Greensborough.
- Purchase required complementary infrastructure projects such as a transport interchange at Greensborough.

# **Urban Forest Strategic Plan** *ENSPEC & Banyule City Council*



The Urban Forest Strategic Plan outlines strategic objectives to enhance the urban forest in Banyule. Urban forest consists of trees, both planted and naturally occurring within streets, parks, sports reserves, private property, along railway verges and waterways. Urban forest provides economic, environmental, social, health and ecological benefits to residents.

The Plan sets out a number of goals, with associated measures and actions for improving urban forest. The goals are focused on improving biodiversity, maintaining the urban character, improving the functional value of urban forest and improving the health and scale of urban forest.

Greensborough is a leafy suburb with an abundance of trees that contributes to the urban character. There are a number of statutory measures in the Banyule planning scheme for trees and vegetation in the private and public realm.

Improvements to the urban forest may be linked to development opportunities at strategic sites in Greensborough. The study area is located in the heart of Greensborough Activity Centre, where there are high volumes of pedestrian activity. Urban forest can create a more walkable urban fabric by reducing surface temperatures, as well as enhance community conceptions of public spaces.

#### Stewardship Strategic Plan

Banyule City Council (2019)




The Stewardship Strategic Plan focuses on the management and protection of the natural environment, which is recognised as a key asset in Banyule.

The document sets high level strategic directions for the environment and natural spaces within Banyule. The directions are focused on responding to climate change, water conservation and stormwater management, waste generation and proactive environmental management. Some of these priority areas may be linked to design elements of future development sites, such as waste generated in the construction phase and development biodiversity corridors on private land.

106

Greensborough North-East Gateway Integrated Strategic Plan - Background Review

Walking Strategy
Tract & Banyule City Council (2018)



The Strategy highlights the importance of walking for a broad range of health, social, economic and environment benefits. The Strategy sets out a long-term agenda for increasing walking activity in Banyule, as guided by three objectives:

- Create comprehensive walking network.
- Make it safer, easier and more comfortable to walk through Banyule.
- Support a walking culture in Banyule.

The key barriers to walking in Banyule are the steep topography, natural barriers such as rivers, creeks and waterways, railway lines and level crossings, wide streets and streets with high traffic volumes.

It is recognised that the built form and land use mix impact walking activity. There is a strong focus on encouraging walking in locations that connects people to activity centres, transport nodes, community facilities and public open space.

Greensborough Activity Centre is identified as a key area to promote greater levels of walking activity. The Strategy identifies existing infrastructure and land uses to promote walking, including:

 Improvements to shared user paths between Greensborough Rail Station and Eltham Rail Station.

- Prioritise pedestrian infrastructure in areas located within the Principal Public Transport Network (PPTN), which includes Greensborough Activity Centre.
- Improve the pedestrian environment surrounding Greensborough Rail Station and transport interchanges.

Other considerations to make walking more safer, attractive and accessibility include:

- Safety around school zones.
- Safety measures when crossing busy main and arterial roads.
- Provide flatter recreational walking circuits in steep areas.
- · Mitigating conflict on shared paths.
- Delivery of missing links in the shared path network and key strategic links.

Background Review - Greensborough North-East Gateway Integrated Strategic Plan

Arts and Culture Strategic Plan Banyule City Council (2017)



Banyule is recognised as a having a rich cultural heritage and a dynamic artistic and cultural community. The Strategy highlights cultural strengths and assets in Banyule, including:

- · Aboriginal and Torres Strait Islander Culture
- · The Heidelberg School
- Architecture
- · Neighbourhood Character
- · Artists and Arts Organisations
- Art Collection

The Strategy identifies key challenges for the arts and cultural sector in Banyule, such as a lack of facilities, people are time poor, lack of awareness of arts and cultural activities and difficulty engaging with significant socioeconomic disadvantage.

The Strategy focuses on strengthening the arts and cultural sector. This will include establishing dedicated cultural spaces within Banyule, with opportunities to integrate with planning for activity centres. Importantly, development in the study area could facilitate the delivery of arts and cultural events in Greensborough.

**Disability Plan**Banyule City Council (2017)



The Disability Plan is underpinned by Banyule's Inclusion, Access and Equity Framework, and seeks to ensure residents with disability have opportunities to take part in community life.

There is a strong focus on changes to the physical environment to improve access for people with a disability. The Plan calls for better access into private buildings, public transport and event spaces.

It is intended that services and facilities will enable equal access to reduce potential isolation and exclusion. This includes supporting equal access to civic participation.

108

Greensborough North-East Gateway Integrated Strategic Plan - Background Review

#### **Public Toilet Strategy**

Planisphere & Banyule City Council (2017)



The Public Toilet Strategy guides the future planning and provision of public toilets throughout the municipality. The Strategy considers the location, accessibility of toilets, level of cleanliness and safety and condition.

The vision for all public toilets in Banyule is:


"To ensure there is adequate provision of public toilets within Banyule, that are accessible for all users in areas of high public use, by working in partnership with other stakeholders."

Public toilets provide an essential piece of community infrastructure which contribute to the enjoyment and amenity of Banyule. The Strategy intersects with a range of existing plans and strategies, with the overarching aim of maintaining and enhancing public spaces, buildings and infrastructure.

The Strategy recognises the need for public toilets in areas of high public activity. Key locations include commercial areas, civic buildings, regional and significant neighbourhood parks, regional trails and sporting hubs.

The provision of public toilets facilitate walkable, accessible and safer public places and spaces.

Recreation Plan Banyule City Council (2017)



The Plan recognises the importance of recreation and leisure opportunities to the community. Participation in recreation is beneficial for health and wellbeing, social cohesion, economic growth and livability.

There is a need to ensure that recreation opportunities are relevant to the community and fulfil people's needs. Consideration of demographic changes and challenges in Banyule are important for the delivery of recreational opportunities:

- Increasing population
- Changing lifestyle expectations
- Increased housing density
- Cultural and linguistic diversity
- Increasing female participation in sport
- Ageing population
- Land availability
- · Ageing infrastructure
- Barriers to participation in recreation opportunities

Greensborough provides a range of community leisure facilities, including WaterMarc, a synthetic athletics track, playing fields, tennis and bowling clubs and shared trails.

Four goals have been developed to help further deliver recreational facilities in Banyule.
Goals are oriented around access to facilities, diverse recreational opportunities, community awareness in the delivery of recreation and sense of belonging through participation in recreational activities.

Key actions to guide the provision of recreational facilities in Greensborough include:

- · Development of the North East Link project.
- Opportunities for a joint-use agreement with Greensborough College for developing a synthetic pitch.

#### Banyule Bicycle Strategy (Draft)

Banyule City Council (2021)



The Banyule Bicycle Strategy will build on the achievements of the Banyule Bicycle Strategy 2010-2020 and will support cycling for recreation or transport becoming a viable and safe mode choice for everyone.

This strategy provides a suite of recommendations to assist Banyule City Council to improve the quality of the bicycle network within the municipal boundary, increase connectivity to the surrounding network, and encourage cycling participation. These recommendations have been informed by a comprehensive assessment of the existing bicycle network within the City of Banyule.

The strategy states the scale and topography as a reason for the differences in cycling demand in the municipality. Specific issues around the Greensborough and Greensborough Station are stated in the report:

- Greensborough:
  - Topography;
  - Space allocation on Main Street;
  - Surrounding Traffic Volumes;
- Greensborough Station:
  - Access across Grimshaw Street;
  - Car dependent area due to size, location and topography; and
  - Cultural shift required.

Recommendations for the area as per the Bicycle Strategy are as follows:

- · Greensborough:
  - Advocate for the provision of SCC cycling facilities through the town centre on Main Street (this could be facilitated by further speed reduction to 30km/h).
  - Increase bicycle parking availability within activity centre.
  - Provide dedicated bicycle connections across Grimshaw Street.
- · Greensborough Station:
  - Provide wayfinding signage from local bike routes to direct cyclists towards the station.
  - Provide river crossing across Plenty River between Railway Road and Poulter Avenue for cyclists / pedestrians noting that this may also assist with providing a safe connection for students to Montmorency secondary college and associated.

Background Review - Greensborough North-East Gateway Integrated Strategic Plan

# 11.0 Appendix B - Vision & Principles

### 11.1 Summaries

## 11.1.1 The Greenbook (Greensborough Principle Activity Centre Plan)

	Objectives	Relevance	Assessment
1	Improved liveability including safety, convenience, comfort and aesthetics	000	Any new development or public realm improvement should continue to promote vibrancy, safety, comfort and aesthetic values.
2	Increased opportunities for social interaction and focal points for the community.	000	Design responses should consider land use outcomes that enable more social interaction and social cohesiveness.
3	Protection of and contribution to the area's natural, historical and cultural heritage.	000	Design responses should embrace the existing topography, heritage and natural elements.
4	Improved accessibility of a wide range of services and facilities.	000	Sites within proximity to the station and bus interchange along Para Road are opportunistic for higher density development, to support a mix of land uses.
5	Good relationships to surrounding development, land uses and landscapes.	000	Any new development should complement existing and preferred future land uses and promote better integration with the wider activity centre.
6	Improved transport choice for all users.	000	Improve linkages between the town centre, station and surrounding open space and cycling networks to support sustainable transport choices.
7	Improved public health through good planning, through the creation of inherently healthy urban environments with good access to daylight, fresh air and views of greenery and distant vistas.	000	Urban design principles can be applied to new development to ensure good access to daylight fresh air and views of greenery and distant vistas.
8	Contributing to the economic effectiveness of the network of centres, providing wide community benefit.	000	Development in the heart of Greensborough should enhance the urban environment for residents, workers and visitors to visit, dwell and enjoy.
9	The promotion of urban form that minimises overall land and transport requirements.	000	Promote Infill development for the consolidation of uses and built form, within close proximity to existing active and public transport infrastructure.
10	Improved freight movement and business logistics	•00	The sites are centrally located in Greensborough Activity Centre and are not suited to freight movement and business logistics.
11	Encouragement of urban transport systems and user movement patterns that limit pollution from fossil fuels.	000	The transport system should consider an uptake in building density to support pedestrian movement and reduce car dependency.
12	Improve energy efficiency in building design, siting and layout.	000	Design responses should promote ESD design principles.

112

Greensborough North-East Gateway Integrated Strategic Plan - Background Review

	Principles	Relevance	Assessment
1	Sustainability	000	Promote sustainability in the design, construction and use of development. New development is encouraged in areas close to the station and bus interchange.
2	Innovative urban design	000	Increased building density is supported in locations with the greatest access to public transport. Ensure development reinforces the locally distinctive topography, features, characteristics and landscape of the centre.
3	Diversity	00•	Development should consider a diverse range of residential housing options and complement the existing uses of the area including entertainment, leisure, culture, community uses, office, retail and housing.
4	Ease of movement and connectivity	00•	Public realm improvements and transport network upgrades should consider pedestrian movement and improve the efficiency and accessibility of public transport systems.
5	Greener Greensborough	00•	Built form design responses and public realm improvements should consider greening measures as part of the response.
6	The Public Realm	00•	Public realm upgrades and overall design concepts should promote the civic role and function of Greensborough Activity Centre to accommodate the broader community.
7	An integrated Centre	000	Built form and public realm improvements should facilitate connectivity and accessibility in a way that is legible, safe and easy to navigate.

## 11.1.2 Local Planning Policy 37.08 - Activity Centre Zone (East Main Street Precinct)

	Objectives	Relevance	Assessment
1	To support a mixture of uses with active frontages such as food and drink, retail, civic and community facilities at pedestrian levels.	000	New development should support a diverse land use mix to facilitate street activation and create atmosphere.
2	To create a large public Town Square for public events, informal recreation and temporary events, displays and sale of goods.	0 • 0	Consideration should be given to the role, function and possible location of a 'Town Square'.
3	To create a Town Square comprising well- landscaped green spaces, equitable access, opportunities for meeting spaces and public art.	0 • 0	Consideration should be given to the role, function and possible location of a 'Town Square'.
4	To promote local arts and culture in public spaces	000	Increase opportunities for local art and culture in public spaces.
5	To ensure maximum sunlight access to the Town Square and other public spaces at all times of the year	000	Future developments should ensure sunlight access to public spaces at all times of the year.
6	To provide high quality civic facilities at the heart of the Greensborough Activity Centre, which contribute to the activation of the Town Square beyond normal business hours.	00•	Continue to provide high quality civic facilities that contribute to the activation of the Activity Centre and the broader night time economy.
7	To provide for retail, car parking and associated office and residential uses over multiple levels.	000	Development should continue to encourage a mix of land uses to facilitate activity throughout all times of the day.

	Objectives	Relevance	Assessment
8	To ensure any new retail uses integrate with and complement the existing retail uses in Main Street and west of Main Street.	00•	Any new development should complement the existing retail offering in Greensborough and diversify land use mix.
9	To provide uses along the pedestrian access to the Town Square that will assist in the activation of the Town Square and promote pedestrian movements to and from Main Street, and through the Railway Precinct including the transport interchange.	0•0	Continue to facilitate pedestrian movement within the Activity Centre, in particular to key strategic sites and public transport facilities.
10	To facilitate higher density residential and office development at upper levels, where appropriate.	000	Future development should consider higher density residential and office development in Greensborough Activity Centre, as deemed appropriate.
11	To ensure development positively contributes to the civic character and quality on the southern side of the Town Square.	•00	Future development and public realm improvements should seek to provide opportunities to enhance the valued civic character and functionality of the Activity Centre.
12	To achieve a quality redevelopment of the Key Development Site on the corner of Main Street and Para Road, commensurate with the site's prominence.	00•	This objective is not relevant to the study area.
13	To create convenient links to public transport services and safe pedestrian thoroughfares which encourage people to walk to the centre and use public transport rather than cars.	00•	Access to and from the subject sites must be considered as part of an overall improvement to access and mobility across the activity centre.

### 11.1.3 Greensborough Urban and Landscape Design Guidelines - Precincts 2, 5 and 6

	General Objectives	Relevance	Assessment
1	Integrate transit stops and interchanges into the design and layout of the activity centre, and locate them centrally.	0 • 0	Development should continue to integrate with transit stops and interchanges to encourage public transport activity.  Location of a future transport interchange should be considered as part of the overall transit network.
2	To design streets that comfortably and safely accommodate the pedestrian and cyclist.	000	Public realm improvements should seek to provide safe and accessible active transit options that enhance streetscape amenity.
3	To provide a focus for the local community and reinforce a local sense of place or identity.	000	Design responses should seek to reinforce a sense of place and identified valued character.
4	Ensure the scale and form of higher density housing in activity centres are appropriate.	000	Higher density development in the heart of the Greensborough Activity Centre should respond to existing and preferred future urban context.
5	To ensure higher density housing sensitively responds to the surrounding neighbourhoods.	000	Higher density development should consider sensitive residential interfaces and respond to preferred future precinct character.

	Precinct Objectives - Henry Street East	Relevance	Assessment
1	To facilitate the redevelopment of the precinct for a combination of retail, commercial and medium density residential development.	000	New development should complement existing land uses in Greensborough Activity Centre, through a combination of retail, commercial and medium density residential development.
2	To ensure new development is designed to sensitively respond to the residential areas to the south, protecting and maintaining existing amenity and character.	0 • 0	Any new development should respond to the surrounding residential areas, where necessary.
3	To ensure developments fronting Henry Street are adaptable and provide active frontages and maintain a pedestrian scale along the street.	000	Design responses along Henry Street should prioritise pedestrian activity and maintain a sense of human scale.
4	To provide opportunities for new connections through the precinct to Grimshaw Street and Main Street.	000	Future development and urban realmimprovements for the precinct should consider new connections to promote active transit within the Activity Centre.
5	To provide adequate car parking within the site to ensure no net loss.	000	Future developments should consider the provision and relocation of car parking at other sites throughout the Activity Centre, to ensure no overall net loss.
6	To improve access through the site via a potential new street running east-west.	0 • 0	Design responses for the precinct should consider new connections to enhance permeability.
7	To ensure any multi-decked car parking is adequately activated at the ground floor.	000	Ensure car parking arrangements do not detract from the pedestrian experience, where possible.

### 11.1.4 The Greensborough Transport Masterplan

	Objectives	Relevance	Assessment
1	Improve public transport including: a new integrated Greensborough Transport Interchange, improved bus routes, stop locations, frequency and services within and to Greensborough, duplication of the Hurstbridge rail line between Greensborough and Eltham, and a 10 minute rail service frequency to Greensborough.	00•	Consider location/s for a future integrated transport hub within the study are/broader Activity Centre and other transport network improvements to enhance accessibly and connectivity.
2	Manage through traffic to facilitate pedestrian, cycling, and public transport priority in the Greensborough Activity Centre.	000	Land use and development outcomes should encourage pedestrian, cycling and public transport activity, reducing reliance on private vehicles, where possible.
3	Improve pedestrian access within the Greensborough Activity Centre.	000	Design responses should promote a pedestrian friendly environment that attracts people for activity, improved uses and atmosphere.
4	Improve cycle access to and within the Greensborough Activity Centre.	000	Urban realm and streetscape improvements should provide cycling infrastructure to encourage active transport.

### 12.0 Appendix C- Planning Context

### 12.1 Planning Policy Framework

The Planning Policy Framework (PPF) provides a context for planning and decision making. It seeks to ensure that the objectives of planning are fostered through appropriate land use and development policies and practices which integrate relevant environmental, social and economic factors in the interests of net community benefit and sustainable development.

The following Clauses are of particular relevance.

- Clause 11 (Settlement) Clause 11 facilitates sustainable development
  that takes full advantage of existing settlement patterns and
  strategic planning for the use and development of land in and around
  activity centres. Relevant strategies include encouraging higher
  density housing in and around activity centres, giving clear direction
  on preferred locations for investment and building up activity centres
  as a focus for high-quality development, activity and living.
- Clause 15 (Built Environment and Heritage) Clause 15 aims to
  create urban environments that are functional and enjoyable and
  achieve building design outcomes that contribute positively to the
  local context and enhance the public realm. Relevant strategies
  include requiring development to: respond to the strategic and
  cultural context of its location, support public realm amenity, minimise
  the detrimental impact of development on neighbouring properties,
  protect and enhance valued landmarks and views, and respect existing
  neighbourhood character.
- Clause 16 (Housing) Clause 16 seeks to develop housing and mixed use development opportunities in locations with access to amenities. Strategies relevant to built form and the urban environment include identifying areas that offer opportunities for medium and high density

housing, providing certainty about the scale of growth by prescribing appropriate height and site coverage provisions, and creating mixed-use neighbourhoods at varying densities.

- Clause 17 (Economic Development) Clause 17 aims to provide for a strong and innovative economy. Relevant strategies include giving preference to locations in an activity centre for expansion of single use retail, commercial and recreational facilities, planning for an adequate supply of commercial land in appropriate locations and providing small scale shopping opportunities.
- Clause 18 (Transport) A key objective of Clause 18 is to create a
  safe and sustainable transport system by integrating land use and
  transport. This involves regulating new uses or development of land
  near an existing or proposed transport route to avoid detriment to
  and where possible enhance, the service and safety of that route.
  Further, policy ensures equitable access is provided to developments,
  taking advantage of all available modes of transport and to minimise
  adverse impacts on existing transport networks and the amenity of
  surrounding areas.
- Clause 19 (Infrastructure) Clause 19 seeks to ensure that the
  growth and redevelopment of settlements is planned in a manner
  that allows for the logical and efficient provision and maintenance of
  infrastructure. Relevant strategies include providing an integrated
  approach to the planning and engineering design of new subdivision
  and development, and integrating developments with infrastructure
  and services.

### 12.2 Local Planning Policy Framework

The Municipal Strategic Statement outlines a number of objectives and strategies relating to various land use and development themes.

The following Clauses are of relevance.

- Clause 21.03 (Cultural Heritage) Clause 21.03 seeks to support and conserve the sustainable use of heritage places and precincts. The objectives and strategies are implemented by applying the HO and DDO to sites where a heritage place needs to be protected.
- Clause 21.04 (Land Use) Clause 21.04 seeks to guide new dwellings
  to preferred locations by encouraging housing growth to locate close
  to activity centres. It aims to protect residential amenity, promote
  the development of large residential sites and to encourage the
  development of surplus land for residential purposes.
- Clause 21.06 (Built Environment) The key built environment issues are the provision of a safe, attractive and high quality built environment; and, poorly designed development that erodes the desired future neighbourhood character. Strategies to retain neighbourhood character include encouraging the development of larger sites and discouraging the subdivision of vacant land.
- Clause 21.07 (Transport and Infrastructure) Clause 21.07 aims
  to facilitate land use and development that will support sustainable
  transport. Relevant strategies include facilitating a mix of land uses
  and greater housing densities in locations that offer access to public
  transport. The policy seeks to discourage uses and development
  adjacent to arterial roads which would affect road capacity.

- Clause 21.08 (Local Places) Clause 21.08 identifies places of strategic significance in the municipality, including activity centres and employment precincts. Of relevance is the information relating to the Greensborough Principal Activity Centre (GPAC). The Clause characterises the GPAC through it's mix of retail and commercial spaces, including Greensborough Plaza, the shopping strip along Main Street and Grimshaw Street and commercial development at Flintoff Street. It positions the GPAC within the green setting of the Plenty River Valley and has a unique topography with views over the valley from several locations. Greensborough Activity Centre is well-placed to develop as a desirable urban centre and provide a range of residential, leisure, recreational, retail, health and well-being, and commercial opportunities. In addition, the Clause recognises that there is opportunity to expand the appeal to visitors and patrons from beyond Greensborough and the City of Banyule.
- Clause 22.02 (Residential Neighbourhood Character Policy) Clause 22.02 seeks to ensure that development complements the
  preferred future character. The Greensborough Principal Activity
  Centre falls within the Garden Suburban Precinct 1. The landscaping
  and vegetated character of sites zoned General Residential or
  Neighbourhood Residential in this Activity Centre are guided by this
  policy. The preferred future character of the built form on residential
  sites in this Activity Centre is guided by the Activity Centre Zone.
- Clause 22.04 (Non-Residential Use and Development in Residential Zones Policy) - Clause 22.04 aims to ensure that non-residential developments make a positive contribution to the appearance of the surrounding residential area by assessing proposals against criteria.

#### 12.3 Zones

The following zones are relevant to the study area:

- · Activity Centre Zone
- Road Zone Category 1
- Road Zone Category 2

The following zones are applicable to the Greensborough Activity Centre:

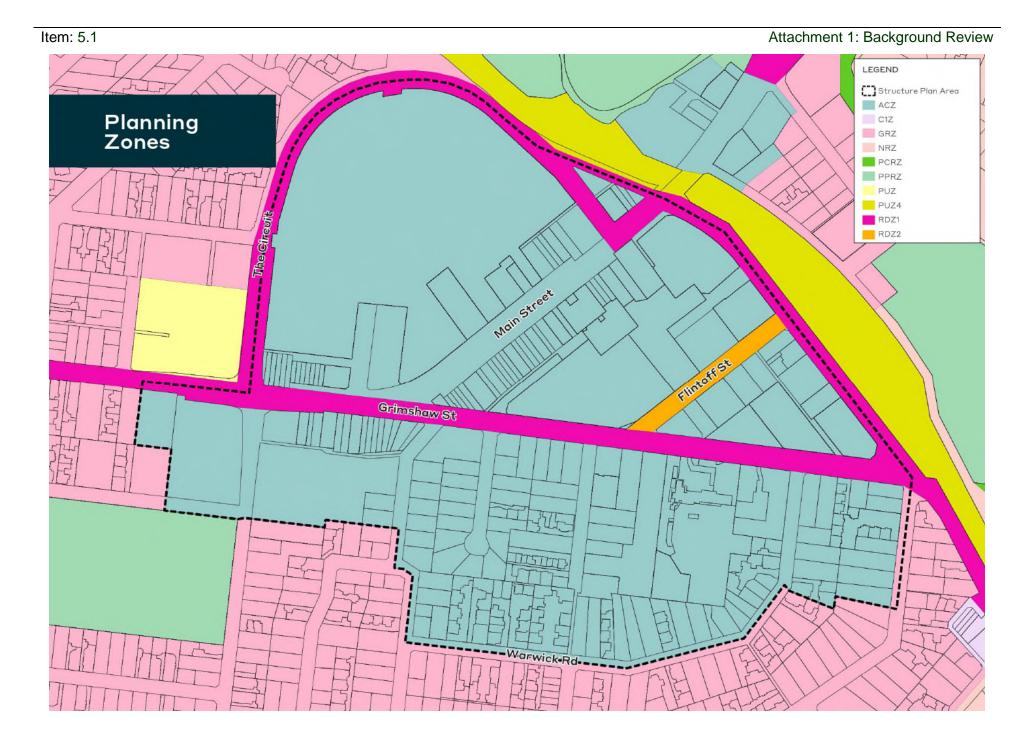
- General Residential Zone
- · Neighbourhood Residential Zone
- Public Conservation and Resource Zone
- Public Park and Recreation Zone
- Public Use Zone Service and Utility
- Public Use Zone Transport

The map on *page 122* outlines the distribution of zones across Greensborough Activity Centre.

The following table summarises the key provisions of the Activity Centre and surrounding residential zones:

Table 10 - Greensborough Activity Centre Zone

Zone	Precinct	Schedule (date introduced)	Schedule Height Limit
Activity Centre Zone (ACZ1)	Precinct 2 Henry Street East	1 (2019) Greensborough Activity Centre	Between 11 - 20 m depending on sub- precinct
	Precinct 3C East Main Street	1 (2019) Greensborough Activity Centre	73m within 6m of the Para Road frontage (preferred)
	Precinct		10m above the floor level of the Town Square (preferred)
			89m overall (preferred)



### 12.4 Overlays

The following overlays are relevant to the Greensborough Activity Centre. The following figures illustrate the distribution of overlays applied to the study area.

The table below highlights heritage places within the Greensborough Activity Centre.

Table 11 - Heritage Places

Overlay	Reference Number / Notes
Heritage Places	HO102, HO136, HO139 and HO140

# Legend Structure Plan Area DDO HO

#### 12.4.1 Built Form and Heritage

- Design and Development Overlay
- Heritage Overlay

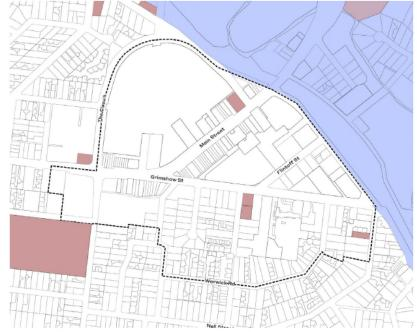


Figure 49 - Built Form and Heritage Overlays

Background Review - Greensborough North-East Gateway Integrated Strategic Plan

#### 12.4.2 Environment and Landscape

- Environmental Significance Overlay
- Vegetation Protection Overlay

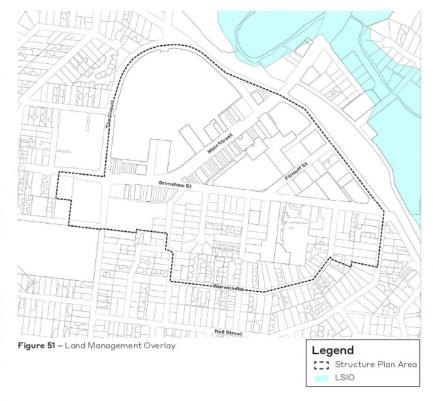


ESO

■ VPO

#### 12.4.3 Land Management

• Land Subject to Inundation Overlay



124

Greensborough North-East Gateway Integrated Strategic Plan - Background Review

#### 12.4.4 Other Overlays

- Development Contributions Plan Overlay
- Specific Controls Overlay
- Public Acquisition Overlay
- Special Building Overlay



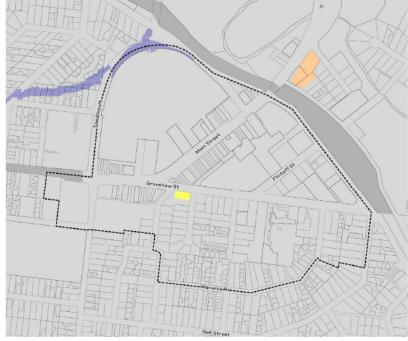


Figure 52 - Other Overlays

Background Review - Greensborough North-East Gateway Integrated Strategic Plan

#### Schedule 1 to Clause 37.08 Activity Centre Zone

Banyule Planning Scheme (2019)

Schedule 1 outlines the land use and development objectives to be achieved within the Greensborough Activity Centre as pictured below.

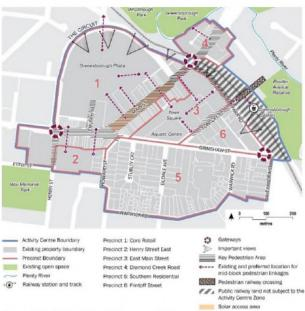


Figure 53 - Greensborough Framework Plan

#### Land Use

The Schedule seeks to ensure that the Activity Centre continues to thrive as a regional retail centre with a wide range of land uses. It promotes the civic role and function of the Centre and encourages a diverse range of accommodation uses.

#### **Built Environment**

The built environment should transform the Centre through unique, site specific and adaptable urban design. Opportunities for buildings that add visual interest and encourage high quality design should be maximised. The consolidation of land to create viable development sites is preferred.

Long term environmentally sustainable outcomes are encouraged through the incorporation of sustainability principles in the design, demolition and construction of new development. Buildings should provide passive surveillance of public areas and ensure the scale of development reflects the preferred building height. Distinctive built form outcomes are preferred on prominent corners, at gateways, key development sites and infill sites. Car parking structures should have minimal visual impact on the streetscape and adjoining public spaces.

#### Public Realm

The Schedule seeks to maintain and improve the provision and integration of public spaces, create attractive and accessible urban spaces and minimise visual clutter and obscured views.

#### Landscaping

The Schedule encourages a greener Greensborough through landscaped spaces and plazas. It seeks to ensure development is well landscaped and complements the landscaping of any adjoining public realm.

#### Transport and Access

Schedule 1 seeks to promote a safe, convenient and sustainable traffic and transport network. The design of parking and access areas is to be safe, practical and easily maintained. Car parking within the centre should facilitate its use for multiple purposes. Particularly important is the objective to improve the appearance and design of the station building and surrounds, including its connectivity within the activity centre and Main Street.

126

Greensborough North-East Gateway Integrated Strategic Plan - Background Review

#### Centre-wide provisions

- Applications for subdivision of existing sites that are not associated with a development proposal that supports the objectives of this Schedule are discouraged.
- Consolidation of land to facilitate the creation of viable development sites is encouraged.

#### Design and development

- Buildings with ground-level street frontages to Key Pedestrian Areas must present an active frontage with at least 80% of the street frontage incorporating clear glazing.
- Development adjacent to the Town Square, and new and existing Mid-block Pedestrian Linkages should provide active and interesting frontages.
- The siting and design of new development should be sensitive to and reinforce the distinctive topography and views to surrounding areas.
- New development adjacent to residential areas should step down to respect the height of neighbouring buildings and dwellings.
- Development at gateway locations and Key Development Sites should be high quality, distinctive and emphasise the importance of their corner location and act as a local landmark.
- Where appropriate, land should be consolidated to facilitate the creation of viable development sites.

#### Precinct 1 - Core Retail

#### **Precinct Objectives**

- To establish Main Street as an alternative type of experience to the Greensborough Plaza Shopping Mall and East Main Street precinct creating a dynamic precinct with day and night activities.
- To encourage active frontages along Main Street.

- To ensure that Main Street retains the character and characteristics of a main street retail strip with a high priority on pedestrian amenity.
- To facilitate commercial investment in the precinct through the development of shopfronts and tenancies on Grimshaw Street.
- To provide for the physical and functional integration of Main Street with the Greensborough Plaza to the northwest and use and development in Precinct 3 including the new Town Square.
- To improve and enhance the streetscape character and pedestrian amenity in Main Street.
- To maintain and encourage safe and easy pedestrian movement and improved linkages between Main Street to and from the West Main Street and East Main Street Precincts, the Plenty River Valley parkland and from the railway station to the top of Main Street.

#### Precinct Requirements for Sub-Precinct 1A - Main Street

- Preferred maximum building height = 11.5 metres within 8 metres of the Main Street frontage boundary and 18.5 metres elsewhere, excluding Key Development Sites.
- Preferred setback = 0 metre front and side setbacks.

#### Precinct Guidelines for Sub-Precinct 1A - Main Street

- Development in the Main Street should include retail, commercial and food and drink premises that are distinctive from the Greensborough Plaza Shopping Mall and East Main Street precinct.
- Development should ensure ongoing opportunities to access sunlight throughout winter, with wide footpaths and buildings that relate to the pedestrian scale.
- Development along Main Street and Grimshaw Street should be of a pedestrian scale and vertical articulation should be provided on building forms.

Background Review - Greensborough North-East Gateway Integrated Strategic Plan

#### Precinct 3 - East Main Street Precinct

#### **Precinct Objectives**

- To support a mix of uses with active frontages at pedestrian levels.
- To provide high quality civic facilities at the heart of the Greensborough Activity Centre, which contribute to the activation of the Town Square beyond normal business hours.
- To provide for retail, car parking and associated office and residential uses over multiple levels.
- To ensure any new retail uses integrate with and complement the existing retail uses in Main Street and west of Main Street.
- To provide uses along the pedestrian access to the Town Square that will activate and promote pedestrian movements to and from Main Street, and through the Railway Precinct including the transport interchange.
- To facilitate higher density residential and office development at upper levels, where appropriate.
- To ensure development positively contributes to the civic character and quality on the southern side of the Town Square.
- To achieve a quality redevelopment of the Key Development Site on the corner of Main Street and Para Road, commensurate with the site's prominence.
- To create convenient links to public transport services and safe pedestrian thoroughfares which encourage people to walk to the centre and use public transport rather than cars.

#### **Precinct Requirements**

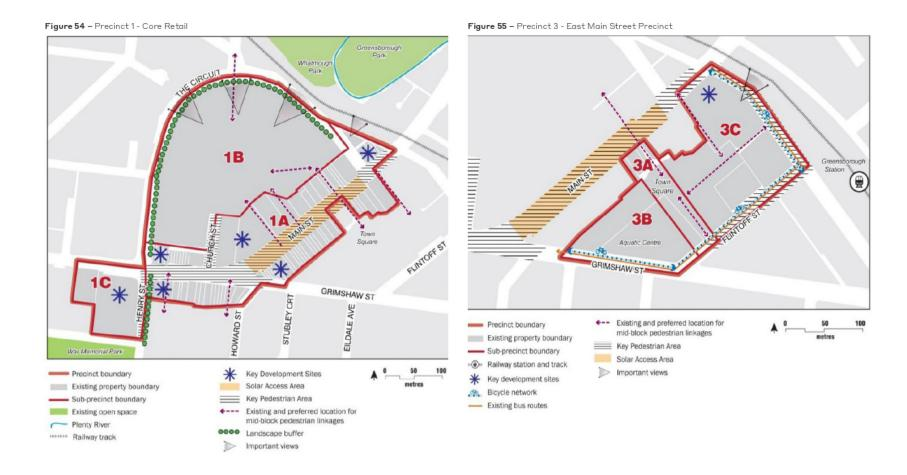
- Sub-Precinct 3A: No maximum building height or setback specified.
- Sub-Precinct 3B: No maximum building height or setback specified.
- <u>Sub-Precinct 3C:</u> The preferred maximum building height is 73 metres within 6 metres of the Para Road frontage, 10 metres above the floor level of the Town Square and 89 metres overall. The preferred setback is 0 metres from all road frontages.

#### **Precinct Guidelines**

- High levels of integration between built form and landscapes should be achieved through the use of terraces, balconies and roof gardens.
- Development on the southern side of the Town Square should contribute to the civic character through the quality of the built form.
- Landscape treatments of public thoroughfares should be cohesive with the appearance of landscape treatments along Main Street.
- Buildings should provide an articulated street edge, through small recesses, projections, building materials, windows and verandahs along the Para Road and Flintoff Street frontages.
- The design of the Aquatic Centre car park should incorporate features that will allow opportunities for adaptive re-use, such as commercial and residential uses, in the future.
- The development on the corner of Main Street and Para Road should include a podium base which reinforces the Main Street built form frontage and key development site status of this location. Upper level space should be accommodated within a smaller envelope set back from the Main Street frontage.
- Development of the site on the corner of Main Street and Para Road should reflect the prominence and visibility of the site through the design of high quality architecture.
- A direct visual and physical connection should be made between new buildings and adjacent streetscapes to provide passive surveillance opportunities.
- Pedestrian linkages between car parking, retail areas, the Town Square and Greensborough Walk, Main Street, Greensborough Plaza and the Railway Station should be provided.

128

Greensborough North-East Gateway Integrated Strategic Plan - Background Review



Background Review - Greensborough North-East Gateway Integrated Strategic Plan

129

### 13.0 Appendix D - Policy & Statutory Context

### 13.1 Summaries

#### 13.1.1 Activity Centre

Document Name	State/Regional/Local	Year of Release	Snapshot Summary
Plan Melbourne	State	2017	A key priority for the State is planning for activity centres, including increased residential densities and the provision of facilities and services at Major Activity Centres (including Greensborough).
The Greenbook - Greensborough Principal Activity Centre Plan	Local	2006	The Plan supports an integrated approach to activity centre planning, which incorporates retail, commercial and residential uses. Future development of Greensborough Activity Centre is geared towards expanding the appeal to visitors and patrons from beyond the local area.
			The study area is located in East Main Precinct of Greensborough Activity Centre. A key priority for this precinct is the development of a new town square. The Precinct also provides opportunities to develop an integrated, mixed use city block that encourages pedestrian movement between Main Street and Greensborough Railway Station.
Greensborough Activity Centre - Urban and Landscape Design	Local	2015	The development of Greensborough Activity Centre should achieve three high order aims:
Guidelines for Precincts 2, 5 and 6	es for Precincts 2, 5 and 6		Support higher density, mixed use and transit oriented development.
			Respond to extraordinary natural attributes and visual linkages.
			Maximise landscape opportunities.
			The Plan supports the diversity of complementary uses to establish a high quality and accessible place. Planning for individual precincts in Greensborough should seek to capitalise on local assets and advantages which currently exist.

### 13.1.2 Transport

Document Name	State/Regional/Local	Year of Release	Snapshot Summary
Banyule Integrated Transport Plan	Regional	2015	The Plan highlights the interplay between transportation and land use. Integration between land use and transport decisions can help achieve sustainable travel behaviour.
			There is a greater emphasis on active transportation (walking, cycling and public transport) to reduce automobile dependency.
Greensborough Activity Centre Transport Masterplan	Local	2015	Promotes investment in transport infrastructure at Greensborough Activity Centre, to establish the precinct as a major public transport hub for the northeast region.
			Actions proposed in the study area mostly consist of road upgrades and intersection improvements to facilitate pedestrian, cycle and bus movement.
Banyule Walking Strategy	Regional	2018	Address key barriers to walking in Banyule, in particular the steep topography, physical barriers such as the railway line, wide streets and streets with high traffic volumes.
			Invest in infrastructure to make walking more safer, attractive and accessible, particularly in activity centres.

#### 13.1.3 Public Realm

Document Name	State/Regional/Local	Year of Release	Snapshot Summary
Banyule Public Open Space Plan	Regional/Local	2016	Greensborough has sufficient public open space to service the current population.
			Higher density development in Greensborough Activity Centre will support population growth and generate demand for public open space proximal to where people are living.
			Facilitate access to local public open space by investing in public infrastructure, such as footpaths, cycle lanes and bicycle parking.

#### 13.1.4 Environment

Document Name	State/Regional/Local	Year of Release	Snapshot Summary
Urban Forest Strategic Plan	Regional	2014	Urban forest consists of trees, both planted and naturally occurring within streets, parks, sports reserves, private property, along railway verges and waterways. Urban forest provides economic, environmental, social, health and ecological benefits to residents.
Draft Environmental Stewardship Plan	Regional	2019	Focuses on the management and protection of the natural environment, which is recognised as a key asset in Banyule.
			High level strategic directions focused on responding to climate change, water conservation and stormwater management, waste generation and proactive environmental management.

#### 13.1.5 Arts & Culture

Document Name	State/Regional/Local	Year of Release	Snapshot Summary
Banyule Arts & Culture Strategic Plan	Regional	2017	Banyule is recognised as a having a rich cultural heritage and a dynamic artistic and cultural community.
			The Strategy focuses on strengthening the arts and cultural sector by establishing dedicated cultural spaces and providing opportunities to integrate with planning for activity centres. Importantly, development in the study area could facilitate the delivery of arts and cultural events in Greensborough given it's central location in the Activity Centre.
Banyule Recreation Plan	Regional	2017	The Plan recognises the importance of recreation and leisure opportunities to the community. Participation in recreation is beneficial for health and wellbeing, social cohesion, economic growth and livability.
			Greensborough provides a range of community leisure facilities, including WaterMarc, a synthetic athletics track, playing fields, tennis and bowling clubs and shared trails. Consideration for changing demographics and shift in cultural attitudes will help guide the provision of facilities in Banyule.

### 13.1.6 Community

Document Name	State/Regional/Local	Year of Release	Snapshot Summary
Banyule Council Plan	Regional	2017	The key objectives outlined by Council are:  Strong, Healthy and Inclusive Communities  Environmental Sustainability  Great Places and Spaces  Efficiency and Good Governance  Engagement and Advocacy
Banyule Economic Development Plan	Regional	2015	Strengths of the Banyule economy include a significant business base, vibrant activity centres, strong entrepreneurial culture and a regionally significant health sector. Greensborough's strengths are a strong retail centre, road/rail access and service-based activity, such as health and education.
			Key issues for progressing economic development in Banyule include a declining manufacturing base, slowing retail growth and rising unemployment. These issues are slowing economic development in Greensborough.
			Opportunities for the town's economic development include a more diversified employment base, greater uses for industrial sites, increases to commercial floor space, explore the role of tourism and visitation and opportunities for social enterprise.
Banyule Public Toilet Strategy	Regional	2017	Public toilets are one aspect of community infrastructure that contribute to the enjoyment and amenity of Banyule.
			The provision of public toilets facilitate walkable, accessible and safer public places and spaces.
			The Strategy recognises the need for public toilets in areas of high public activity. Key locations include commercial areas, civic buildings, regional and significant neighbourhood parks, regional trails and sporting hubs.
Banyule Disability Plan	Regional	2017	The Plan seeks to ensure residents with a disability have opportunities to partake in community life.
			There is a strong focus on changes to the physical environment to improve access for people with a disability. More specifically, the Plan calls for better access into private buildings, public transport and event spaces.

Prepared by:





Movement Place Consulting

### 4.0 Vision & Principles

#### 4.1 Vision

The Greensborough Integrated Plan presents an opportunity to present a long-term vision for the study area to guide better development outcomes and improved public realm design, utilising significant Councilowned sites within the Activity Centre. The vision is a working draft that is intended to be tested further with the community and key stakeholders. It is informed by an analysis of vision and principles in existing strategies (see Appendix B) and will undergo further community testing.

This vision aims to guide the detailed strategies and actions for the Plan and is based on a consolidated set of principles, as shown on the following pages.

Enhanced permeability and built form design within the civic core of Greensborough drive the development of an integrated and people-focused centre. Quality public realm and landscaping contribute to an overall sense of identity and provide important pedestrian linkages between precincts, to contribute to a cohesive centre.

People move easily between the Poulter Reserve/ Plenty River trail, the proposed train station and the Main Street retail core, through activated public spaces and a 'green spine' along the rear of Main Street shops where they also gather and recreate.

Higher density-built form offer opportunities for increased service provision and a diversity of activity that is accessible to all.

Background Review - Greensborough North-East Gateway Integrated Strategic Plan



### 4.2 Principles & Objectives

#### Place & Identity

### Create a new 'heart' for Greensborough that is a vibrant civic space with urban environments that promote a sense of place.

- Create a strong sense of civic identity through the development of 7 and 15-17 Flintoff Street, with urban realm improvements that respond to the steep topography of this precinct, including its interface with shops on Main Street.
- Provide a human scale streetscape interface along key pedestrian routes, including Flintoff and at the rear of Main Street shops, to encourage increased active movement from Main Street to the train station.
- Visually link the Greensborough station, Main Street and abutting streetscapes, through a major pedestrian and public open space connector at the rear of Main Street shops.
- Promote Greensborough Walk and pedestrian routes through the inclusion of local artinstallations and active uses that encourage kerb side dining.

#### **Connection & Integration**

### Integrate all built form, public spaces and pedestrian connections through creative design and improved activation.

- Enhance streetscape amenity along Para Road, Flintoff Street and at the rear of Main Street shops by:
  - Incorporating passive and formal wayfinding.
  - Consistent landscaping and canopy tree provision.
  - Activated front facades, that improve passive surveillance for safety and amenity.
  - Urban realmenhancements that carefully consider the topography and improve pedestrian amenity and ease of movement.
- Create a new and significant pedestrian and open space connection along the rear of Main Street by:
  - Re-prioritising vehicle movement and pedestrian right-of-way, to create a pedestrianised thoroughfare, partly closed to vehicles.
  - Ensuring any new development has dual frontage, with activated facades to the rear.
  - Encourage uses that spill-out into the shared space.
  - Create clear and direct access from this space to Greensborough walk and the station.
- Encourage fine grain movement through development sites, including pedestrian links through 7 Flintoff Street and as necessary through 15-17 Flintoff Street, to allow for improved connectivity from Greensborough Walk through to the station.
- Ensure all pedestrian connections and spaces are safe, well-lit, provide passive surveillance and are activated through a diversity of uses.

#### Accessibility

Character and Design

### Improve access to transport options, and in particular improved walking and cycling links.

- Create safe, direct, and visually engaging access for pedestrians and cyclists from Main Street (south) to the train station, via the rear of Main Street.
- Provide improved public realm interventions and community infrastructure along Para Road and Flintoff Street, as well along new pedestrian connections.
- Provide direct access to and from transport/bus interchanges, with the train station and retail core, that promotes safety for users and clear crossing points.
- Utilise innovative design and landscaping to carefully consider topographical constraints at the rear of Main Street, to provide accessibility for all.
- Ensure all new pedestrian links through 7 Flintoff and 15-17 Flintoff sites are designed to provide access for all.
- Improve linkages through Greensborough Station to the Activity
  Centre and with Poulter Avenue Reserve through active and passive
  wayfinding and prioritisation of pedestrian movement to and from the
  station.
- Facilitate movement through Greensborough Walk as a major pedestrian thoroughfare to key destinations in Greensborough Activity Centre.


### Enhance the streetscape character through excellence in urban and built form design.

- Achieve high quality design outcomes along Flintoff Street and Para Road, that aligns with the areas strategic prominence, to encourage a 'preferred' character for the Activity Centre. To be used as a precedent for future development proposals.
- Enhance the 'green' character of the precinct with development
  that incorporates streetscape planting and landscaping in the
  private domain. Setbacks should be provided along Flintoff Street
  that respond to the adjacent residential context, with space for tree
  retention and planting of new large canopy trees.
- Utilise any development opportunity to promote sustainability and ESD principles in the design of new buildings and streetscapes, that will encourage growth and change on other sites.
- Design buildings to provide natural surveillance opportunities of public spaces (using CPTED principles) in both the public and private domain to increase safety and comfort for the community.
- Retain Greensborough's significant landscape character by contributing to the overall tree canopy cover and ensuring key viewlines are uninterrupted.

#### Adaptability

Promote a resilient and adaptable activity centre through a diversity of activities and spaces.

- Use Council-owned development sites to set a clear precedence for high-quality and adaptable/mixed-use building designs.
- Promote an economically feasible and efficient use of Council owned sites, that aim to provide a level of community benefit.
- Ensure any interim uses or built form within Council owned sites are future proofed to allow for future higher order outcomes.
- Encourage a diversity of land uses along Flintoff Street, Para Road and at the rear of Main Street that seek to promote vitality and extend the hours of activity and use of Activity Centre infrastructure.
- Where practicable, encourage the provision of housing diversity on Council owned sites, including social and/or affordable housing.
- Development of Council owned sites should be designed to allow for short and long term opportunities for street activation and public realm integration.



Planning Panels Victoria

Banyule Planning Scheme Amendment C107bany Treetop Adventure Park, Yarra Flats Park, Ivanhoe East

**Panel Report** 

Planning and Environment Act 1987

19 August 2021



#### Item: 5.2 Attachment 1: Banyule Planning Scheme Amendment C107 Planning Panel Report, 19 August 2021

#### How will this report be used?

This is a brief description of how this report will be used for the benefit of people unfamiliar with the planning system. If you have concerns about a specific issue you should seek independent advice.

The planning authority must consider this report before deciding whether or not to adopt the Amendment. [section 27(1) of the *Planning and Environment Act 1987* (the PE Act)]

For the Amendment to proceed, it must be adopted by the planning authority and then sent to the Minister for Planning for approval.

The planning authority is not obliged to follow the recommendations of the Panel, but it must give its reasons if it does not follow the recommendations. [section 31 (1) of the PE Act, and section 9 of the *Planning and Environment Regulations 2015*]

If approved by the Minister for Planning a formal change will be made to the planning scheme. Notice of approval of the Amendment will be published in the Government Gazette. [section 37 of the PE Act]

Planning and Environment Act 1987

Panel Report pursuant to section 25 of the PE Act

BBanyule Planning Scheme Amendment C107bany

19 August 2021

Tim Hellsten, Chair

Elissa Bell, Member

Planning Panels Victoria

### **Contents**

			Page
1	Intro	duction	1
	1.1	The Amendment	1
	1.2	Background	4
	1.3	Summary of issues raised in submissions	
	1.4	Procedural issues	6
	1.5	The Panel's approach	11
	1.6	Limitations	11
2	Planr	ning context	13
	2.1	Planning policy framework	13
	2.2	Planning scheme provisions	15
	2.3	Bushfire	17
	2.4	Plan Melbourne	18
	2.5	Yarra River Protection (Wilip-gin Birrarung murron) Act 2017	18
	2.6	Yarra Strategic Plan	19
	2.7	Yarra River Bulleen Precinct Land Use Framework Plan	21
	2.8	Yarra Valley Parklands Management Plan, November 2008	22
	2.9	Middle Yarra River Concept Plan	22
	2.10	Middle Yarra River Corridor Study	23
		Other strategies	
	2.12	Ministerial Directions	26
3	Strat	egic justification	27
	3.1	The issues	27
	3.2	Background	27
	3.3	Use of public land	28
	3.4	Planning framework	
	3.5	Public Conservation and Recreation Zone	32
	3.6	Application of the SCO	33
	3.7	Yarra River Protection Act and Yarra Strategic Plan	34
	3.8	Draft Bulleen Land Use Framework Plan	36
	3.9	Conclusions	37
4	Cultu	ıral heritage	38
	4.1	Aboriginal cultural heritage	38
	4.2	Historic heritage values	46
5	Ecolo	ogical values	49
	5.1	Background	49
	5.2	Vegetation impacts	
	5.3	Trees	
	5.4	Habitat impacts	62
	5.5	Wetland impacts	
	5.6	Ecological value	68

Page i of x

## Item: 5.2 Attachment 1: Banyule Planning Scheme Amendment C107 Planning Panel Report, 19 August 2021

Banyule Planning Scheme Amendment C107bany | Panel Report | 19 August 2021

6 Tra	- <b>ff</b> : -	and necking	70
		and parking	
		ssues	
7.1 7.2		xtent of the SCO	
7.3		gnagelooding and drainage	
7.4		ublic safety	
7.5		menity and landscape character	
7.6	5 T	he roles of Parks Victoria and Council	86
8 Fo	rm a	nd content of the Incorporated Document	88
Append	ix A	Submitters to Amendment	
Append	ix B	Parties to the Panel Hearing	
Append	ix C	Document list	
Append	ix D	Panel preferred version of the Incorporated Document	
List of	Tab	les	
			Page
Table 1	С	hronology of events	5
Table 2	S	ummary of native vegetation removal calculations	52
Table 3	Α	ssessment of environmental net gain	70
Table 4	Р	roposed signage	76
List of	Figu	ıres	
			Page
Figure 1	S	ubject land	2
Figure 2	E	xamples of Ecoline rope courses	3
Figure 3	Α	mended course and site layout	9
Figure 4	Υ	arra Flats Park, Revised Concept Plan 2013	24

Page ii of x

#### Glossary and abbreviations

2013 Concept Plan Yarra Flats Park, Revised Concept Plan 2013, Parks

Victoria

2021 Flora and fauna

assessment

Flora and fauna assessment, Native vegetation impact assessment and land management plan, Yarra Flats
Treetop Adventure Park, Ivanhoe East (Practical ecology,

June 2021)

AH Act Aboriginal Heritage Act 2006

Amendment Banyule Planning Scheme Amendment C107bany

AS Australian Standards

Bulleen LUFP Draft Yarra River – Bulleen Precinct Land Use Framework

Plan, DELWP 2020

CHMP Cultural Heritage Management Plan

Council Banyule City Council

CVS Bulleen-Banyule Flats Cultural Values Study Overview

Document, Wurundjeri Woi wurrung Cultural Heritage

Aboriginal Corporation and DELWP, 2020

DELWP Department of Environment, Land, Water and Planning

ESO Environmental Significance Overlay

EVC Ecological Vegetation Class

Exhibited Flora and fauna

assessment

Flora and Fauna Assessment, Native Vegetation Impact Assessment and Land Management Plan, Yarra Flats Treetop Adventure Park, Ivanhoe East (Practical Ecology,

December 2018)

FMP Fauna Management Plan

Incorporated Document Treetop Adventure Park, 340-680 The Boulevard,

Ivanhoe East September 2020

LSIO Land Subject to Inundation Overlay

March Addendum Addendum to the Flora and fauna assessment, native

vegetation impact assessment and land management plan, Yarra Flats Treetop Adventure Park, Ivanhoe East

Report (24 March 2021)

NELP North East Link Project

OMP Operational management practices
PCRZ Public Conservation and Resource Zone

Proponent Ecoline Pty Ltd

Page iii of x

#### Item: 5.2 Attachment 1: Banyule Planning Scheme Amendment C107 Planning Panel Report, 19 August 2021

Banyule Planning Scheme Amendment C107bany  $\mid$  Panel Report  $\mid$  19 August 2021

RCSH Riverland Conservation Society of Heidelberg Inc

SCO Specific Controls Overlay

SLO Significant Landscape Overlay

the PE Act Planning and Environment Act 1987

the YRP Act Yarra River Protection (Wilip-gin Birrarung murron) Act

2017

TMPP Tree Management and Protection Plan

TPZ Tree Protection Zone

VTA Visual Tree Assessment

Wurundjeri Woi wurrung Wurundjeri Woi wurrung Cultural Heritage Aboriginal

CHAC Corporation

YPPA Yarra Precinct Protection Association

YSP Yarra Strategic Plan

Page iv of x

### Overview

Amendment summary		
The Amendment	Banyule Planning Scheme Amendment C107bany	
Common name	Treetop Adventure Park, Yarra Flats Park, Ivanhoe East	
Brief description	Apply the Specific Controls Overlay (Schedule 13) to the subject land and amend the schedules to Clause 45.12 Specific Controls Overlay and Clause 72.04 Incorporated Documents to include reference to the 'Treetop Adventure Park, 340-680 The Boulevard, Ivanhoe East September 2020' Incorporated Document	
Subject land	340-680 The Boulevard, Ivanhoe East	
The Proponent	Ecoline Pty Ltd	
Planning Authority	Banyule City Council	
Authorisation	31 August 2020 conditional	
Exhibition	29 October – 7 December 2020	
Submissions	Number of submissions: 217 Opposed: 203 (including 8 providing conditional support only)  See Appendix A	

Panel process	
The Panel	Tim Hellsten (Chair), Elissa Bell
Directions Hearing	10 May 2021 by videoconference
Panel Hearing	5, 6, 7, 8 and 9 July 2021 by videoconference
Site inspections	Unaccompanied, 3 May 2021
Parties to the Hearing	See Appendix B
Citation	Banyule PSA C107bany [2021] PPV
Date of this report	19 August 2021

Page v of x

#### **Executive summary**

Banyule Planning Scheme Amendment C107bany (the Amendment) seeks to apply the Specific Controls Overlay (SCO) to the north-eastern corner of Yarra Flats Park, Ivanhoe East to facilitate the use and development of the land, which is zoned Public Conservation and Resource Zone (PCRZ), for an outdoor recreation facility (treetop adventure park), removal of native vegetation and display of advertising signage generally in accordance with the document titled Treetop Adventure Park, 340-680 The Boulevard, Ivanhoe East September 2020' (Incorporated Document).

The Proponent for the Amendment is Ecoline Pty Ltd which operates similar ropes and wire courses in Victoria (Glen Harrow Park, Belgrave) and interstate. The Amendment was sought because the use is likely prohibited as it is not conducted by or on behalf of a public land manager (Parks Victoria in this instance). The subject land was one of five sites across Victoria identified in a Parks Victoria Expression of Interest process for the operation of a tree based eco adventure facility and was also identified in the *Yarra Flats Park Revised Concept Plan 2013*.

The area to be used for the adventure course is located at the eastern end of an existing access road and carpark area and adjoining a bend in the Yarra River, south of Banksia Street. The flood prone site's features include well established river red gums and the Banksia Billabong. Annulus Billabong is located to the south of the site. Walking tracks extend through and around the site. The area is part of a wider area identified for its Aboriginal cultural values to the Wurundjeri Woi wurrung people and its post-contact heritage, aesthetic and social values including its associations with the Heidelberg School of Artists.

203 submissions opposed the Amendment. Key issues raised included:

- lack of strategic justification
- consistency with the PCRZ and Overlays that apply to the site
- consistency with the objectives and principles of the Yarra River Protection (Wilip-gin Birrarung murron) Act 2017 (the YRP Act) and draft Yarra Strategic Plan (YSP) and the draft Yarra River – Bulleen Precinct Land Use Framework Plan (Bulleen LUFP)
- the private commercial use and alienation of public land
- impacts on the landscape, native vegetation, billabongs and habitat values
- Aboriginal cultural heritage
- · traffic and parking
- · flooding and drainage
- public safety
- extent of the SCO
- process issues including the responsibilities of Parks Victoria and Council and level of consultation and notice.

At the Hearing the Panel received detailed, well presented and articulate submissions from Council, the Proponent and submitters as well as extensive evidence on ecology including fauna and flora, soils and arboriculture in addition to town planning and traffic evidence. These provided the Panel with a clearer picture of the proposal, the issues and potential impacts.

While not unimportant, the Panel considers that the issues of traffic and parking, signage, amenity, flooding and drainage and safety to be secondary issues capable of management through the Incorporated Document. For the Panel, the more determinative issues are the level of

_	0.50	 of	v

consideration given to Aboriginal cultural heritage and the ecological impacts of the proposal, particularly in the context of the more recent YRP Act, draft YSP and the draft Bulleen LUFP.

#### Strategic justification

The Panel concludes that the proposed use and development is an appropriate one on public land and is broadly consistent with its reservation status and location within the PCRZ.

Having regard to the Yarra River protection principles, the Panel considers there are two threshold issues which need to be resolved prior to the adoption of the Amendment. These issues are:

- the current lack of partnership with the Traditional Owners and the appropriate consideration of potential cultural heritage impacts
- the provision of offsets consistent with Clause 52.17 of the Planning Scheme.

Provided these matters are resolved, the Panel considers the Amendment to be appropriate, having regard to the Yarra River protection principles, the YRP Act and the draft YSP.

The application of the SCO is an appropriate approach and ensures that the underlying zoning and public land status of the land remains.

The Amendment is supported by, and implements, the relevant sections of the Planning Policy Framework and is strategically justified subject to addressing a range of potential impacts including on cultural heritage and ecology.

#### **Cultural heritage**

The Panel considers the approach to cultural heritage to date has been unsatisfactory. A due diligence approach to cultural heritage is not consistent with processes set up under the Aboriginal Heritage Act 2006. In this case it has resulted in the undesirable outcome of the potential impact on cultural heritage being unknown and a failure to appropriately consult with the Registered Aboriginal Party the Wurundjeri Woi wurrung Cultural Heritage Aboriginal Corporation (Wurundjeri Woi wurrung CHAC) on their cultural heritage. The submission of the Wurundjeri Woi wurrung CHAC and a Cultural Values Study indicates the importance of this area has not been adequately addressed.

Further, despite best efforts, the proposal has not been developed with the partnership and representation of the Traditional Owners that is anticipated by the Yarra River protection principles. This is a missed opportunity for a partnership approach in the management of the subject land.

It is imperative that Parks Victoria, Council and the Proponent initiate discussions with the Wurundjeri Woi wurrung CHAC to clarify the nature and extent of the significance of this area and to determine if a suitable outcome can be achieved which respect to culture and country, and to realise potential opportunities for the Wurundjeri Woi wurrung from this proposal. Considering the stated role of DELWP in implementing the outcomes of the Cultural Values Study, it is considered they should be involved as well. If discussions indicate mutual support for proceeding, and a Cultural Heritage Management Plan (CHMP) is considered a suitable next step, then it should be approved prior to the adoption of the Amendment and Council should only adopt the Amendment if it is consistent with the approved CHMP.

	Page vii of

#### **Ecological impacts**

The proposal will result in a small amount of native vegetation being destroyed, lopped or removed (calculated loss of 0.414 hectares). The Panel notes no trees will be removed. This native vegetation has been appropriately assessed consistent with the relevant guidelines.

The Panel does not consider the relevant Incorporated Document adequately addresses the requirement for an offset statement. It is unknown if or where offsets can be achieved although there is a level of comfort that they will be feasible to achieve. Considering that the Incorporated Document will switch off other planning controls it is important this issue is resolved prior to adoption of the Amendment. Consistent with the approach for a permit, the Panel considers the Incorporated Document should include a condition specifying the offsets to be provided and preventing any native vegetation removal until evidence of secured offsets is provided.

The Panel considers the potential impacts on trees, fauna and habitat to be minor in nature. There is the potential for the proposal to reduce the potential habitat benefits from Melbourne Water's planned wetland works, however this is not something the Panel can conclude based on the evidence before it.

Having regard to the environment protection principle under the YRP Act, the Panel does not consider the proposal will achieve a net gain for the environment. The Panel does not consider the current legislative framework establishes a test for this such that it is a threshold issue. The Panel has however considered how the potential impacts can be mitigated as much as possible through its recommendations and considers the likely impact to be minor.

#### Traffic and parking

Based on the traffic evidence, the Panel considers that the proposal will have negligible impact on traffic activity, the traffic network, or the availability of carparking for other users or future activities. The Incorporated Document should be amended to provide greater direction for the provision and management of car, bus and bicycle parking.

#### Other issues

In relation to the other issues raised in submissions the Panel concludes:

- The extent of the SCO is appropriate, but the Incorporated Document should be amended as proposed by Council to clarify its application to the Treetop Activity Area.
- The Incorporated Document through the Preliminary Signage Strategy provides for an
  appropriate signage outcome but the signage strategy should be updated to finalise
  signage details including location and how signage will be managed within TPZs with the
  Incorporated Document updated to refer to the final version of the strategy.
- The Amendment and Incorporated Document (as amended) appropriately responds to
  the impacts of flooding and stormwater drainage although further discussions are
  required with Melbourne Water to refine conditions regarding flooding and to establish a
  trigger point for closure of the operation during flood events.
- The Incorporated Document (as amended) provides appropriate mechanisms to respond to safety issues.
- The proposal will not result in a significant negative impact on the amenity of the park and adjoining areas for its users and local residents.
- Council and Parks Victoria have appropriately discharged their responsibilities as planning authority and public land manager in regards this Amendment.

Page	viii	of x

• Appropriate notice of the Amendment was given.

#### **Incorporated Document**

During the Hearing the Council provided a Final Incorporated Document for the Panel's consideration<sup>1</sup>. The Proponent provided its own version based on Council's version.<sup>2</sup> Two submitters provided comments and suggestions based on Council's final changes on a 'without prejudice' basis. Their efforts in doing this were appreciated by the Panel and assisted it in its considerations of the document. The Panel has included a Panel preferred version of the Incorporated Document in this Report (Appendix D) which includes a number of changes to respond to particular submissions, the evidence of Mr Glossop and Mr Patrick as well as other more general corrections and suggested improvements. The Panel preferred version has used Council's Final Incorporated document as its basis.

#### Recommendations

Based on the reasons set out in this Report, the Panel recommends that Banyule Banyule Planning Scheme Amendment C107bany be adopted as exhibited subject to the following:

- Before adopting the Amendment, Council facilitates discussions between itself, Parks Victoria, the Proponent, the Department of Environment, Land, Water and Planning and the Wurundjeri Woi wurrung Cultural Heritage Aboriginal Corporation to determine whether an appropriate outcome can be achieved for the site through a Cultural Heritage Management Plan process.
- Amend the Treetop Adventure Park 340-360 The Boulevard, Ivanhoe East September 2020 Incorporated Document, as shown in the Panel preferred version in Appendix D, and in addition:
  - Include a condition regarding the closure of the adventure course under particular flood conditions, to be drafted in consultation with Melbourne Water.
  - Amend the Melbourne Water conditions following further discussions with Melbourne Water to review and clarify proposed conditions including those relating to earthworks, fencing and stairs.
- Amend the Preliminary Signage Strategy TreeTop at Yarra Flats by Treetops, June 2017 Incorporated Plan to:
  - Confirm the number, dimensions and locations of all signs including details of supporting posts.
  - b) Identify how signage will be managed within Tree Protection Zone areas.
- Amend the Flora and Fauna Assessment, Native Vegetation Impact Assessment and Land Management Plan, Yarra Flats TreeTop Adventure Park, Ivanhoe East (Practical Ecology, June 2021) to:
  - a) Provide a detailed offset statement that addresses Application Requirement 9 of the Guidelines for the removal, destruction and lopping of native vegetation (DELWP, 2017a), in consultation with DELWP and to the satisfaction of the Responsible Authority.

1	Document	164

<sup>2</sup> Document 185

Page ix of x

Item: 5.2	Attachment 1: Banyule Planning Scheme Amendment C107 Planning Panel Report, 19 August 2021
	Banyule Planning Scheme Amendment C107bany   Panel Report   19 August 2021
	<ul> <li>Detail the intent, role and design of the proposed Fauna Management Plan consistent with Mr Kern's evidence.</li> </ul>
	<ol> <li>Amend the Schedule to Clause 72.04 to include the amended date of the final Treetop Adventure Park Incorporated Document.</li> </ol>

# 1 Introduction

## 1.1 The Amendment

#### (i) Amendment description

Banyule Planning Scheme Amendment C107bany (the Amendment) proposes to apply the SCO to land in the north-eastern corner of the Yarra Flats park, at 340-360 The Boulevard, Ivanhoe East. The Amendment will facilitate the use and development of the land for an outdoor recreation facility (treetop adventure park), removal of native vegetation and display of advertising signage, generally in accordance with an Incorporated Document which sets out conditions for its operation.

Specifically, the Amendment involves:

- applying the SCO (Schedule 13) to the subject land
- amending the schedules to Clause 45.12 (SCO) and Clause 72.04 (Incorporated Documents) to include reference to the 'Treetop Adventure Park, 340-680 The Boulevard, Ivanhoe East September 2020' (Incorporated Document).

The Amendment has been prepared by the Banyule City Council (Council) at the request of the Proponent, Ecoline Pty Ltd.

## (ii) The subject land

The Amendment applies to land shown in Figure 1 (light blue polygon area). The subject land is Crown Land and part of the Yarra Flats park and more particularly described as:

- the eastern portion of Crown Allotment 2E within the Parish of Keelbundora, created by instrument MI121222X, as shown in Crown Diagram CD048476M (reserved for Public Park and Recreation), and
- the north-eastern portion of Crown Allotment 2H within the Parish of Keelbundora, created by instrument MI121225R, as shown in Crown Diagram CD048477K (reserved for Conservation, Recreation, Leisure and Tourism).

Yarra Flats is an 85 hectare park which features natural bushland, wetlands and a number of informal picnic areas and is nestled between the Yarra River to the east, The Boulevard to the west and Banksia Street to the north. The proposal involves the use of the eastern 1.5 hectare portion of the subject land (shown within red dashed polygon in Figure 1) for the treetop adventure park (activity area).

The portion of the subject land to be used for the treetop adventure park is heavily vegetated with large canopy trees and dense undergrowth and shrubbery. The vegetation in the activity area and the adjoining parklands is categorised as Ecological Vegetation Class (EVC) 'Floodplain Riparian Woodland' with a predominantly indigenous tree layer, mostly exotic shrub layer and a significantly disturbed ground storey dominated by exotic weeds.<sup>3</sup> The activity area is dominated by river red gums with 15 trees graded 'Large Old Trees'.

Page 1 of 115

Fauna and Flora Assessment, Native Vegetation Impact Assessment and Land Management Plan, Practical Ecology, December 2018

The eastern portion of the subject land includes carpark areas and a closed toilet block. Access to the subject land is from an existing entry road off The Boulevard which is closed between 6.00 pm (9.00 pm in daylight saving periods) and 6.00 am.

The closest dwellings are located along Bulleen Road to the east (420 metres) and along The Boulevard to the west (470 metres). The Bulleen Industrial Park is located to the east (within 400 metres).

Figure 1 Subject land



Source: Incorporated Document Figure 1

#### (iii) The proposal

The proposal involves the establishment of a self-guided high ropes course within the established tree canopy. It comprises eight courses of differing grades of difficulty and:

- a removable administration office (18.2 by 10.2 metres) constructed on site using two timber clad shipping containers, an overhead roof shelter and timber decking
- a high ropes course comprising rope ladders, bridges, tunnels and cargo nets interspersed with zip lines and landing platforms
- · upgrading the existing toilets on site which will be opened to the public
- retention of all trees with minimal undergrowth trimming and branch removal for patron safety
- · weed removal and dead wooding being undertaken to regenerate the area
- use of an existing car park and reopening an existing closed off area, providing 127 car spaces
- signage (one business identification, two external directional signs, gate entry sign and various internal directional, interpretation and administrative signs).

Page 2 of 115

No site fencing is proposed as part of the development.

The treetop adventure park is proposed to operate 7 days a week, 364 days per year (closed on Christmas Day) with operating hours generally between 9.00 am and 6.00 pm (with seasonal variations). It is anticipated that the facility will cater for children and adults, around 15 patrons starting 30 minutes apart (with a maximum of 100 people on course at any one time). Patrons are expected to remain on course for around 1.5 to 2 hours.

The Proponent proposes to operate on the activity area with a lease from the public land manager, Parks Victoria. This follows a Parks Victoria Expression of Interest process to develop and operate a tree based eco adventure facility on five sites across Victoria including the subject land. The subject land is also identified for use as a tree based adventure course (with Ecoline identified as the operator) in the 2013 Concept Plan prepared by Parks Victoria in association with Council and Melbourne Water. The Proponent has designed and operates similar facilities in Victoria (Belgrave) and New South Wales (refer examples in Figure 2) under the operating name 'TreeTops'.<sup>4</sup>

Figure 2 Examples of Ecoline rope courses





Source: Ecoline Pty Ltd, September 2020

The Amendment is required as the treetop adventure park will be managed by a private operator and not directly by Parks Victoria itself which potentially renders the use prohibited under the PCRZ that applies to the subject land. The SCO is proposed to allow the proposal to occur.

The Amendment request was supported by a number of technical reports and documents:

- Planning report, Perry Town Planning Pty Ltd, 7 October 2020
- Aboriginal Heritage Due Diligence Report, Heritage Insight Pty Ltd, September 19, 2018
- Flora and Fauna Assessment, Native Vegetation Impact Assessment and Land Management Plan, Practical Ecology, December 2018
- Arboricultural Tree Health and Hazard Report, Advanced Treescape Consulting, 31/08/2018 and addendum of 25 February 2019

Page 3 of 115

<sup>4</sup> Amendment documents, technical reports and evidence interchangeably as 'treetops', 'Treetops' or 'TreeTops'. The Panel's use of these terms replicates their use in the relevant documents referred to wherever possible.

- Biodiversity impact and offset requirements report, DELWP, 28/07/2016
- Native vegetation removal report, DELWP, 9/11/2018
- Site and Administration Office Plans, Ecoline Pty Ltd, September 2020
- TreeTops at Yarra Flats, Ecoline Pty Ltd, September 2020
- Transport Impact Assessment, onemilegrid, 31 May 2016
- Preliminary Signage Strategy, TreeTops, June 2017
- Pre-development advice from Melbourne Water, 26 April 2017
- Parks Victoria letter of support, 30 April 2018.

#### (iv) Incorporated Document

The Incorporated Document exempts the proposal from requiring a planning permit and the provisions of the Banyule Planning Scheme. It allows the use and development of the land for an outdoor recreation facility (treetop adventure park), removal of native vegetation and display of advertising signage generally in accordance with the conditions set out within it. It includes a site plan at Figure 2 (Version 7 dated 22/09/20).

The exhibited Incorporated Document includes conditions relating to:

- general matters relating to the preparation of various plans before the commencement of use and development (conditions 6.1 and 6.2)
- landscaping, including revegetation and supplementary planting consistent with the Flora and Fauna Assessment, Native Vegetation Impact Assessment and Land Management Plan and Arboricultural Tree Health and Hazard Report (conditions 6.3 to 6.5)
- preparation of a Tree Management and Protection Plan (TMPP) (conditions 6.6 to 6.8)
- ensuring buildings and works do not alter the ground level (conditions 6.9)
- tree protection and landscaping including the establishment of Tree Protection Zones (TPZ), appropriate management of TPZ areas including weed control, fencing, signage, ground protection and access, conditions regarding vegetation removal and pruning (conditions 6.10 to 6.13)
- amenity including operation and appearance of the site, lighting, rubbish bins and noise including no sound amplification or loudspeakers (conditions 6.14 to 6.19)
- hours of operation (condition 6.20)
- carparking (condition 6.21)
- signage including consistency with the Preliminary Signage Strategy (conditions 6.23 to 6.25)
- provision of a Construction Management Plan (conditions 6.26 and 6.27)
- no barbeques and fireplaces (condition 6.28)
- · environmental weeds (condition 6.29)
- completion of ropes course (condition 6.30)
- Melbourne Water conditions (conditions 6.31 to 6.36).

The Incorporated Document sets out expiry provisions which include termination of the lease and a series of notes relating to other approvals.

# 1.2 Background

Table 1 sets out a chronology of events relating to the identification of the site for an outdoor recreation facility and the Amendment.

Page 4 of 115

Table 1	Chronology	of events
---------	------------	-----------

Date	Event				
November 2008	Yarra Valley Parklands Management Plan prepared by Parks Victoria identifies the northern section of Yarra Flats park as an area for recreation and to investigate innovative ways to improve the visitor experience at Yarra Flats				
September 2009	Parks Victoria issue an Expression of Interest (EOI 1267) for the Establishment and operation of tree based eco adventure facilities at five locations including the northern section of Yarra Flats park				
26 April – 31 May 2012	Community consultation on the draft Yarra Flats Concept Plan. The concept plan included a tree based eco adventure course at the site				
2013	Following community consultation, a revised Yarra Flats Concept Plar was prepared by Parks Victoria in association with Council and Melbourne Water				
2014	Preliminary discussions between Council officers and planning consultants acting on behalf of the proponent				
2014-2018	Ongoing discussions between the Proponent and various organisations including Melbourne Water, Parks Victoria, DELWP and Council				
11 May 2018	Request from the Proponent to prepare a combined Amendment and Planning Permit				
7 October 2019	Council resolves to seek authorisation to prepare and exhibit a planning scheme amendment				
20 July 2020	Amendment authorised with conditions that Council:  1. Remove the s96A permit from the amendment and place all relevant conditions into the incorporated document  2. Make necessary consequential changes to the amendment documents.  3. Change the amendment to insert the incorporated document ('Tree Top Adventure Facility, 340-680 The Boulevard, Ivanhoe East, May 2018') in the Schedule to the Clause 45.12 (Specific Controls Overlay) and Clause 72.04 of the Banyule Planning Scheme and provide planning scheme maps for the land to which the Specific Controls Overlay applies.  4. Amend the incorporated document as necessary to address the changes required by conditions of this authorisation, including the use of the Specific Controls Overlay and the removal of the planning permit.				
29 October - 10 December 2020	Amendment exhibited				
1 March 2021	Council considered submissions and resolved to refer them to a Panel				
10 May 2021	Directions Hearing				

# 1.3 Summary of issues raised in submissions

Council received 217 submissions in response to exhibition of the Amendment (including a submission from DELWP not previously identified by Council as a submission and late submissions

Page 5 of 115

from the Wurundjeri Woi wurrung Cultural Heritage Aboriginal Corporation, Blue Light Victoria and Nanette Esparon). Thirteen supporting submissions were received. The remaining submissions opposed the Amendment or sought changes, identifying the following issues:

- the strategic basis for the Amendment including that it is:
  - not strategically justified
  - inconsistent with legislation, planning policies and provisions
  - contrary to the purposes of the PCRZ
- the use of the land including:
  - its commercial use
  - its retention as parkland for passive recreation and conservation
  - uncertainty about what will occur on other parts of the site
- potential for impacts on:
  - other park users and public access
  - Aboriginal cultural heritage and historic heritage values
  - native vegetation, fauna and habitat values
  - Banksia Billabong
  - traffic and parking
  - flooding and drainage
  - character and amenity
  - cumulative impacts including from the North East Link project
  - anti-social behaviour
  - public safety issues during construction and operation
- process issues including:
  - the responsibilities of Parks Victoria as public land manager
  - Council's commercial interests
  - insufficient public consultation.

### 1.4 Procedural issues

#### (i) Conduct of Hearing

The Panel advised parties that it would be conducting the Hearing by video conference using MS Teams due to physical distancing restrictions associated with the coronavirus disease pandemic. No party objected to this hearing format and all parties present at the Directions Hearing indicated a preference for it, given the number of parties and interested submitters.

#### (ii) Panel constitution

On 15 March 2021 Con Tsotsoros (Chair) and Elissa Bell were appointed to the Panel. The Panel was reconstituted on 24 March 2021 to Tim Hellsten (Chair) and Elissa Bell due to the unavailability of Mr Tsotsoros for Council's preferred Hearing dates in June.

#### (iii) Hearing timing

The Directions and Panel Hearings were originally pre-set for the weeks commencing 8 March 2021 and 12 April 2021, respectively. Due to the high number of submissions received, Council's request for a Panel dated 5 March 2021 indicated a preference for the matter to be set for directions in late April/early May 2021 with a full hearing to be scheduled for June 2021.

Page 6 of 115

Once appointed, the Panel set the Directions Hearing for Monday 10 May 2021 and for the Hearing to commence in the week of 7 June 2021. At the Directions Hearing, Council and the Proponent expressed a desire for the Hearing to be delayed to accommodate various participants' availability and allow early circulation of Council's Part B submission. All other parties were flexible with their timing and this was appreciated by the Panel. To accommodate all requests, the Hearing was set for 5 July 2021.

#### (iv) Late submissions and requests to be heard

At the Directions Hearing, Council confirmed that three late submissions of the Wurundjeri Woi wurrung Cultural Heritage Aboriginal Corporation (Wurundjeri Woi wurrung CHAC), Blue Light Victoria and Nanette Esparon had been referred to the Committee for its consideration.

The Yarra Riverkeeper Association (submitter 185) lodged a late request to be heard on 14 May 2021 which was accepted by the Panel. A further request to be heard received from Allison Williams (submitter 42) on 21 June 2021, was also accepted.

#### (v) Representation of parties and additional witnesses

Following the Directions Hearing it became apparent to the Panel that a submission had not been received from the Save Yarra Flats Park Inc who Mr David Gentle (submitter 112) indicated he was representing. He advised he would be making his own submission with a second part of his submission presented by Mr Daniel Robinson of Counsel leading ecological evidence.

Following the Directions Hearing Mr Lees for the Riverland Conservation Society of Heidelberg Inc (RCSH) (submitter 169) sought for additional evidence to be provided by Professor Owen Richards on hydrology.<sup>5</sup> The Panel was satisfied that Mr Lees had demonstrated a sufficient link in his initial submission to the issue of soil hydrology to call the additional witness.

Parks Victoria advised the Panel on 25 June 2021 that it would no longer be attending the hearing and would be making a further written submission instead. This was received on 28 June 2021.<sup>6</sup>

### (vi) Provision of additional information

On 11 May 2021 at the direction of the Panel, Council provided links to the following documents:

- Banyule City Council Biodiversity Plan 2019-2022
- Banyule Wildlife Corridor Program 2000
- Healthy Parks Healthy People Framework 2000, Parks Victoria
- Middle Yarra River Corridor Study Recommendations Report October 2016
- Middle Yarra River Concept Plan 1993
- Yarra Flats Concept Plan 2013
- Yarra River Strategic Plan (draft)
- Yarra River Protection Act 2017
- Yarra River Bulleen Precinct Land Use Framework Plan (draft)
- City of Banyule Economic Development Plan 2015-20
- Victorian Visitor Economy Strategy
- Bulleen-Banyule Flats Cultural Values Study Summary Report

_		
5	Document	6

6 Document 63

Page 7 of 115

• Copy of all submissions referred to the Panel (personal details redacted).

In response to requests from Ms Alicia Curry (submitter 209) for various flooding reports and mapping, Council provided a series of documents:<sup>7</sup>

- Stormwater Management Municipal Wide Flood Mitigation Assessment, Engeny Water Management, January 2014
- Council report on the flood mitigation strategy dated 17 February 2014.

Council advised that its 2021 municipal wide flood catchment modelling study was currently being reviewed by Council and not yet publicly available.

On 27 May 2021, in response to the Panel's request, Council provided an outline of how it intended to engage with the Wurundjeri Woi wurrung CHAC prior to the commencement of the Hearing to address issues raised in their submission.<sup>8</sup> This outline included an intent for it and Parks Victoria to meet with representatives of the Wurundjeri Woi wurrung CHAC.

At the request of Mr Gentle (submitter 112), Parks Victoria provided a copy of *Expression of Interest, EOI 1267, Establishment and operation of Tree Based Eco Adventure Facilities, September 2009* for five selected sites including Yarra Flats. The document included 'Annexure A - Development Considerations and Parameters'.<sup>9</sup>

On 17 June 2021, the Proponent provided more legible drawings in a response to a Panel direction. These plans included elevation and footprint plans of the reception building and home tree decking and an amended site plan – Version 10 dated 15/06/21 (Figure 3 which is reorientated and manipulated to fit within this Report).<sup>10</sup>

Page 8 of 115

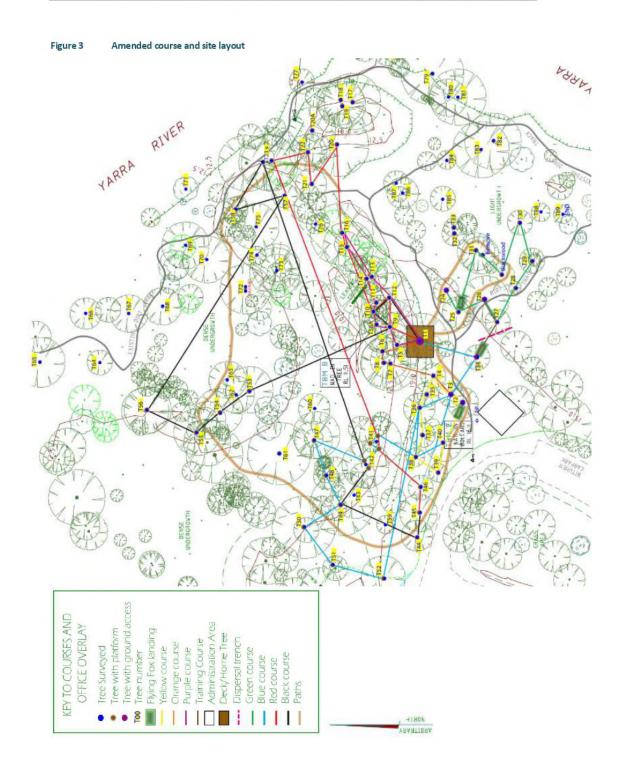
Ordinary Meeting of Council - 4 October 2021

Documents 16a, 16b, 16c, 16g, 16h, 25a, 25b, 25c and 25d

<sup>8</sup> Document 26

<sup>9</sup> Document 21a

<sup>10</sup> Documents 31, 32, 33 and 34



Page 9 of 115

The amended site plan identified existing vegetation, proposed rope courses, tree and landing platforms and the new location of the administration area. Changes to the site plan included:

- · green shaded area removed
- · elevation lines removed
- tree T58A added to remove confusion of 2 trees numbered T58
- · trees T59-T89 numbered and surveyed by Andrew Patrick
- Home Tree shaded in Brown
- Red course amended
- Trees T17-T19 removed from the design
- Home Tree and administration area separated with the administration area (ticket office)
   relocated closer to the cleared area near the eastern most car park
- · tree numbers highlighted yellow
- paths slightly extended to connect with the Home Tree.

#### (vii) Amended Incorporated Document versions

Council's Part A and B submission to the Panel included a 'Day 1 Hearing version'<sup>11</sup> of the Incorporated Document incorporating the following changes to the exhibited version:

- amended description of what the document allows including corrections or updates to particular plans and documents
- the amended course and site layout plan and elevation/floor plans
- additional general sub-conditions (at 6.2) to include Melbourne Water condition regarding flood management and other additional plan requirements including a Site Specific Safety Management Plan
- corrected document references at conditions 6.3, 6.4 and a renumbered 6.13
- a new condition 6.6 requiring a Fauna Management Plan (FMP) and associated condition renumbering
- a new condition 6.15 limiting the extent of pruning
- a new condition 6.24 requiring a Green Travel Plan
- a new condition 6.33 requiring works to be clear of AusNet Transmission Group transmission lines consistent with AusNet's submission (submitter 212)
- an amended (renumbered condition 6.36) relating to the use of the shipping containers for equipment storage and noting flood inundation
- a new condition 6.41 requiring an agreement to be entered into with Melbourne Water and Parks Victoria regarding site inundation and management of flows to respond to Melbourne Water's submission (submitter 213)
- · other minor wording corrections.

These changes were largely accepted by the Proponent subject to minor wording changes and so these were accepted as a base for further iterations.

Council provided a tracked change and clean 'Day 2 Hearing version' of the Incorporated Document to respond to issues raised in submissions and guestions from the Panel. 12 The

11	Document	36 and	41 An	pendix	

Page 10 of 115

<sup>12</sup> Documents 164 and 165

Proponent provided a response version.<sup>13</sup> The Panel has identified these documents as either the Council's or Proponents 'Final Incorporated Document'. The key changes in the Final Incorporated Document versions are discussed in the Panel's Report against the pertinent submission issues and in Chapter 8. There was a level of agreement between Council and the Proponent for many of the changes proposed. Because of this, the Panel has used Council's Final Incorporated Document as the base for its preferred version in Appendix D.

# 1.5 The Panel's approach

The Panel has assessed the Amendment against the principles of net community benefit and sustainable development, as set out in Clause 71.02-3 (Integrated decision making) of the Planning Scheme.

The Panel considered all written submissions made in response to the exhibition of the Amendment, observations from site visits, and submissions, evidence and other material presented to it during the Hearing. It has reviewed all material provided and has had to be selective in referring to the more relevant or determinative material in the Report. All submissions and materials have been considered by the Panel in reaching its conclusions, regardless of whether they are specifically mentioned in the Report.

This Report deals with the issues under the following headings:

- Planning context
- Strategic justification
- Cultural heritage
- Ecological values
- · Traffic and parking
- Other issues
- · Form and content of the Incorporated Document.

# 1.6 Limitations

Ninety-nine submissions raised concerns about the Amendment's support for the commercial use of public land with many suggesting the proposal be relocated somewhere else. The Panel considers that the commercial use of public land per se is not a planning issue or an issue it can consider. Rather it is a government policy issue, permissible through leases and consistent with leases being issued for a wide range of commercial uses on public land across the state. The Panel's report does not discuss whether the commercial use of public land in this instance is appropriate or not, rather it has focused on the nature of the proposed use and its impacts in the context of planning policy, relevant strategies and legislation. It is similarly not the role of the Panel to comment on alternative locations for the proposal, but rather to consider the relative merits of the Amendment.

Three submissions raised concerns that notice of the Amendment was inadequate, Amendment documents did not set out all elements of the proposal, the Council website misleading or documents difficult to find and that no public meetings were held. The Panel considers that these submissions are not relevant as they are not 'about the Amendment' and do not raise planning

Document 185	
	Page 11 of 115

tem: 5.2	Attachment 1: Banyule Planning Scheme Amendment C107	Planning Panel Report,
		19 August 2021

Banyule Planning Scheme Amendment C107bany | Panel Report | 19 August 2021

issues. The Panel observes however, that Council's notification of the Amendment met its statutory notice obligations, and it was apparent that the Amendment garnered a large number of submissions suggesting that the community was well aware of the proposal. It is difficult to conclude that a different notification process would have elicited a wider range of community perspectives and issues. The Panel acknowledges that there was a lot of supporting material provided for this application and this may have been difficult for the wider community to easily understand the impacts of the proposal. Nonetheless it considers the information provided with the application was comprehensive and accessible on Council's website.

Page 12 of 115

# 2 Planning context

# 2.1 Planning policy framework

Council and the Proponent submitted that the Amendment is supported by the *Planning and Environment Act 1987* (the PE Act) and various clauses in the Planning Policy Framework, Municipal Strategic Statement and Local Planning Policy Framework which the Panel has summarised below.

#### (i) Victorian planning objectives

The Amendment is in accordance with the objectives of planning in Victoria as set out in section 4(1) of the PE Act and their implementation as required by section 12(1)(a) and implements the following objectives:

- (a) to provide for the fair, orderly, economic and sustainable use, and development of land.
- (b) to provide for the protection of natural and man-made resources and the maintenance of ecological processes and genetic diversity;
- (c) to secure a pleasant, efficient and safe working, living and recreational environment for all Victorians and visitors to Victoria;
- (g) to balance the present and future interests of all Victorians.

The Amendment addresses these objectives by:

- providing for the protection of the environmental values of the site by maintaining, supporting and protecting the natural environment
- providing for a tourism use of the land that provides positive economic and social benefits to the area
- providing for a recreational use for the residents and visitors of the broader area.

#### (ii) Planning Policy Framework

#### Clause 12.01-25 (Native Vegetation Management)

The Amendment supports Clause 12.01-2S by allowing for a use that is dependent on a healthy, treed environment with no trees to be removed, and limited native vegetation removal, with any losses offset as required by this policy.

**Clause 12.03-1R (Yarra River protection),** which seeks to maintain and enhance the natural landscape character of the Yarra River corridor.

# Clause 12.05 (Significant Environments and Landscapes)

A key issue in the Hearing was whether or not the Amendment supports this objective, particularly whether the development would diminish from the environmental conservation, recreational or landscape values of the Yarra River.

Council and the Proponent submitted the Amendment supports this clause, by providing for the protection of the landscape and the significant features of the environment, including the treed character of the site. The integration of the proposed use with the existing environmental assets and the construction method of resting lightly in the existing environment will ensure no

Page 13 of 115

permanent effect in the event the use ceases and is removed. The proposal will result in no net loss of flora and measures will be undertaken by the Proponent to improve the host environment including through the removal of noxious weeds.

#### Clause 15.01-6 (Healthy Neighbourhoods)

The Amendment supports Clause 15.01-6 by providing a venue and activities that supports physical activity and active living.

## Clause 17.04-1S (Facilitating Tourism)

The Amendment supports Clause 17.04-1S by establishing a well-designed and sited tourism facility that is close to suitable transport and is compatible with and will build upon the assets and qualities of surrounding urban activities and cultural and natural attractions.

#### Clause 19.02 (Open Space)

The Amendment supports Clause 19.02 by not restricting public access to the land ensuring the public open space continues to meet the needs of the community.

#### Municipal Strategic Statement and Local Planning Policy Framework

The Amendment is consistent with Clause 21.04-4 (Community Facilities) by:

- providing recreational, cultural and leisure facilities and activities, that meets the community's needs and expectations, without causing detriment to the natural environment
- encouraging a linked system of high-quality, accessible public open spaces to maximise leisure and recreational opportunities
- encouraging environmentally sensitive tourism which delivers economic benefits to the community and maximises the natural advantages of the Yarra Valley and Banyule's heritage
- encouraging a range of tourism infrastructure and facilities to encourage tourism activity and optimise access to tourist facilities.

The Amendment is consistent with Clause 21.05 (Natural Environment) by:

- ensuring the facility will rest lightly on the land with minimal environmental impact and utilising existing trees
- improving the health of the local native vegetation including the riverbank environment by the pruning and maintenance of trees and undergrowth and removal of weeds currently infesting the site.

The Amendment is consistent with **Clause 22.01 (Outdoor Advertising Policy)** by ensuring site signage does not detract from the physical character and visual appearance of the locality and are appropriate in terms of location, appearance and size.

The Amendment is consistent with Clause 22.03 (Safer Design Policy) by supporting social health and wellbeing and promoting a safer environment through encouraging utilisation and providing passive surveillance, access control and allowing the reuse of facilities (car parks and toilet block) that were closed due to anti-social behaviour.

Dago	1/1	of	11	5

# 2.2 Planning scheme provisions

#### (i) Zones

The subject land is in the PCRZ. The purpose of the PCRZ include:

- To protect and conserve the natural environment and natural processes for their historic, scientific, landscape, habitat or cultural values.
- To provide facilities which assist in public education and interpretation of the natural environment with minimal degradation of the natural environment or natural processes.
- To provide for appropriate resource based uses.

While no permit is being sought, the Incorporated Document operates as a permit. Before deciding on an application for a permit to use or subdivide land, construct a building or construct or carry out works, in addition to the decision guidelines in Clause 65, the responsible authority must consider, as appropriate:

- . The Municipal Planning Strategy and the Planning Policy Framework.
- The comments of any public land manager or other relevant land manager having responsibility for the care or management of the land or adjacent land.
- Whether the development is appropriately located and designed, including in accordance with any relevant use, design or siting guidelines.

#### The PCRZ Table of uses identifies uses:

Section 1 – Permit not required. Includes a condition for other non-specified uses:

Must be a use conducted by or on behalf of a public land manager, Parks Victoria or the Great Ocean Road Coast and Parks Authority, under the relevant provisions of the Local Government Act 1989, the Reference Areas Act 1978, the National Parks Act 1975, the Fisheries Act 1995, the Wildlife Act 1975, the Forests Act 1958, the Water Industry Act 1994, the Water Act 1989, the Marine Act 1988, the Port of Melbourne Authority Act 1958 or the Crown Land (Reserves) Act 1978.

- Section 2 Permit required (limited to Emergency services and Renewable energy or Wind energy facility)
- Section 3 Prohibited, applying where the Section 1 condition is not met and for 'Any other use not in Section 2'.

The PCRZ also sets out permit requirements for buildings and work, application requirements (including public land manager consent), referral, decision guidelines, provisions for incorporated plans identified in a schedule and signs (Category 4).

#### (ii) Overlays

The subject land is located within a:

- Heritage Overlay (HO134) extending across the whole of Yarra Flats Park
- Environmental Significance Overlay
  - Schedule 1 'Yarra River, Plenty River and Darebin Creek' (ESO1)
  - Schedule 4 'Significant trees and areas of vegetation' (ESO4)
- Land Subject to Inundation Overlay (LSIO)
- Significant Landscape Overlay Schedule 1 'Yarra (Birrarung) River Environs' (SLO1).

# The purposes of the ESO are:

 To identify areas where the development of land may be affected by environmental constraints.

Page 15 of 115

. To ensure that development is compatible with identified environmental values.

#### The environmental objectives to be achieved in ESO1 include:

- To protect areas along watercourses from development and loss of vegetation that may damage the streamside environment as a visual, conservation, ecological and recreation resource.
- To enhance and encourage the conservation and maintenance of the streamside environment as a conservation, ecological and recreation resource.
- To address the threatening processes associated with widespread habitat loss and degradation that has occurred in North East Melbourne.
- To conserve water quality and watercourse capacity to enable appropriate beneficial land use and water-based activities to be undertaken.
- To encourage the retention and enhancement of a continuous corridor of indigenous vegetation along river and creek banks in order to provide corridors and habitat for the movement of wildlife.
- To protect the watercourse and adjoining parkland and its flora and fauna from the
  effects of polluted waters conveyed by the stormwater system or other means.
- To protect and enhance sites with archaeological or scientific significance.
- To encourage development consistent with any approved concept plan for the area
- To ensure that development and management of land is compatible with the natural environmental character and landscaped qualities of the watercourse and its surrounds.

#### The environmental objective to be achieved in ESO4 is:

· To protect and enhance trees and areas of vegetation that are significant.

#### The purposes of the LSIO are:

- To identify land in a flood storage or flood fringe area affected by the 1 in 100 year flood or any other area determined by the floodplain management authority.
- To ensure that development maintains the free passage and temporary storage of floodwaters, minimises flood damage, is compatible with the flood hazard and local drainage conditions and will not cause any significant rise in flood level or flow velocity.
- To reflect any declaration under Division 4 of Part 10 of the Water Act, 1989 where a declaration has been made.
- To protect water quality in accordance with the provisions of relevant State Environment Protection Policy.
- Policies, particularly in accordance with Clauses 33 and 35 of the State Environment Protection Policy (Waters of Victoria).
- To ensure that development maintains or improves river and wetland health, waterway protection and flood plain health.

#### The purposes of the SLO are:

- · To identify significant landscapes.
- To conserve and enhance the character of significant landscapes.

#### The landscape character objectives to be achieved in SLO1 include:

- To retain vegetation that contributes to landscape character, heritage values or neighbourhood character.
- To maintain and protect linear public open space and provide for secluded areas of public open space with access to the river where appropriate.
- To encourage the co-location or clustering of buildings, jetties and mooring facilities on public land.

Page 16 of 115

- To encourage bicycle and shared paths that are safe, well located and require minimal earthworks and vegetation removal.
- To ensure fencing within close proximity to the Yarra River is low in scale, visually
  permeable and does not contrast with the natural landscape character.

A permit is required under the ESO1, ESO4, and SLO1 for certain buildings and works and to remove, destroy or lop vegetation. A permit for buildings and works is required under the LSIO, and applications must be referred to the relevant floodplain manager (Melbourne Water in this instance).

The Amendment proposes to apply the SCO to the subject land, the purpose of which is:

 To apply specific controls designed to achieve a particular land use and development outcome in extraordinary circumstances.

The SCO enables a schedule to the overlay to:

- Allow the land to be used or developed in a manner that would otherwise be prohibited or restricted.
- Prohibit or restrict the use or development of the land beyond the controls that may otherwise apply.
- · Exclude any other control in this scheme.

The SCO currently applies to eight sites in the municipality identified in the Schedule to Clause 45.12.

#### (iii) Particular provisions

The following particular provisions are relevant to the proposal:

- Clause 52.05 Advertising Signs which includes provision for the display of advertising signs including directional signs and business identification signs. The subject land is within a Category 4 'Sensitive Areas' location which limits the types of permissible signs and in some instances their maximum dimensions or number. Directional signs are unlimited in size or number and do not require a permit. Business identification signs are limited to a total area of up to 3 square metres and require a planning permit.
- Clause 52.06 Car Parking which identifies car parking rates required to be accommodated associated with particular uses.
- Clause 52.17 Native Vegetation which aims to minimise impacts on biodiversity from
  the removal of native vegetation and to manage native vegetation to minimise land and
  water degradation. A permit is required to remove, destroy or lop native vegetation on
  sites greater than 0.4 hectares (with some exemptions). Applications must be referred to
  DELWP where clearing is greater than 0.5 hectares.

# 2.3 Bushfire

The subject land is within a Bushfire Prone Area. Clause 13.02-1S must be applied to all planning decisions relating to land within a Bushfire Prone Area or that will be used or developed in a way which will create a bushfire hazard. Consideration of defendable space has been included in the siting of the administration office and the facility will be closed on Extreme and Code Red fire danger days. Native vegetation clearing for defendable space and building construction standards for bushfire (AS3959) is not required as the buildings will not be used for residential purposes and the facility will close on high risk days.

Page 17 of 115

## 2.4 Plan Melbourne

Plan Melbourne 2017-2050 sets out strategic directions to guide Melbourne's development to 2050, to ensure it becomes more sustainable, productive and liveable as its population approaches 8 million. Plan Melbourne is structured around seven Outcomes, which set out the aims of the plan. The Outcomes are supported by Directions and Policies, which outline how the Outcomes will be achieved.

Council identified that the proposal supports the outcomes 'Melbourne is a city of inclusive, vibrant and healthy neighbourhoods' and 'Melbourne is a sustainable and resilient city' by providing a nature based tourism use that is consistent with protecting the environment and providing for sustainable land management. In particular it submitted that the Amendment was consistent with:

- Policy 4.2.3 Plan and facilitate private-sector tourism investment opportunities
- Policy 5.4.1 Develop a network of accessible, high-quality, local open spaces including providing access that meets the needs of all members of the community
- Policy 6.4.2 Strengthen the integrated metropolitan open space network
- Policy 6.5.1 Create a network of green spaces that support biodiversity conservation and opportunities to connect with nature.

# 2.5 Yarra River Protection (Wilip-gin Birrarung murron) Act 2017

The YRP Act provides a new framework for the management of the Yarra River environs comprising the YRP Act, the YSP and preparation of land use framework plans. Its purposes include:

- provide for declaration of the Yarra River and public lands for protection
- provide for the development and implementation of the YSP as an overarching policy and planning framework
- establish the Birrarung Council to advise the Minister on Yarra River land and implementation of the YSP
- set out principles for which 'responsible public entities' must have regard when exercising powers in relation to Yarra River land
- provide the declaration of land as a 'state significant urban natural entity' for the Greater Yarra Urban Parklands
- other matters.

The YRP Act prescribes how a long-term Community Vision and the YSP are to be developed. It also prescribes the establishment of a new statutory body, the Birrarung Council, to be the first independent voice of the Yarra River, as part of recognising it as a living entity.

The YRP Act sets out 19 protection principles under six themes:

- General principles Decision-making related to Yarra River land integrates environmental, social and cultural factors, including climate change. Care for the environment is a shared societal responsibility.
- Environmental principles Protecting biodiversity and ecological integrity is paramount and decisions should result in a net gain for the environment on Yarra River land.
- Social principles Ensuring the community is involved in decision-making to protect the landscape amenity of Yarra River land.

Page	18	of	115

- Recreational principles Ensure appropriate community use, enjoyment and access to Yarra River land.
- Cultural principles Ensure Traditional Owners are involved in decision-making and their cultural values, heritage and knowledge is acknowledged, reflected, protected and promoted. Ensure Aboriginal and postcolonial heritage is protected on Yarra River land.
- Management principles Decision-making related to Yarra River land should result from coordinated between all levels of government and government agencies and aim for the best outcomes beyond compliance.

Council identified the following principles as relevant:

- section 8(1) Proposed development and decision-making should be based on the
  effective integration of environmental, social and cultural considerations in order to
  improve public health and wellbeing and environmental benefit
- section 9(2) Environmental practices and procedures should ensure that biodiversity
  and ecological integrity is maintained or enhanced in ways that are proportionate to the
  significance of the environmental risks and consequences being addressed
- section 11(1) Community access to, and use and enjoyment of, Yarra River land should be protected and enhanced through the design and management of public open space for compatible multiple uses that optimise community benefit
- section 11(2) Public open space should be used for recreational and community
  purposes that are within the capacity of that space, in order to sustain natural processes
  and not diminish the potential of that open space to meet the long-term aspirations of
  the community.

Section 4AA(1) of the PE Act currently provides that the Department Head, in relation to Yarra River land:

- (a) must not act inconsistently with any part of a Yarra Strategic Plan that is expressed to be binding on the Department Head when performing a function or duty or exercising a power under this Act in relation to Yarra River land
- (b) must have regard to the Yarra protection principles, and those parts of a Yarra Strategic Plan not expressed to be binding on the Department Head, when performing a function or duty or exercising a power under this Act in relation to the Yarra Strategic Plan area that may affect Yarra River land.

The YRP Act sets out arrangements for the establishment of the YSP. Once finalised, section 63 of the YRP Act provides for an amendment to the PE Act inserting Part 3AAA Yarra River Protection which includes the following provision:

#### 46AAA Responsible public entities to comply with Yarra Strategic Plan

A responsible public entity which is a planning authority must not prepare an amendment to a planning scheme that relates to Yarra River land that is inconsistent with anything in a Yarra Strategic Plan expressed to be binding on the responsible public entity.

# 2.6 Yarra Strategic Plan

The draft YSP has been prepared by the Yarra Collaboration Committee led by Melbourne Water and which comprises representatives from the Wurundjeri Woi wurrung CHAC and all 15 state and local government agencies involved in managing the Yarra River. The draft YSP was released for public comment on 23 January 2020 and comprises two parts, 'Part 1 – Working together to achieve the community vision' and 'Part 2 – Land Use Framework'. It provides a 10 year

Page 19 of 115

overarching policy and planning framework for the Yarra River corridor and sets out the following performance objectives:

- A healthy river and lands
   Improving the water quality of the Yarra River and protecting its land, floodplains and billabongs to achieve greater biodiversity.
- A culturally diverse river corridor
   Acknowledging, protecting and commemorating the rich heritage of the Birrarung and its stories.
- Quality parklands for a growing population
   Improving the river's parklands to support community wellbeing and strengthen the relationship between the Yarra River, its community and visitors.
- Protecting the natural beauty of the Yarra River corridor
   Respecting the significance of the Yarra River's landscapes. Where we build, we will protect and celebrate the river's natural beauty, landscapes and views.

The Land Use Framework seeks to ensure that the Yarra is at the centre of future land use and development decisions. As a regional framework, it provides a spatial structure to ensure that activities throughout the corridor align with the performance objectives, the 50 year Community Vision and Birrarung Water Policy.

The Land Use Framework identifies four distinct reaches along the Yarra River corridor. Yarra Flats falls within the 'Suburban reach' (between Warrandyte and Dights Falls) and is identified as 'Yarra River land' which includes all public and state government owned land within 500 metres of a bank of the river. The community priorities and values for the suburban reach include:

- Expand the river's local parklands and trails to improve continuous access, increase biodiversity and enhance river health.
- Celebrate our spiritual connection to the river and its surrounds.
- Establish new habitat for endangered birds, fish and wildlife.
- Employ collaborative planning processes for development to ensure changes are for the benefit of the river and the advantage of all in the community, not just the few.
- Collaborate to provide innovative immersive experiences with nature by expanding natural river tracks and creating environmental playgrounds along the corridor.
- Explore opportunities for community education and connection to Wurundjeri knowledge and cultural practice and significant sites.

Directions for future land use and development of Yarra River Land include:

- Ensure the existing landscape corridor along the Yarra River is protected and reinforced as a vital habitat link and place of refuge.
- Design visitor facilities and boat launch sites to be sensitively incorporated into their natural surrounds.
- Apply Yarra Protection Principles, set out in the Yarra River Protection (Wilip-gin Birrarung murron) Act 2017, to all development on Yarra River land.
- Ensure a coordinated approach to landscaping, wayfinding and the provision of visitor facilities to encourage people to view the Yarra River as one living entity.
- Maintain diverse park landscapes to connect people to the variety of past uses and enable a wide range of visitor experiences.

Submissions on the draft Plan (Part 2: Land Use Framework) were considered by a Panel in May-June 2020 with its 24 July 2020 report now released.

Page	20	of	115

Once the YSP is finalised, Clause 12.03-1R 'Yarra River Protection' will be updated and referenced or incorporated in planning schemes to provide regional planning policy and strategic direction for all land within its area. This will require permits and amendments to consider the YSP and be consistent with its strategic objectives.

#### 2.7 Yarra River Bulleen Precinct Land Use Framework Plan

The Consultation Draft Yarra River – Bulleen Precinct Land Use Framework Plan, DELWP 2020 (Bulleen LUFP) applies to Yarra Flats park and the subject land. The Bulleen LUFP arises from Action 21 of the Yarra River Action Plan, Wilip-gin Birrarung murron, DELWP 2017, which committed to its preparation and it is potentially one of the framework plans envisaged by the draft Yarra River Strategic Plan integrated with the YSP.

The Bulleen LUFP includes a vision and set of principles:

- · Healthy environment land and water
  - Build on the legacy of high-quality parklands in the precinct
  - Reclaim and rehabilitate riparian corridors
  - Protect and restore habitats and biodiversity, reconnecting the floodplain and billabongs.
- · Culture, the arts, and storytelling
  - Keep culture alive, strengthening existing cultural places
  - Develop new cultural hubs, drawing together key threads of culture
  - Tell the stories of people who have lived and worked here over many generations.
- · Connected people and places
  - Rebuild connections within and between landscapes, land, water, stories, people and communities
  - Reaffirm the Yarra River (Birrarung) as the heart of the precinct
  - Create a walking and cycling network that links to the river, key destinations and the rest of Melbourne
  - Use urban form to restore visual and physical links to the Yarra River and parklands.
- · Delivering public value
  - Ensure future development and change leaves a lasting positive legacy
  - Introduce a compatible mix of uses to improve the quality and amenity of parklands and open space
  - Improve the environmental, social and cultural values of the study area for future generations.

The Framework Plan represents the vision and principles spatially and under four objectives:

- Ecological and parkland connections
- · Access for the future
- · An internationally significant cultural place
- A complementary mix of uses.

In the context of Yarra Flats the Framework Plan supports:

- strengthening the natural interface between the Yarra River and Banksia Street
- improving pedestrian and cycling connections including linking key destinations to each other and the Main Yarra Trail
- protecting and enhancing Aboriginal cultural heritage places and minimise impacts to heritage sites and to the cultural values identified in the Bulleen-Banyule Flats Cultural

Page 21 of 115

Values Study with existing Aboriginal places self-determined by the Wurundjeri Woi wurrung CHAC

ensure that future land use supports public pedestrian access along the Yarra River.

The Bulleen LUFP was exhibited over May and June 2019 with submissions considered by an advisory committee appointed by the Minister. The Advisory Committee's report has not been released.

# 2.8 Yarra Valley Parklands Management Plan, November 2008

The Yarra Valley Parklands Management Plan prepared by Parks Victoria provides a strategic framework for the management of the Yarra Valley Parklands. Within the plan, the parklands have been divided into seven management zones. These management zones seek to reinforce the identity of particular areas and provides a framework for management and decision making by Parks Victoria and other public agencies.

The subject land is within a zone designated for 'Recreation', the areas around the Annulus and Bolin Billabongs (to the south and south east of the subject land) are designated 'Conservation' and intermediate areas 'Conservation & Recreation'. The Plan identifies Recreation Zones as "catering for a wide range of recreation opportunities catering for large numbers of visitors in a pleasant semi-natural or developed setting" with actions including:

- develop priorities for the parklands related to providing, sustainable facilities and services; a range of existing and evolving visitor opportunities; and maintaining the diversity of recreational experiences
- ensuring new facilities or services are consistent with the purpose of the land reservation, complement the role of the parklands, provide a public benefit and facilitate visitor enjoyment of the parklands environment
- investigate the feasibility of allowing adventure and intensive recreation activities in appropriate management zones in the parklands, to avoid adverse impacts on areas of significant environmental and cultural values
- in Recreation Management Zones:
  - Consider proposals for commercial and community partnerships to enhance visitor experiences that are compatible with the recreation zone role and the relevant planning scheme
  - Investigate innovative ways to improve the visitor experience at Yarra Flats by improving visibility and appropriate recreational activities to reflect the changed population dynamics of the adjacent activity centre at Heidelberg.

The Yarra Valley Parklands Management Plan is a reference document at Clause 21.05 and 21.09.

# 2.9 Middle Yarra River Concept Plan

The Middle Yarra River Concept Plan – Burke Road to Watsons Creek, Melbourne Parks & Waterways, 1993 is a background document at Clause 21.03, 22.06 and for SLO1, and provides guidance on how this part of the Yarra River open space corridor will be managed and developed. For the Yarra Flats area, it establishes policies to:

- ensure facilities do not damage streamside vegetation, riverbanks or areas of flora significance
- provide a range of outdoor settings for recreation ranging from quiet, natural areas to intensively developed recreation areas

Page 22 of 115

- · promote opportunities for tourism consistent with park management objectives
- investigate opportunities for providing adventure play facilities for all ages particularly older children and teenagers.

# 2.10 Middle Yarra River Corridor Study

The Middle River Corridor Study – Recommendations Report, DELWP 2016 is a policy document at Clause 12.03-1R that seeks to achieve consistent development outcomes along the Middle Yarra River to ensure that further development does not encroach on the River's landscape, environmental, aesthetic, cultural and recreational values. In relation to Yarra Flats, it identified strategies including:

- Support the role of the many formalised open spaces as highly valued places for active and passive recreation.
- Design buildings and structures that are visible from the river and the Main Yarra Trail as distinctive features of these spaces that respond to the sensitivity of the riverside landscape and environment.
- Retain conservation areas as undeveloped, naturalistic open spaces to maintain the variety of experiences and the integrity of the riverside landscape and environment

# 2.11 Other strategies

Council and the Proponent identified the following strategies relevant to the context of the proposal. They are not referenced in the Banyule Planning Scheme and are of less weight than those referred to in the Banyule Planning Scheme and the legislative framework.

#### (i) Yarra Flats Revised Concept Plan 2013

Prepared by Parks Victoria in partnership with Council and Melbourne Water, the 2013 Concept Plan identifies four concepts for the park informed by the Healthy Parks Healthy People strategy and community engagement (refer Figure 4):

- general park improvements including weed control and revegetation, creation of three experiential walks and rationalisation of existing bike tracks
- an 'Impressionist Lab' (designated in Figure 4 by 'A'), an interpretive and outdoor studio and gathering areas area focused on the Heidelberg School of Artists
- stormwater treatment wetlands (designated in Figure 4 by 'B')
- a tree based eco adventure course (designated in Figure 4 by 'C'). The Concept Plan flags
  that the course would be operated by Ecoline who would next commence its detailed
  planning followed by an appropriate planning process.

#### (ii) Nature Based Tourism Strategy 2008-2012

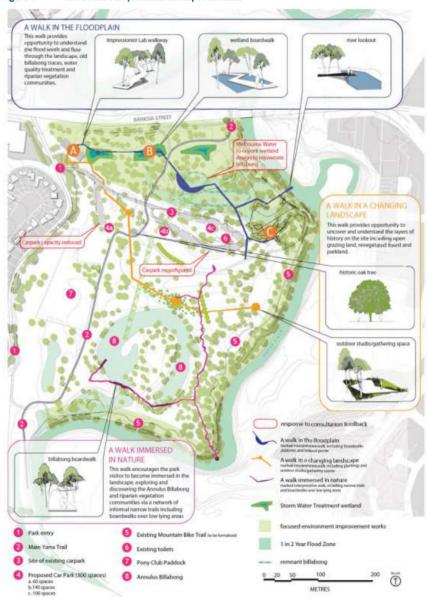
Although no longer in operation the *Nature Based Tourism Strategy 2008-2012*, jointly funded by Tourism Victoria, Parks Victoria and the then Department of Sustainability and Environment, sought to stimulate nature based tourism through a coordinated approach to policy, planning, sustainable development and marketing.

The Strategy's vision was "Victoria will be recognised as the leading sustainable nature-based tourism destination in Australia renowned for its diverse and accessible natural attractions". The Strategy sets out five directions including creating supportive frameworks and partnerships

Page 23 of 115

(including creating models for private investment into public land infrastructure). It informed Parks Victoria's Expression of Interest.

Figure 4 Yarra Flats Park, Revised Concept Plan 2013



# (iii) Healthy Parks Healthy People Framework 2020

The Healthy Parks Healthy People Framework, Parks Victoria 2020 identifies that the fundamental connections between human health and environmental health, is an underlying philosophy of

Page 24 of 115

Parks Victoria. It includes five key 'strategic priorities' to 'activate' parks for their health and wellbeing benefits including:

- healthy places and setting which include:
  - Sustainable natural settings and all abilities facilities that encourage and support nature play, outdoor learning, physical exercise, physical activity and recreation and social connection
  - Trails and other tailored infrastructure that promote fitness and challenge
  - Inspiring, reflective settings to promote positive mental health and spiritual connection.
  - Nature play, outdoor learning and adventure. Innovative settings and program partnerships (e.g. Bush Kinder and Nature Play Groups, Outdoor education, Nature-based playscapes, and building youth resilience through adventure).
- · program partnerships which include:
  - Collaborations that promote nature play, outdoor learning, physical activity and social connection.
  - Events and programs that promote regular participation in physical activity, resilience and positive mental health in nature.

#### (iv) Open Space for Everyone

The Open Space for Everyone, Open Space Strategy for Metropolitan Melbourne, Victorian State Government 2021 was prepared as a Plan Melbourne Action and emphasises the importance of open space to promoting active living and managing mental health and wellbeing and prioritises:

... making access easier to parks, open spaces and public spaces that support active living; increasing active transport; and increasing participation in sport and active recreation activities to help achieve these priorities.

#### It further seeks to:

- find new ways to plan and manage open space for multiple outcomes, including community benefits. High-quality open space can create delight, support multiple activities and encourage social connectedness
- encourage programs that activate underutilised sites and connect new types of users with open space.

#### (v) Protecting Victoria's Environment – Biodiversity 2037

*Protecting Victoria's Environment – Biodiversity 2037*, DELWP 2017 recognises the opportunity for biodiversity to benefit and enhance economic development and identifies the broader value of biodiversity to individuals, communities, Aboriginal Australians and society as whole. It recognises Victoria's natural environment as its primary tourist attraction.

Priority 8 relates to nature based tourism and identifies the importance of a proper balance between economic development, including tourism, and the natural environment recognising that tourism and recreation and the natural environment are not mutually exclusive and requires balanced and sensitive outcomes.

#### (vi) The Yarra River Action Plan, Wilip-gin Birrarung murron

The Yarra River Action Plan, Wilip-gin Birrarung murron provides 30 actions to ensure the river's long-term protection guided by five objectives. It is discussed in more detail in Chapter 4.

Page 25 of 115

#### (vii) Bulleen-Banyule Flats Cultural Values Study Summary

The Bulleen-Banyule Flats Cultural Values Study Overview Document sets out the results of the Bulleen-Banyule Flats Cultural Values Study (CVS) undertaken by the Wurundjeri Woi wurrung CHAC in 2020 with funding from DELWP. The CVS documents the cultural values and significance of the Bulleen-Banyule Flats reach of the Birrarung (Yarra River) to the Wurundjeri Woi wurrung people. It is discussed in more detail in Chapter 4.

#### 2.12 Ministerial Directions

The Explanatory Report and Council's Part A submission discusses how the Amendment meets the relevant requirements of:

- Ministerial Direction 9 Metropolitan Strategy (October 2002 as amended) as set out at Chapter 2.5
- Ministerial Direction The Form and Content of Planning Schemes pursuant to Section 7(5) of The Act (April 2017 as amended)
- Ministerial Direction No. 11 Strategic Assessment of Amendments (October 2013 as amended) and
- Ministerial Direction 15 The Planning Scheme Amendment Process (October 2013).

The Panel has reviewed how the Amendment responds to the relevant Ministerial Directions. It considers that Council has appropriately considered the relevant directions and that the Amendment has been prepared consistent with them.

Page 26 of 115

# 3 Strategic justification

#### 3.1 The issues

The issues are:

- whether the Amendment and proposed use is consistent with the PE Act, planning policies and provisions of the Banyule Planning Scheme
- whether the Amendment is consistent with the principles of the YRP Act
- whether the Amendment and use of the land is consistent the purpose and provisions of the PCRZ
- whether the use of the Special Controls Overlay is appropriate
- whether the Amendment is strategically justified.

# 3.2 Background

In addition to the legislation, policies and strategies set out in Chapter 2 the following are relevant:

#### Crown Land (Reserves) Act 1978

The subject land is reserved under the Crown Land (Reserves) Act for the purposes of Public Park and Recreation (Crown Allotment 2H) which covers most of the Treetops Activity Area and Conservation, Recreation, Leisure and Tourism for the balance including most of the Yarra Flats park (Crown Allotment 2H).

#### Parks Victoria Act 2018

The Parks Victoria Act identifies the following 'objects' of Parks Victoria:

- provide for and encourage the community's enjoyment of and involvement in Parks Victoria managed land
- contribute to the wellbeing of the community through the effective protection and management of Parks Victoria managed land.

Section 8 of the Act provides for the 'functions' of Parks Victoria which include:

- ... to control and manage Parks Victoria managed land, in a manner that protects, conserves and enhances the land and in a manner which provides for the land to be appropriately used, enjoyed and appreciated, including doing all or any of the following:
- providing opportunities for the community to enjoy and appreciate Parks Victoria managed land and providing facilities, information and services to support that enjoyment and appreciation.

# Clause 12.03-1R (Yarra River protection)

The objective of Clause 12.03-1R is "To maintain and enhance the natural landscape character of the Yarra River corridor".

Strategies include:

- strengthening the Yarra River's natural environment, heritage and overall health by:
  - protecting, conserving and enhancing areas of cultural and archaeological significance
  - protecting the river's riparian vegetation, natural riverbank topography and flood management capacity

Page 27 of 115

- ensuring development does not increase the rate or quantity of stormwater entering the river
- protecting and enhancing both terrestrial and aquatic habitats and linkages along the river corridor
- · promoting a sense of place and landscape identity by:
  - retaining a dominant and consistent tree canopy along the river corridor and in its broader landscape setting
  - ensuring the appearance of development is subordinate to the landscape setting, with views of development filtered through vegetation
- retaining and enhancing people's enjoyment of the river and its environment by:
  - planning for the river and its environs as a recreation and tourism resource
  - ensuring linkages and public access to the river and its parklands are maintained and enhanced
  - avoid overshadowing to ensure the amenity of the public realm is maintained yearround
- ensuring that development is designed and sited to maintain and enhance the river's secluded and natural environment by:
  - minimising the visual intrusion of development from different viewpoints
  - ensuring that the siting and design of buildings avoids conflicting with the local natural landscape and environmental character.

# 3.3 Use of public land

### (i) Submissions

Many submissions identified that the proposed use was an inappropriate use of public land and would result in alienation of areas of the Yarra Flats park from community access and use. <sup>14</sup> The submissions of Yarra Precinct Protection Association (YPPA) (submitter 45), Yarra Riverkeeper Association and RCSH considered that the proposal would impact on the ability for a diversity of users to enjoy the park.

Ms Curry considered that the proposal was contrary to Parks Victoria's obligations under the Parks Victoria Act to protect and preserve public land. The Friends of Banyule (submitter 202) maintained a similar view. The Yarra Riverkeeper Association considered that outside of limited accommodation and food provision, Victorians wanted their parks to be for people not business.

Other submissions considered that the proposal offered no educative values, provided for a narrow demographic of users and offered no community benefit. For a large number of submitters, it was preferable that the parkland be maintained in its natural and passive open space state. 15

Ms Roberts (submitter 211) submitted that it was hard to conceive how the operation would assist in learning about the environment when participants were suspended on a rope or ladder or otherwise concentrating or watching other participants. She considered that this was not the type of facility anticipated by strategies supporting nature tourism and protecting natural values.

Page 28 of 115

<sup>&</sup>lt;sup>14</sup> For example, submissions 14, 18, 40, 56, 68, 85, 107, 119, 156, 157, 168, 175 and 182.

<sup>&</sup>lt;sup>15</sup> For example, submissions 9, 13, 24, 25, 30, 42, 44, 47, 51, 52, 53, 59, 74, 78, 79, 93, 111, 115, 142, 144, 146, 154, 159, 161, 165, 173, 178, 188, 206 and 208

# Item: 5.2 Attachment 1: Banyule Planning Scheme Amendment C107 Planning Panel Report, 19 August 2021

YPPA made a similar submission considering that a 'one-off' experience was not the type of sustained outdoor experience required for longer term understanding and appreciation of the environment. The submission sought the retention of the park as a natural space for public enjoyment as part of an undeveloped green asset.

A number of submitters were critical of the level of community engagement associated with the 2013 Concept Plan including the YPPA, RCSH and Dr Cary. These submissions considered that the Concept Plan was not representative of the wider community view and had been superseded by other legislative and policy setting changes including those associated with the YRP Act. Submissions such as that of the Yarra Riverkeeper Association were similarly critical of the Expression of Interest process that identified the site, noting the site selection process lacked any environmental analysis. Submissions further noted the thinking regarding Traditional Owner roles in water management and how the community should interact with the river had changed radically over time.

Conversely, Parks Victoria submitted that the Amendment and use it facilitated was consistent with:

- the Parks Victoria Act objectives and Statement of Obligations including "providing high quality opportunities for visitors to the enjoy the parks and reserves, and contributing to the state's visitor economy"
- the purpose of the land reservation
- its Strategic Plan goal of "Connecting People and Nature"
- the Healthy Parks Healthy People Framework
- the Yarra River Parklands Management Plan and 2013 Concept Plan.

Several submissions supported the Amendment. <sup>16</sup> The reasons for support included, among other things, that the proposal would provide for healthy outdoor activity, support greater engagement and utilisation of this part of the park, provide more opportunities for children and families, discourage anti-social activity, and provide a positive relationship with nature and educative opportunities. Blue Light Victoria (which operates in partnership with Victoria Police to deliver programs to engage and empower youth through new experiences) supported the proposal and its potential to assist in building youth resilience and confidence. Submissions 135 and 128 agreed considering that the proposal would likely be used by schools, Scouts Victoria and Victoria Police.

The Proponent submitted that Yarra Flats is reserved for both recreation and conservation purposes under the Crown Land (Reserves) Act and has been designated as a Recreational Management Zone by Parks Victoria since 2008. This, it said, provided a degree of flexibility to make "good use of a site with existing infrastructure, and to support its refurbishment". It considered that submissions raised the "question about whether public land should be managed for multiple purposes and for different sections of the community, or whether it should be managed in silos for mutually exclusive purposes".

Both Council and the Proponent observed that absent the 'by or on behalf of' condition for the proposed use in the PCRZ, the use and development would not require a planning permit under the zone if undertaken by Parks Victoria.

16	Including	submissions	3, 4,	7,	16,	29,	100,	128,	190 and	195
		3 4 5 1 1 1 1 3 3 1 5 1 1 3	٠, ٠,	٠,	Ξυ,	,	100,	,	150 0110	100

Page 29 of 115

#### (ii) Discussion

The Panel considers that the use of the subject land for an outdoor recreation facility is broadly consistent with its reservation status. In terms of its scale and discrete design, it is the type of use that has been envisaged in the Yarra Valley parklands and in this general vicinity for some time in various strategic documents including the Yarra Valley Parklands Management Plan.

From the Panel's perspective the issue of using public land is not whether it can or should be used for an outdoor recreation facility, whether or not run by a private operator. Rather it is whether a use is appropriate in its wider setting including its impacts on the identified social, cultural and environmental values of that land. These potential impacts are discussed in the following chapters of this Report.

The Panel is of the view that the nature of the proposed use does not alienate public land, result in the loss of public land, reduce the wider community's opportunities to access it or enjoy it or limit other activities and uses. Indeed, it is likely to result in achieving the broader objectives of the Healthy Parks Healthy People Framework and Open Space for Everyone Strategy to include activation of parks, encourage all ability activities, encourage exercise, fitness and social connection and meet the needs of a wider range of users. This is similarly consistent with the objectives of the Parks Victoria Act and functions of Parks Victoria and Park Victoria's support for the proposal. The Panel observes that the Amendment does not change the zone, land reservation status or the role and responsibilities of the public land manager for the subject land.

The Panel acknowledges the criticisms of some submitters regarding the level of analysis undertaken to inform the Expression of Interest process or that the 2013 Concept Plan is out of date. While the legislative, policy and strategic context has changed since those documents were prepared, the 2013 Concept Plan provides context to the proposal and as an indicator of the type of opportunities identified in the Yarra Valley Parklands Management Plan. However, in itself the 2013 Concept Plan does not justify the Amendment. The Panel does not rely on it or give it significant weight as it is not recognised in the Planning Policy Framework. The Amendment is more appropriately assessed under the current planning framework.

# 3.4 Planning framework

#### (i) Evidence and submissions

Mr Glossop's evidence summarised a range of strategic documents that apply to the Yarra River corridor and public parklands that abut it. He considered these strategies provided background or context to assist land managers or to assist in understanding the values rather than provide land use or development guidance.

Mr Glossop considered that the correct planning framework for the assessment of the proposal was found in Clause 71.02-3 (integrated decision making) and the objective of achieving outcomes which create a net community benefit and sustainable development.

Mr Glossop's evidence considered that the Amendment was acceptable from a planning policy perspective. Policy supports sustainable development on public land for recreational and tourist developments which have minimal impact. He considered the proposal modest in its footprint and provided the environmental and traffic impacts are acceptable would result in a net community benefit.

Page 30 of 115

Mr Gentle submitted that there was no dispute that there is a potential role for limited, sensitive forms of outdoor recreation to occur on the subject land. His submission acknowledged that there is strategic policy support for recreational land uses in the Yarra Valley parklands and a variety of recreational uses already exist. Rather than needing to resolve significant policy conflict, using Mr Glossop's summary, Mr Gentle submitted that it was instead a question of whether this location and this land use is an acceptable one.

The Proponent submitted that the Amendment is supported by planning policy and strategies relating to nature based tourism and the use of land for such activities in the Yarra Valley parklands, citing the Yarra Valley Parklands Management Plan in particular.

The Proponent acknowledged there were competing demands for the Yarra Flats and that planning policy seeks to balance these competing demands in the interests of net community benefit and sustainable development. It does not seek to lock up areas of open space and exclude people from them. It submitted that a balanced outcome is required, consistent with the objectives of PE Act. This includes facilitating activities popular with the younger generation. Referring to Clause 71.02-3, the Proponent submitted that the Amendment "was facilitating the changing needs of the community and the emergence of innovative nature based activities in a responsible and sustainable manner, which balances the needs of different generations".

Council considered that the Amendment actively responded to existing planning policy and is consistent with the decision guidelines that would have been the applicable planning controls absent the SCO. It submitted that the subject land is appropriately located to utilise existing infrastructure, proximate to areas of activity and proximate to public and major active transport networks. It considered that to the "extent that there is any conflict between policies, at face value at least, there is a significant net community benefit that is likely to result from permitting the application".

#### (ii) Discussion

In terms of strategic justification for the Amendment the Panel considers that the key elements of the planning framework are clauses 12.03-1R and 71.02-3.

The strategies referred to in the Planning Policy Framework all consistently support the provision of a range and diversity of recreation experiences including more intensive adventure-based activities in appropriate locations. These documents reinforce that rather than a carte blanche approach to different activities and development, careful consideration needs to be given to ensure that new activity and development is sensitively designed and minimises the level of impact on the important values.

Clause 12.03-1R provides a basis for considering whether the Amendment achieves the objective to maintain and enhance the natural landscape character of the Yarra River corridor including whether it responds to the identified strategies.

While the SCO effectively turns off other Banyule Planning Scheme provisions including the existing overlays and particular provisions, the Panel has had appropriate regard to them in the following Chapters.

The planning framework does not seek to provide for absolute outcomes such as maintaining the area in its natural state. That is an issue for the public land manager. The planning system does however seek to create sustainable outcomes that balance policy considerations and manage impacts. While the Report discusses Clause 21.03-1R, other issue specific policies and Clause

Page 31 of 115

71.02-3 in the following Chapters, the Panel considers that the proposal is consistent with the Planning Policy Framework and will on balance result in a net community benefit where the potential impacts can be properly managed. This position is also reflective of the fact that the proposal from a use and development perspective has a recreation focus, a small footprint, lightly touches its setting and can be quickly removed with minimal damage and does not exclude the movement of other park users through the site. The proposal can reasonably be identified as a short to medium term, temporary use rather than one which will have longer term impacts.

#### 3.5 Public Conservation and Recreation Zone

#### (i) Evidence and submissions

A number of submissions considered that the proposed use was inconsistent with the purpose of the PCRZ.

Mr Gentle's submission considered that the primary strategic role of the subject land reflected through the PCRZ is for the protection and conservation of the natural environment. He submitted that, while there is a secondary potential for such land to accommodate limited nature based recreational use, it should not conflict or displace the primary strategic imperative. It was considered that this set a low tolerance of ecological impact – that anything less than minimal impact was unacceptable.

The evidence of Mr Glossop referred to the purpose of the PCRZ set out in the *Practitioner's Guide to Victorian Planning Schemes,* January 2020 which identified that it applies to land where the primary intent was to conserve and protect the natural environment and allow associated educational activities and resource based uses. He considered the proposal to be a recreational use that would attract people to the park, allow them to experience the natural setting in a new and different way, provide a fitness and leisure activity, provide employment and attract visitors.

Parks Victoria's submission stated that the Amendment was consistent with the purposes of the PCRZ including to provide facilities which assist in the education and interpretation of the natural environment.

The Proponent identified a range of other uses which could be contemplated in the PCRZ and in Crown land settings (commercial tourism uses, mountain bike courses, surf lifesaving clubs and skate parks). It submitted that the planning system facilitates these in a range of public park settings in a responsible manner and in the context of relevant strategic objectives. This it said ought to be the case here. In this instance, Parks Victoria is not equipped to deliver the use and is instead adopting a partnership approach.

# (ii) Discussion

The Amendment seeks to apply the SCO in a manner that allows a use and development that would otherwise be prohibited or restricted and excludes any other controls in the Banyule Planning Scheme. Notwithstanding this, the Panel is of the view that consideration of the subject land's zoning is appropriate as it establishes the Planning Scheme's underlying role and purpose for the land aligned with the Planning Policy Framework.

The purpose of the PCRZ is threefold:

to protect and conserve the natural environment for its various values

Page 32 of 115

- to provide facilities which assist in public education and interpretation of the environment with minimal degradation
- to provide resource based uses.

Within this context, a range of uses and development can be considered. The Panel considers that the type of use proposed can be contemplated within the PCRZ. It agrees with Mr Gentle's submissions however, that any use and development must be consistent with and support the Zone purpose. However determining what the tolerance for impact is should be based on the particular circumstances rather than the assumption of no or minimal impact. The Panel discusses these impacts on the particular cultural and environmental values in the following Chapters of its Report although it considers that the Amendment is consistent with the purpose of the PCRZ overall. Again, the Panel notes the support of the public land manager for the Amendment.

# 3.6 Application of the SCO

#### (i) Evidence and submissions

Mr Glossop considered that the proposed use was properly defined as an 'Outdoor recreation facility' and on a first principles basis an appropriate type of activity in an area of public parkland of a higher order such as Yarra Flats park and in the PCRZ.

Mr Glossop referred to the *Practitioner's Guide to Victorian Planning Schemes*, January 2020 in relation to the interpretation of the 'by or on behalf of' conditional requirements in the PCRZ and considered it a matter of legal interpretation. He considered that the use of the SCO was an appropriate way to facilitate the proposal and preferable to a s96A process or the use of a Special Use Zone which he said would diminish the importance of the land as public land.

The Yarra Riverkeeper Association and Dr Andrew Cary (submitter 19) considered that the application of the SCO conflicted with the objectives of ESO1 as it would result in disconnectedness of the river corridor.

Ms Curry considered that the application of the SCO would undermine Parks Victoria's public land management role by conferring Parks Victoria responsibilities to Council which had different objectives. She identified potential contradictions with the different enforcement responsibilities of Parks Victoria under the Parks Victoria Act and Council under the SCO's Incorporated Document.

The Proponent characterised the use of the SCO as an implementation mechanism rather than a vehicle that undermined the relevant land management objectives of public land. It is applied to avoid the complexities of the 'by or on behalf of' test.

Council submitted that the PCRZ enables a wide range of uses to be considered without a planning permit where they are conducted by or on behalf of the public land manager, establishing the principle that the use and development of the land for an outdoor recreation facility would be permissible if this condition was met. It took the view that despite the proposal being advanced in response to Parks Victoria's Expression of Interest it may not legally meet the threshold of 'by or on behalf of'. Its submission included references to the Practitioner's Guide, relating to the intent for the use and development of public land and the interpretation of 'by or on behalf of'. It submitted the application of the SCO was a precautionary approach, avoided legal dispute and provided a level of certainty for the Proponent and Parks Victoria.

Page 33 of 115

Council submitted that the Panel should consider the appropriateness of the use and development under the provisions of the SCO and the planning policy context rather than on the various permit triggers or Zone and Overlay provisions. It provided an analysis of those triggers in any event and considered the proposal largely compliant.

Council identified that unlike a planning permit which establishes existing use rights and 'vested rights', and cannot easily be revoked, the SCO lasts only as long as the planning scheme contains the provision. Consequently, if it were considered that the use was inappropriate it could more easily be revoked by a planning scheme amendment including via a s20(4) process.<sup>17</sup>

In any event, Council considered that it was likely that the lease from Parks Victoria would be the primary avenue of pursuit if there was a concern that the use was not operating appropriately, "conditions were being breached or that circumstances had changed to such an extent that the use is no longer considered appropriate". It noted that the structures could be easily disassembled at the expiry of the lease or a change in the planning controls. This, it said, demonstrated that there is little risk in permitting the proposal from either a use or a development perspective "because the use and development is easily undone if the circumstances were such that it was thought necessary to bring it to an end".

#### (ii) Discussion

The Panel considers that the Amendment is an appropriate way to manage the legal uncertainties associated with the 'by or on behalf of' condition which makes the use otherwise prohibited in the PCRZ. It is not, however, in a position to comment on the legal merits of this one way or another.

The Panel agrees with Mr Glossop that applying a Special Use Zone is inappropriate given the scale and nature of the proposal and would diminish the importance of the subject land and wider parklands as public land.

The application of the SCO provides a mechanism to manage the impacts of the use and development and does not diminish the lands' reservation status or the obligations for its management by Parks Victoria. The Panel notes that the approach of using the SCO approach rather than a s96A approach was DELWP's preference through its authorisation process. The structure of the Incorporated Document allows it to function similar to a planning permit with conditions. As noted by Council, there are a number of avenues to remove the control if there were concerns about non-compliance, inconsistencies about the operation in the context of Park Victoria's responsibilities or a legislation and policy change. The nature of the proposal is that the development can quickly be dismantled.

## 3.7 Yarra River Protection Act and Yarra Strategic Plan

#### (i) Submissions

The RCSH, YPPA, Yarra Riverkeeper and the Friends of Banyule submitted that the proposal was inconsistent with the YRP Act. While each highlighted different aspects of this inconsistency they included that the proposal was contrary to:

- the environmental principles relating to achieving a net environmental gain
- · the social principles associated with amenity

17	By the	Minister	under	the	PE	Act.
----	--------	----------	-------	-----	----	------

Page 34 of 115

- · the cultural principles
- using open space for recreational and community spaces where there was space and capacity to do so.

The Yarra Riverkeeper Association considered that the Amendment should not proceed until the YSP is finalised.

Parks Victoria's submission stated that the Amendment was consistent with the principles of the YRP Act particularly principles relating to recreation and "not inconsistent with general and other principles". It considered it was also consistent with the draft Yarra River Strategic Plan including the suburban reach community vision to "collaborate to provide innovative immersive experiences with nature by expanding natural river tracks and creating environmental playgrounds along the corridor" and the action to "ensure park infrastructure and services are contemporary, inclusive and provide multiple benefits".

The Proponent submitted that the Amendment is consistent with the principles of the YRP Act, in particular the recreational principles, but that the principles needed to be considered in the framework of the Act as a whole. As such they cannot be elevated above the status of the Yarra River Strategic Plan or the Community Vision to which, it submitted, they were subordinate. It identified that the principles should guide the implementation of the Amendment, not form the basis of a reason to reject it.

The Proponent submitted that the YRP Act currently has no application in the PE Act. Section 63 of the YRP Act does not commence until the Yarra River Strategic Plan is approved and therefore has no legal application at this time. When it does commence it will not require decision making under the PE Act to be consistent with the YRP Act principles. Rather it will require a Responsible Public Entity to act consistently with anything expressed to be binding in the YSP. Accordingly, if it was thought that the grant of the lease was not consistent with the approved Strategic Plan then that could be taken into account at the time, with the benefit of any further information arising at that time.

In relation to the draft YSP, the Proponent submitted that the proposal was consistent with the Community Vision for the suburban reach including provision of an environmental playground accommodating a wide range of visitor activities. It said that the premise that the area cannot be managed for both environmental and recreational purposes was at odds with the Plan's identification that the Yarra is a shared asset to be managed for the benefit of all sections of the community. It identified that the Plan did not single out this area for protection or as a 'no go zone' for the North East Link project, unlike the nearby Bolin Bolin Billabong and Banyule Flats.

Council considered that the Amendment was not inconsistent with the principles of the YRP Act and submitted that if it were it wouldn't have been authorised.

#### (ii) Discussion

The Panel notes the submissions of the Proponent regarding the operational status of the YRP Act and the YSP. The Panel considers that it is appropriate that it have regard to the YRP Act and in particularly the identified protection principles as a guide to decision making and assessment rather than as definitive requirements.

The Panel has identified two threshold issues which relate to the protection principles and that need to be resolved prior to adoption of the Amendment. These are:

· the lack of partnership with the Traditional Owners

Page 35 of 115

• the lack of specific offset statement to address Clause 52.17.

These are discussed further in Chapters 4 and 5.2. Chapter 5.6 discusses protection principles in relation to ecological values. Once these are addressed and subject to implementing the Panel's other recommendations on the drafting of the Incorporated Document, the Panel considers the Amendment to be appropriate, having regard to the objectives and requirements of the YRP Act.

The use of parks for more challenging and active activities is no less significant in meeting the broader community needs for open space including the associated social benefits. In this case the relatively small footprint within a large park and which does not prevent others using the space, while providing a new recreation opportunity in an attractive environment and retaining other areas of the park in a more natural state, would result in a net community benefit. The Panel does not consider this to be inconsistent with the social principles of the YRP Act which seek enhance the Yarra River land environment for the befit of the whole community.

Although the YSP it is not yet operational it has advanced through significant community engagement, Council input and a panel process, and it is a relevant consideration to ensure that the Amendment is not inconsistent with a key document to guide decisions under the YRP Act. In this instance the Panel can only refer to the draft document. From a strategic perspective the draft YSP provides important context and a basis for guidance but does not support a conclusion that the proposal is inappropriate, so long as the impacts are properly managed.

The Panel again observes that if the final YSP contains more definitive directions which change the strategic context for the site and do not support the Amendment, subsequent decision makers (depending on the status of the Amendment) have the options of abandoning the Amendment, removing the SCO or ending the lease or reducing the lease period.

### 3.8 Draft Bulleen Land Use Framework Plan

#### (i) Submissions

The Proponent considered that the Amendment was consistent with the directions of the draft Bulleen LUFP.

Council submitted that the Bulleen LUFP was relatively silent on a specific direction or intent in respect of Yarra Flats. It identified that Objective 4 provided the most salient advice in terms of managing different land use expectations, stating that:

Within the study area there is the opportunity for residential, commercial and cultural uses to 'activate' open space and the public realm. Increased pedestrian activity from these land uses can benefit passive surveillance throughout the day and into the evening. There is also an opportunity to leverage private investment in the public realm, through development contributions and other mechanisms. Given the study area's rich parkland setting and ecological and cultural values, it will be important to consider how future buildings can respond to and reflect their environment.

Council observed other relevant principles including delivering public value, introducing a compatible mix of uses to improve the quality and amenity of parklands and open space and supporting more well-designed sporting and recreation opportunities accessible to an increasingly diverse community.

Page 36 of 115

### (ii) Discussion

While not yet finalised, the draft Bulleen LUFP is a well advanced document and should be considered in the context of this Amendment. In its draft form the type of use proposed is broadly consistent with the objectives and principles of the plan to consider uses which activate the parklands and provide for a mix of uses and experiences. What is important is ensuring that any use and development appropriately responds and reflects the parkland setting and the identified ecological and cultural values. The Panel considers whether the use and development proposed by the Amendment appropriately responds to these values in later Chapters of this Report.

#### 3.9 Conclusions

The Panel concludes:

- The Amendment is supported by, and implements, the relevant sections of the Planning Policy Framework.
- The Amendment is broadly consistent with the principles of the YRP Act.
- The Amendment and use of the land is consistent the purpose of the PCRZ.
- The use of the Special Controls Overlay is appropriate.
- The Amendment is well founded and strategically justified.
- The Amendment should proceed subject to addressing the more specific issues raised in submissions as discussed in the following chapters.

Page 37 of 115

# 4 Cultural heritage

### 4.1 Aboriginal cultural heritage

#### (i) The issue

The issue is whether the proposal:

- appropriately responds to cultural heritage values
- has appropriately considered and responded to the relevant Yarra River Protection Principles.

#### (ii) Background

#### Aboriginal Heritage Act 2006

The purpose of the Aboriginal Heritage Act 2006 (AH Act) is to:

- · provide for the protection of Aboriginal cultural heritage
- empower Traditional Owners to protect their cultural heritage
- · strengthen the ongoing rights to maintain relationships with land and water
- promote respect for Aboriginal cultural heritage as common heritage of all peoples.

The AH Act sets up a process for CHMPs to be undertaken to assess an area for cultural heritage significance and provide management responses in a written report. CHMPs are required in specified circumstances and standards prescribe the procedure to be undertaken in the completion of CHMPs.

Mandatory CHMPs are required by the regulations if, amongst other reasons, a 'high impact activity' is to be undertaken in 'area of cultural heritage sensitivity'. Waterways and land within 200 metres of a waterway are considered an 'area of cultural heritage sensitivity' unless that land has been subject to 'significant ground disturbance'. A 'high impact activity' is defined as one that would require 'significant ground disturbance' and is for one of a list of uses which includes minor and major sporting facilities. Significant ground disturbance is defined as:

### Significant ground disturbance means disturbance of

- (a) the top soil or surface rock layer of the ground; or
- (b) a waterway -

by machinery in the course of grading, excavating, digging, dredging, or deep ripping, but does not include ploughing other than deep ripping.

There is provision in the AH Act, mirrored in the Planning Scheme, <sup>18</sup> to ensure any planning permits issued are consistent with recommendations of any approved CHMP and to this end, a CHMP must be approved prior to the issuing of a planning permit.

Part 10 of the AH Act sets out the process for establishing Registered Aboriginal Parties (RAPs) who are, amongst other roles, "to act as a primary source of advice" on matters relating to Aboriginal places or objects from their area. The Wurundjeri Woi wurrung CHAC are the relevant RAP for the Banyule Flats area.

Clause 15.03-2S	

An Aboriginal Heritage Due Diligence Report was undertaken by Heritage Insight Pty Ltd in 2018 and exhibited with the Amendment documents. The report concluded the project area had been subject to significant ground disturbance including through land and vegetation clearance, agricultural and pastoral activities, periodic flooding, excavation and landfill activities and therefore a CHMP was not required.

The Panel directed Council to advise of engagement undertaken to date with the Wurundjeri before the preparation of the Amendment.

#### **Planning Scheme**

The area is subject to a Heritage Overlay (HO134) which recognises the Yarra Flats area as an Aboriginal heritage place.

#### Yarra River Action Plan February 2017

The Yarra River Action Plan was a joint action plan by the Minister for Planning, Minister for Water and Minister for Energy, Environment and Climate Change in partnership with the Wurundjeri Council. It required the river to be managed as a living entity with a voice; centred by Traditional Owner values and perspectives; and underpinned by coordinated planning framework. The Plan contained 30 specific actions including:

- · the establishment of the YRP Act
- · interim Yarra River planning controls
- development of a 50-year Community Vision and
- a YSP to be developed every 10 years to deliver this mission.

The Yarra River 50 Year Community Vision was launched in May 2018 the same day as the Wurundjeri Woi wurrung people's policy response *Nhanbu narrun ba ngargunin twarn* (Ancient Spirit and Lore of the Yarra).

The Yarra River Action Plan includes the following acknowledgment:

We support the need for genuine and lasting partnerships with TOs to understand their culture and connections to Country in the way we plan for and manage the Yarra River corridor and its environment.

The Wurundjeri Council forward noted the high significance of the invitation to participate in the Yarra River Protection Ministerial Advisory Committee and indicated a hope that:

... this moment marks a genuine paradigm shift... unusually, we were sitting upstream, at the table where decisions are made, not learning about processes that had occurred, and decisions made, 12 months or more previously. We hope that this Ministerial Advisory Committee marks the beginning of something quite different to decision making on Country, co-designing decisions, policies, and managing our sovereign assets (land, water and sky) as Traditional Owners in partnership with state.

#### Yarra River Protection Act (Wilip-gin Birrarung murron) 2017

The YRP Act recognises the Wurundjeri Woi wurrung as the Traditional Owners and custodians of the Birrarung. The YRP Act relevantly:

- provides for the declaration of Yarra River lands for the "purpose of protecting it as one living and integrated natural entity"
- establishes the Birrarung Council whose role is to advise the Minister on the development and implementation of the YSP and to advocate for the protection and preservation of the river.

Page 39 of 115

The Wurundjeri Woi wurrung are to have at least two representatives on the Birrarung Council.

The relevant cultural principles under the YRP Act are as follows:

- Aboriginal cultural values, heritage and knowledge of the Yarra River land should be acknowledged, reflected, protected and promoted.
- (2) The role of the traditional owners as custodians of Yarra River land should be acknowledged through partnership, representation and involvement in policy planning and decision-making.
- (3) The cultural diversity and heritage of post-European settlement communities should be recognised and protected as a valued contribution to the identity, amenity and use of Yarra River land.

Once the YSP is approved, a responsible public entity must not prepare a planning scheme amendment inconsistent with any aspect expressed in the YSP to be binding on the responsible public entity. Similarly, the Head of DELWP must not act inconsistently with any part of the YSP that is expressed to be binding, and must have regard to the remainder of the plan in exercising their duties.

In the interim, s4AA of the PE Act obliges the Head of DELWP to ensure they have regard to the Yarra protection principles.

#### **Draft Yarra Strategy Plan**

Draft YSP includes Performance objectives and strategies including relevantly:

- Objective 1: A healthy river and lands
  - Restore billabongs and wetlands
- · Objective 2: A culturally diverse river corridor
  - Highlights the need to capture and document cultural heritage values or risk losing or mismanaging them
  - Strategy to support Traditional Owners to record cultural values
  - Pilot interpretive and educational programs for five sites including Bolin Bolin Billabong
- Objective 3: quality parklands for a growing population
  - Establish partnerships to manage sites with the Wurundjeri Woi wurrung CHAC and Traditional Owners
  - Extend parkland network to cater for a growing community.

The Plan also identifies Wurundjeri Woi wurrung sites of significance (including <u>Yarra Flats</u>) and areas for protection (including Bolin Bolin Billabong). <sup>19</sup>

### **Bulleen-Banyule Flats Cultural Values Study Summary Report**

In 2018 DELWP provided funding to the Wurundjeri Woi wurrung CHAC to complete a pilot cultural values study encompassing the integrated billabong and river system at Heidelberg and Bulleen. The resultant CVS found the area to be significant for the following reasons:

- its significance for its role in the social life of ancestors
- historical narrative following colonisation being the tract of land the Traditional Owners requested to retain by agreement from settlers (refused)
- · spiritual connection due to it being an important creation site

19	Page 68	of Part	2 of the	Draft	Yarra	Strategic	Plan
----	---------	---------	----------	-------	-------	-----------	------

Page 40 of 115

· key site used for eel trapping.

As a pilot project the CVS included an independent evaluation process which found the methodology to be "rigorous and replicable". It further found:

... there remains a need for DELWP to determine how information from this CVS, and future projects, can and will be used by DELWP. This included implementing the outcomes.

The CVS was part of a bigger commitment by the Victorian Government under the Yarra River Action Plan to work with Traditional Owners to map heritage values along the Yarra River.

It includes recommendations and possible actions including:

- rehabilitate the ecological values within the billabongs and wetlands to a level of a typical healthy floodplain billabong
  - prioritise habitat restoration for culturally and ecologically significant plants and animal, including species identified through the Cultural Values Study as totemic beings
  - engage the Wurundjeri Woi Wurrung Narrap Unit for activities on Country, including revegetation, weed control, environmental monitoring and cultural burns
- recognise the Bulleen-Banyule Flats as an Aboriginal cultural landscape for protection and enhancement
  - register the cultural landscape on the Victorian Aboriginal Heritage Register as an Aboriginal Cultural Place
- create opportunities for Wurundjeri Woi wurrung people to share the cultural values associated with the Bulleen-Banyule Flats
  - install interpretive signage and name places in Wurundjeri Woi wurrung language to educate the broader public about the Bulleen-Banyule Flats being a cultural landscape
- ensure statutory and strategic planning and heritage management processes serve to protect and enhance Wurundjeri Woi wurrung values
  - ensure that land management and planning projects, including the Yarra River Bulleen Precinct Land Use Framework Plan, avoid impacts to identified cultural values and avoid disturbance of certain areas of cultural significance.

#### (iii) Evidence and submissions

Four submissions, including that of the Wurundjeri Woi wurrung CHAC, raised concerns regarding the potential impact on Aboriginal cultural heritage and questioned if the Wurundjeri Woi wurrung CHAC had been suitably consulted.

Concerns were raised that the key finding of the due diligence report that significant land disturbance had occurred was inaccurate.

Council submitted cultural heritage issues ought to be dealt with outside the planning scheme amendment process as they are governed under the *Aboriginal Heritage Act 2006*.

The Wurundjeri Woi wurrung CHAC submitted the existing and emerging legislative framework is broader than simply considering the AH Act and included considering obligations and policy under the YRP Act. In their submission the proposal failed to achieve the purpose of managing the Yarra as one living, integrated entity. The submission identified that both Council and Parks Victoria were responsible public entities who had previously worked with the Wurundjeri Woi wurrung CHAC as equal partners in the development of the YSP.

Page 41 of 115

The Wurundjeri Woi wurrung CHAC submitted the CVS had identified and documented the cultural significance of this stretch of the Yarra as set out above. This study had resulted in registration being lodged with the Aboriginal Heritage Register for this cultural landscape as an Aboriginal cultural heritage site in 2020. The Wurundjeri Woi wurrung CHAC submitted the CVS had specifically found that despite land disturbance heritage values remained and therefore they opposed the assertion made in the due diligence report that significant ground disturbance had resulted in the removal of heritage values. In their submission reliance upon the due diligence report was not acceptable in the context of the legislative framework.

The Wurundjeri Woi wurrung CHAC made the following recommendations:

- appropriate zoning and development of lands within the precinct to secure the Birrarung's footprint for the benefit of the river. In their submission this would mean relocation of the proposal out of the declared river lands and set back from cultural places
- that Council, Parks Victoria and Ecoline demonstrate:
  - how the proposal delivers 'net gain' as per the YRP Act
  - how the proposal delivers on the aspirations articulated in the Wurundjeri Woi wurrung CHAC's policy response to the YRP Act
  - what changes in practice will be implemented to improve procedure in future.

Council advised it had provided formal notice of the Amendment and followed up with communications regarding the submission process and culminating in the late submission being received. Council deferred to Parks Victoria for engagement with the Wurundjeri Woi wurrung CHAC prior to this.

It was Council's understanding that the activity area had not been formally registered on the Victorian Aboriginal Heritage Register as an Aboriginal Cultural Place, and no formal application had been made to do so. Nevertheless, Council acknowledged the CVS demonstrated the important significance of the area to the Wurundjeri Woi wurrung people and submitted that that significance would be recognised in a CHMP which it would be prudent to require. It submitted the Amendment was not inconsistent with the exhibited draft YSP which identified sites to be protected for cultural heritage reasons and did not highlight the activity area. As the YSP was not yet finalised, Council submitted the only part of the YRP Act the Panel could take into account was the relevant Yarra protection principles.

Parks Victoria submitted the ropes course was a specific component of the 2013 Concept Plan which had been developed with community consultation including with the Wurundjeri Traditional Owners.

The Proponent submitted they were prepared to undertake a voluntary CHMP and for that to be required by the Incorporated Document. It submitted that a CHMP should be approved prior to project commencement but not necessarily before the approval of the Amendment. In support of this approach, it submitted:

- there was no requirement under the AH Act for a CHMP to be approved prior to approval
  of a planning scheme amendment
- the willingness to execute a voluntary CHMP was without prejudice to the Proponent's right to argue a CHMP is not mandatory
- whilst there was a question as to whether there had been significant ground disturbance to the area, there was also a question as to whether the activity would constitute a 'high

Page 42 of 115

impact activity' for the purpose of the Act. The minor ground disturbance required to accommodate the administration building should not be considered significant.

The Proponent submitted the CHMP would serve as a suitable vehicle for ongoing engagement and that in the event that the CVS resulted in the registration of further sites, the Proponent would need to comply with the AH Act.

In relation to the YRP Act, the Proponent expressed confidence the proposal answered those principles. It however questioned the intended role of the principles, submitting that with the exception of section 18 which required the YSP to be prepared having regard to the principles, there was no other statutory reference to the principles and therefore, the YSP is the sole statutory mechanism to give them effect.

The Proponent submitted there was nothing in the proposal that was inconsistent with the Yarra protection principles, draft YSP and Land Use Framework or the draft Bulleen LUFP. In relation to the YSP, the Proponent noted the requirement not to act inconsistently with anything expressed to be binding on a relevant body under the YSP and noted the panel for the YSP had raised concerns that there "wasn't actually anything expressed to be binding".

In relation to Aboriginal cultural heritage, the Proponent picked up on the intangible nature of some of the aspects of cultural heritage described in the CVS and submitted that this was dealt with in a relatively new part of the AH Act which provided something akin to intellectual property rights for Aboriginal stories and the like. The Proponent submitted it was important to consider how the panel process is to consider unregistered cultural heritage sites in the context of a planning scheme amendment – its submission was the CHMP process is the suitable vehicle for further engagement to resolve the values described in the CVS.

Friends of Banyule submitted the Incorporated Document should include a condition for an agreement to be entered into with the Wurundjeri Woi wurrung prior to the commencement of works.

Dr Cary provided a well-researched summary of the historic use of the site by the Wurundjeri Woi wurrung people and reiterated their views that the proposal ought be relocated.

Acknowledging his expertise as a town planner, Mr Glossop stated that the activity does not trigger a mandatory CHMP and that would be the extent a planning scheme would ordinarily deal with this very important issue. In considering the CVS, Mr Glossop gave evidence that as it was not part of the Banyule Planning Scheme, it should be afforded "very little weight" from a town planning perspective.

The Yarra Riverkeeper Association submitted the proposal failed to protect the Yarra as "one living and integrated entity" as required by the YRP Act. It submitted the "proposal conflicts with the cultural principles of the Yarra River Protection Act". The Yarra Riverkeeper Association submitted that consultation undertaken with the Wurundjeri Woi wurrung CHAC was inadequate and that given the significant resource and financial constraints on the Wurundjeri Woi wurrung CHAC, it would be appropriate for Council or the Proponent to fund the Wurundjeri to provide advice. He raised concerns the CHMP process essentially licences development at the expense of indigenous culture as Traditional Owners are essentially funded to consent to the destruction of their culture.

Page 43 of 115

#### (iv) Discussion

The Panel considers the approach to cultural heritage to date has been unsatisfactory. The Wurundjeri Woi wurrung CHAC submission indicates the potential impact of the proposal on cultural heritage could be significant and could require the relocation of the proposal.

The Panel was presented with conflicting submissions as to the extent of historical land disturbance in the project area such that the Panel is not convinced there has been significant land disturbance for the purposes of the AH Act.

The Panel notes the AH Act does not establish or recognise a due diligence process. The undertaking of a due diligence report is no answer to the requirement for a CHMP. The due diligence report was undertaken without any documented consultation with the Wurundjeri Woi wurrung CHAC. The Panel notes the due diligence approach has been criticised by the Victorian Aboriginal Heritage Council.

Whilst the due diligence report indicated the proposal would amount to a high impact activity for the purpose of the AH Act, the Proponent's submission indicated there may now be some question as to whether the proposal (or aspects of it) would be considered high impact activities such that they would trigger the need for a CHMP. Based on its understanding of how the ropes course will be developed, the Panel accepts it is questionable if the activities other than the development of the administration area will amount to a high impact activity for the purpose of the AH Act.

In any event, the Panel agrees with the Wurundjeri Woi wurrung CHAC that the existing and emerging legislative and policy landscape is broader than the AH Act.

The Panel accepts submissions the Amendment is not inconsistent with the draft YSP. It acknowledges submissions that the YSP is in draft form and that the Panel's role is to assess the Amendment against current policy. Having said that, it seems disingenuous to consider the Amendment in a vacuum outside of the emerging policy context and parallel projects that have and are being undertaken to look after the Yarra as a single entity — and to do so in partnership with the Traditional Owners. Particularly considering all of the work is under the Minister for Planning's portfolio.

The Panel agrees with Council that the only aspect of the YRP Act relevant to the Panel's considerations is the Yarra protection principles.

Given section 4AA of the PE Act, which requires the Head of DELWP to have regard to the principles in exercising his functions, the Panel disagrees with the Proponent's submission that the role of the protection principles is limited to guiding the YSP. The protection principles play a broader role in guiding decision making about Yarra River land, including under the PE Act. The principle of partnership with the Traditional Owners is paramount throughout the YRP Act, its principles and surrounding policies. This principle is of fundamental importance to the success of these related policy projects, and it would be inappropriate to have no regard to the principle until such time as subordinate plans are approved.

The submissions indicate that, despite best efforts, this project has not been developed with the partnership and representation of the Traditional Owners that is anticipated by the Yarra River Protection Principles. The submissions establish the Wurundjeri Woi wurrung CHAC have been involved, however the extent of involvement appears to be equal to any other key stakeholder. The Panel considers this is not the approach that is anticipated by the YRP Act. The YRP Act clearly

Page 44 of 115

contemplates an elevated role for the Traditional Owners in decision making affecting Yarra River land.

The Panel considers that there is a threshold issue to determine before the Amendment is further progressed - namely, whether it is appropriate on cultural grounds to continue with the proposal at this location. It is imperative that Parks Victoria, Council and the Proponent initiate discussions with the Wurundjeri Woi wurrung CHAC to establish a true partnership approach aimed at resolving this threshold issue. Considering DELWP's stated role in the CVS of determining how information from it can be used and outcomes implemented, it is important that relevant DELWP officers are also included in discussions to guide the desired strategic outcomes of this site in terms of cultural and Traditional Owner views.

The Panel accepts that a CHMP is a 'suitable vehicle' to drive further consideration of the management of cultural heritage in this area. To the extent that there may be limitations in how the AH Act deals with intangible Aboriginal cultural heritage sites as opposed to intangible Aboriginal cultural heritage knowledge, the Panel considers the wider policy landscape permits a broad interpretation of the two Acts and their interaction, such that a process similar to a CHMP could potentially be appropriate to deal with all the cultural heritage values identified by the CVS.

However, the Panel does not agree that cultural heritage considerations can and should be deferred to a CHMP process. While the Panel accepts the Proponent's submission that there is opportunity for review at the Victorian Civil and Administrative Tribunal under the AH Act for any disputes regarding non approval of a CHMP, the Panel considers a more appropriate approach, and one that is more consistent with the existing and emerging policy and legislative framework, is for high level discussions to precede the commencement of a CHMP to determine whether the values represent a fatal impediment to the project proceeding, or if a mutually beneficial outcome can be achieved through a CHMP.

The Panel acknowledges an Amendment is not a statutory authorisation under the AH Act requiring prior approval of a CHMP. A planning permit however is a statutory authorisation requiring prior approval of a CHMP. Given the nature of this Amendment and the Incorporated Document, being more akin to a planning permit, the Panel considers there to be strong policy grounds for a CHMP to be approved prior to adoption of the Amendment. Likewise, it would be appropriate to ensure the Amendment is only adopted if it is consistent with the approved CHMP.

For these reasons, the Panel considers discussions between Parks Victoria, Council, the Proponent, DELWP and the Wurundjeri Woi wurrung CHAC need to occur imminently to determine if a suitable outcome can be achieved which respects culture and country, and realises potential opportunities for the Wurundjeri Woi wurrung from this Project. If discussions indicate mutual support for the proposal, and a CHMP is considered a suitable next step, then it should be approved prior to the adoption of the Amendment and Council should only adopt the Amendment if it is consistent with the approved CHMP.

Accordingly, the Panel has deleted the CHMP requirements from the Panel preferred version of the Incorporated Document. If, however, Council does not accept the Panel's recommended approach, then the requirement for a CHMP should remain in the Incorporated Document.

The Panel notes the Yarra Riverkeeper Association's submission that funding is required for the Wurundjeri Woi wurrung's involvement. The CVS has already been funded and would appear to have documented the cultural values to an extent appropriate for these discussions and so the

Page 45 of 115

Panel does not consider it necessary to recommend for further funding for such consultations (noting that this is outside the Panel's remit in any event).

### (v) Conclusions and recommendations

The Panel concludes:

- The process to date does not demonstrate a partnership approach has been undertaken with the Wurundjeri Woi wurrung CHAC, which would be consistent with the principles of the Yarra River Protection Act 2017.
- As a result, it is unclear whether the Amendment appropriately responds to the cultural heritage values of the land, the river and the surrounding area.
- Discussions between Parks Victoria, Council, the Proponent, DELWP and the Wurundjeri Woi wurrung CHAC need to occur imminently to see if the matter can be resolved.
- The Panel recommends that a CHMP, if appropriate, should be approved prior to the adoption of the Amendment and Council should only adopt the Amendment if it is consistent with the approved CHMP.
- If Council does not accept the Panel's recommended approach, then Council should reinstate the requirement for a CHMP in the Incorporated Document.

The Panel recommends:

Before adopting the Amendment, Council facilitates discussions between itself, Parks Victoria, the Proponent, the Department of Environment, Land, Water and Planning and the Wurundjeri Woi wurrung Cultural Heritage Aboriginal Corporation to determine whether an appropriate outcome can be achieved for the site through a Cultural Heritage Management Plan process.

Amend the Treetop Adventure Park 340-360 The Boulevard, Ivanhoe East September 2020 Incorporated Document, as shown in the Panel preferred version in Appendix D, to:

Remove the requirement for a CHMP as this should be concluded prior to Council
adopting the Amendment.

## 4.2 Historic heritage values

### (i) The issue

The issue is whether the Amendment appropriately deals with historic heritage values.

#### (ii) Background

#### **Planning Scheme**

Heritage Overlay HO134 applies to Yarra Flats 340-680 The Boulevard, Eaglemont. Tree controls apply under this Heritage Overlay.

### Banyule Thematic Environmental History, 2018

The Banyule Thematic Environmental History, 2018 prepared for Council, identified twelve historical themes for the Banyule area. Relevant themes included:

- Wurundjeri Country
- Colonial settlement
- Recreation and sport

Page 46 of 115

- Parks, gardens and urban landscape
- The artistic landscape
- Conserving the waterways and bushland.

#### (iii) Submissions

Four submissions raised concerns the proposal would compromise the heritage value of the park and was not respectful to the significance of the area to the Heidelberg School of Artists.

Ms Roberts implored the Panel to read the Banyule Thematic History and, referring to the Victorian Civil and Administrative Tribunal case for the Banyule Homestead, submitted this area had the potential to deliver something more significant on the education and heritage front which would create a greater tourism opportunity. Ms Roberts also raised issues with potential impact on viewlines that showed the landscape as it had been viewed historically by the Heidelberg School of Artists.

Council provided a copy of its internal heritage advice which had raised no concerns regarding the proposal on heritage grounds.<sup>20</sup> This conclusion was on the basis the development would not involve any tree removal, would be substantially obscured by trees and concealed from the main access road. Further, the advice considered that the limited built structures proposed should blend in visually and bright colours should be avoided. The heritage advice identified an opportunity to pay homage to Heidelberg artists through appropriate naming of platforms and the like.

#### Discussion (iv)

The Panel does not consider either the thematic study or the case involving the Banyule Homestead demonstrate the proposal is incompatible with the historic values of the site or the area. Whilst there may be other opportunities for educational activities to occur on the site, these are not before the Panel and would not necessarily be mutually exclusive to the proposal being considered.

The Panel accepts the heritage advice from Council, however notes the acceptability of the proposal appears to be based on an assumption that key viewlines will not be interrupted by either gaps in the canopy or the use of bright colours in the development. The Panel considers that mention of these aspects should be included in the Incorporated Document to ensure that potential impacts are avoided.

The Panel notes the suggestion for historic naming to pay homage to the Heidelberg artists and commends this idea to the Proponent to consider.

#### Conclusion and recommendations (v)

(V)	Conclusion and recommendations	
	nel concludes: Subject to the following recommendations, the Amendment appropriatel historic heritage values.	y respects
<sup>20</sup> Docur	ment 128	Dags 47 of 115
		Page 47 of 115

tem: 5.2	Attachment 1: Banyule Planning Scheme Amendment C107	Planning Panel Report
		19 August 2021

Banyule Planning Scheme Amendment C107bany   Panel Report   19 August 20	Bany	yule Planning	Scheme Amendme	nt C107bany	Panel Report	19 August 202
--	------	---------------	----------------	-------------	--------------	---------------

#### The Panel recommends:

Amend the Treetop Adventure Park 340-360 The Boulevard, Ivanhoe East September 2020 Incorporated Document, as shown in the Panel preferred version in Appendix D, to:

- Amend condition 6.2 to include a requirement for the administration area that any painted or coloured structure surfaces are to be finished in muted tones
- Amend the pruning condition to ensure any necessary canopy pruning does not interrupt the key historic viewlines.

Page	48	of	11	15

#### 5 **Ecological values**

#### 5.1 Background

#### **Exhibited material**

The following reports were exhibited with the Amendment:

- Flora and Fauna Assessment, Native Vegetation Impact Assessment and Land Management Plan, Yarra Flats TreeTop Adventure Park, Ivanhoe East (Practical Ecology, December 2018) (the exhibited Flora and Fauna assessment)
- Arboricultural Tree Health and Hazard Assessment [2018 update], TreeTop Adventure Park Yarra Flats, Ivanhoe East (Russell Kingdom, 2018)
- Native vegetation removal report (DELWP generated report, 9 November 2018)
- Biodiversity impact and offset requirements report (DELWP generated report, 28 July 2016).

#### Peer reviews

Council commissioned the following peer reviews to assist their assessment:

- Peer review Arboricultural Tree Health and Hazard Assessment of the proposed tree top climbing and adventure facility by Ecoline (Arborist Reports Australia, 2 June 2021)<sup>21</sup>
- Peer review of ecological reports for the proposed Banyule Planning Scheme Amendment C107bany for a Treetops Ropes Course Development, Ivanhoe East, Victoria (Ecology and Heritage Partners, 8 June 2021).22

#### Updated reports

The Proponent circulated the following updated reports in response to submissions, peer review and more recent data:

- Addendum to the Flora and Fauna Assessment, Native Vegetation Impact Assessment and Land Management Plan, Yarra Flats TreeTop Adventure Park, Ivanhoe East Report (24 March 2021) (the March Addendum)<sup>23</sup>
- Flora and Fauna Assessment, Native Vegetation Impact Assessment and Land Management Plan, Yarra Flats TreeTop Adventure Park, Ivanhoe East (Practical Ecology, June 2021) (the 2021 Flora and fauna assessment).24

### **Expert evidence**

Parties called the following experts:

- Proponent:
  - Mr Kern of Practical Ecology on ecology, flora and fauna
  - Mr Patrick of Open Space Management on arboriculture
- RCSH:
  - Professor White of the University of Melbourne on soil science
  - Mr Daniel of Global Urban Forest on water and soil health

21	Document	56

Document 57

Document 61

Document 60

Page 49 of 115

- Professor Richards of McGregor Coxall on arboriculture
- Mr Gentle
  - Mr Lane of Nature Advisory on ecology.

### 5.2 Vegetation impacts

#### (i) The issues

The issues are whether:

- potential native vegetation losses have been appropriately calculated
- the Project proposal will result in an acceptable impact on native vegetation, including large old trees
- the Amendment has Amendment appropriately addressed potential impacts on native vegetation.

#### (ii) Relevant policies and guidelines

Clause 52.17 of the Planning Scheme aims to ensure no net loss to biodiversity as a result of removal, destruction or lopping of native vegetation. This is achieved through a three step process outlined in the *Guidelines for the removal, destruction and lopping of native vegetation* (DELWP, 2017a) (the Guidelines). The three step approach is described as:

- · avoid the removal, destruction or lopping of native vegetation
- minimise the impacts on vegetation that cannot be avoided
- provide an offset to compensate for the biodiversity impact if a permit is granted to remove, destroy or lop native vegetation.

Clause 52.17 sets out permit requirements including application requirements as specified in the Guidelines. Offset requirements set out in Clause 52.17-5 require biodiversity impacts to be offset and for permit conditions to specify the offset requirement and the timing to secure the offset.

There are three assessment pathways provided by the Guidelines, based on the location of the vegetation to be removed. Under Clause 66.02 DELWP are a recommending referral authority for any applications in the Detailed Assessment Pathway (most comprehensive).

Application Requirement 9 under the Guidelines requires:

An offset statement providing evidence that an offset that meets the offset requirements for the native vegetation to be removed has been identified, and can be secured in accordance with the Guidelines.

A suitable statement includes evidence that the required offset:

- · is available to purchase from a third party, or
- will be established as a new offset and has the agreement of the proposed offset provider, or
- can be met by a first party offset.

The Guidelines provide example permit conditions.

## (iii) Background

### **Exhibited Flora and Fauna Assessment**

The exhibited Flora and Fauna assessment identified the activity area vegetation as being Floodplain Riparian Woodland EVC in moderate condition dominated by large river red gums

Page 50 of 115

## Item: 5.2 Attachment 1: Banyule Planning Scheme Amendment C107 Planning Panel Report, 19 August 2021

approximately 20 metres tall. There were some native understorey trees and shrubs with a high cover of exotic shrub species. The EVC is endangered, and the habitat score was 0.39 with 15 large old trees.

No rare or threatened flora were identified or expected to occur in the study area due to the highly modified nature of the vegetation and high weed cover.

In accordance with the Guidelines, the proposed vegetation removal requires a detailed assessment.

The exhibited Flora and Fauna assessment identified a small area of remnant vegetation required to be removed to allow for the administration building with the nearest tree being retained in decking (defined as the construction zone). In the remainder of the site (defined as the modified conservation zone and fuel modified conservation zone) no vegetation or tree removal was proposed, only pruning and dead wooding.

In terms of calculating the proposed loss for the purpose of the DELWP Guidelines, the report assumed 100 per cent loss of the existing biodiversity score for the area of the administration building and 50 per cent loss of the existing biodiversity score for the remainder of the activity area.

This resulted in a proposed removal of 0.489 hectares of native vegetation for the purposes of the Guidelines. These calculated native vegetation impacts required the following offset:

- 0.184 species of habitat units of habitat for the grey-headed flying fox
- 0.204 species units of habitat for pink mountain correa
- · no trees were required to be offset.

Further investigations revealed evidence of an error in the DELWP model causing pink mountain correa to appear outside of its natural range. Based on this, the report proposed not to consider offset requirements for this species.

An offset strategy was provided which advised offsets could be located either on land owned by the landholder (first party offsets) or on land owned by a third party (third party offsets). The strategy advised the site was ineligible for the provision of first party offsets because the site was on Crown land, managed by Parks Victoria and the size of the offset zone was likely to be too large for the site (requiring greater than 8 hectares of remnant vegetation). Instead, third party offsets were proposed and evidence of their availability was included with the report.

The following plans were recommended:

- Fauna Management Plan
- Construction Environment Management Plan
- Weed Management Plan.

Further recommendations dealt with indigenous planting, tree pruning methods and marking of zones prior to vegetation clearance.

#### March Addendum

The March Addendum included correspondence between Practical Ecology and DELWP regarding the modelling error relating to the pink mountain correa and resulted in a revised Native vegetation removal report issued 15 January 2019 by DELWP which only included the offset requirement for 0.184 species units of habitat for grey-headed flying fox.

Page 51 of 115

#### The 2021 Flora and Fauna assessment

The 2021 Flora and Fauna assessment was written in response to requests for further information from Council and DELWP after a planning scheme amendment application was made on 11 May 2018

In relation to native vegetation impacts, a summary of the native vegetation calculations, achieved by using the same method as the exhibited Flora and Fauna assessment, was provided as shown in Table 2.

Table 2 Summary of native vegetation removal calculations

Summary item	Result
Construction zone – assumes a complete loss of native vegetation (100 per cent)	0.029
Modified conservation zone and fuel modified conservation zone – assumes partial loss of canopy through dead wooding, mid and some understorey vegetation (50 per cent)	0.385
Number of large trees to be removed	0
Total extent of proposed removal	0.414 ha

Source: Adapted from Appendix 4 of the 2021 Flora and fauna assessment

In relation to offsets the report stated that:

If a permit is granted to remove the selected vegetation, a requirement to obtain a native vegetation offset will be included in the permit conditions. The offset must include the following requirements:

- 0.168 species of habitat units of habitat for Grey-headed flying fox
- 0 trees

The offset strategy advised that "at this point in time the required offset is not available for purchase on the Native Vegetation Credit Register". The strategy explained the challenge was that most of the mapped habitat for grey-headed flying fox had shifted to urban areas which creates difficulties in finding an offset for the species. The strategy stated "it is possible create an offset on public land through revegetation works and such work could be implemented in close proximity to the study site if appropriate and approved by Parks Victoria." The strategy considered this to be a superior option to third party offsets as they are often not in close proximity to the site of the impact. The strategy concluded:

If the option of a local revegetation project within Yarra Valley Park is acceptable and implemented there will need to be an effort made to determine an appropriate site with Parks Victoria, a revegetation project with long term maintenance meeting requirement standards would need to be designed and then implemented.

### (iv) Evidence and submissions

#### **Extent of impact**

Forty-five submissions raised concerns with the potential removal of native vegetation and trees.

Mr Gentle submitted the extent of vegetation removal was indeterminant and represented a 'blank cheque'. Mr Gentle submitted the Panel's role was to ensure the Incorporated Document provides suitable regulation to replace the planning controls which would otherwise apply. Referring to evidence of Mr Kern that 'not much' vegetation removal would be required, Mr Gentle submitted the Incorporated Document and Incorporated Plans as drafted do not contain

Page 52 of 115

any formal limitation on the amount of vegetation that could be removed. Further there was general uncertainty as to the amount of vegetation being sought to be removed.

Mr Kern gave evidence for the Proponent. His evidence was that the "actual physical impacts of the proposed self-guided high ropes course would be quite limited". He explained potential losses would arise from a need to:

- clear a limited area of the shrub layer for landing pads and zip line bases
- remove lower branches of trees to ensure no access out of hours
- clear safe pathways around tree trunks and through canopy by removing tree branches, tall understorey trees and shrubs.

Mr Kern stated considering the fairly open woodland, the need to remove vegetation to clear safe pathways would be minimal. Mr Kern was confident the current design and management approach would result in minimal native vegetation impact. He explained the 50 per cent loss of habitat score used to calculate the required biodiversity offset was the lowest possible loss in the model used by DELWP to calculate offset requirements. In this case, this would represent an overestimate of the actual impact of the proposal.

The Proponent submitted "the calculation of losses reflects the constraints of the software applied by DELWP to calculate losses for offsetting purposes. It does not reflect the reality of the use". The Proponent emphasised that it was important "not to confuse the extent of 'loss' calculated for offset purposes, with the actual impact of the course".

Mr Patrick gave evidence for the Proponent that of the 62 trees in the activity area, only 23 would need pruning which would be minimal.

Council submitted the extent of clearing of native vegetation was limited by the Incorporated Document's reference to be "in accordance with" the Flora and Fauna assessment and was unlikely to result in significant impacts.

Council advised DELWP had agreed that defendable space was not required as there were no residential uses proposed.

Mr Gentle called Mr Lane to give ecological evidence. Mr Lane considered the Flora and Fauna assessment had correctly assessed impacts on native vegetation in accordance with Clause 52.17 and the Guidelines. He gave evidence the removal or alteration of vegetation would significantly compromise the ability of the area to provide fauna habitat and habitat linkages in the Yarra Valley vegetation corridor.

The Proponent submitted that, in the context of the North East Link Project (NELP), it was ironic that this proposal was considered contentious from an ecological point of view, given that Mr Lane's evidence in that case was supportive of a total loss of 52 hectares of vegetation.

Council referred to Mr LeBel's (of Ecology & Heritage Partners) review of the exhibited Flora and Fauna assessment which concluded it adequately addressed the relevant application requirements under Clause 52.17, with the exception of the offset requirements. Mr LeBel's peer review referenced the modelling error for the pink mountain correa, but concluded that in order to comply with the Guidelines, written approval from DELWP Secretary is required to seek a variation from the existing offset obligations.

Mr Kern gave evidence the March Addendum including the updated Native vegetation removal report obviated the need for such approval as pink mountain correa offsets were no longer required.

Page 53 of 115

#### Offsets

Mr Kern gave evidence the offset requirements for the proposal were minimal and limited to 0.168 species units of habitat for grey-headed flying fox. He reiterated that offsets were currently unavailable but advised he believed they would be achievable either through such credits becoming available in the future, or through creating offsets on public land with the approval of Parks Victoria or appropriate public land manager.

#### **Incorporated Document changes**

Council's Final Incorporated Document proposed changes to:

- truncate the name of the Flora and Fauna assessment
- specify Chapters 8 and 9 of the 2021 Flora and Fauna assessment in Clause 5.0 and condition 6.12
- make minor changes to the vegetation removal condition to ensure it was limited to native vegetation.

The Proponent's Final Incorporated Document proposed slightly amended wording to condition 6.12 'Vegetation removal', to:

- include the potential for written approval of the Responsible Authority to permit further native vegetation clearance
- ensure vegetation removal is carried out in a manner to avoid lopping of trees containing hollows.

The Proponent also submitted the Incorporated Document should be amended to update the reference to the latest Flora and Fauna assessment of June 2021 throughout. Council agreed. The Proponent did not agree to Council's proposed change to specifically reference Chapters 8 and 9 of the Flora and Fauna assessment in Clause 5.0, submitting the clause should refer to the document in its entirety for the purpose of the Incorporated Plans. The Proponent agreed to the reference in condition 6.12.

## (v) Discussion

Submissions and evidence regarding habitat values is discussed in Chapter 5.4.

This Panel was not involved in the NELP and can only assess this proposal on what is before it. That is to say, the Panel makes no comment as to the veracity of Mr Lane's evidence in the context of previous evidence. Noting the amount of vegetation loss for the NELP and acknowledging the amount of vegetation loss for other projects, the Panel considers the potential loss of native vegetation for this proposal to be minimal and to be a locally significant impact only.

The Panel disagrees that the amount of potential vegetation loss is indeterminate however considers the Incorporated Document could specify the maximum potential vegetation loss for ease of reference, transparency and to provide reassurance to the community. The Panel therefore disagrees with the Proponent's proposed wording allowing further removal with written approval of Council.

The Panel accepts that defendable space is not required.

The Panel agrees the approach to calculating native vegetation losses is appropriate, consistent with the Guidelines and likely to overestimate the impact. The Panel accepts the evidence and documentation that specific species offsets for the pink mountain correa are not required.

Page 54 of 115

In relation to trees, the Panel considers there may have been some confusion arising from these calculations as to the potential removal of trees. The Panel is satisfied that no trees are required to be removed to facilitate the proposal. Trees are further discussed in Chapter 5.3.

Unlike the exhibited Flora and Fauna assessment, which included evidence of available offsets, the Panel does not consider the offset strategy provided in the 2021 version adequately addresses Application Requirement 9 for an offset statement. Although the possible options presented sound feasible, the lack of certainty and detail falls short of the requirements. Considering the Incorporated Document will 'switch off' other planning controls, it is important this issue is resolved and that the 2021 Flora and Fauna assessment is updated prior to adoption of the Amendment.

As DELWP are a recommending referral authority for permit applications in the detailed assessment pathway, the Panel considers it appropriate for the offset statement contained within the updated report to be developed in consultation with DELWP, to the satisfaction of the Responsible Authority.

Consistent with the approach for a permit, the Panel considers the Incorporated Document should include a condition specifying the offsets to be provided and preventing any native vegetation removal until evidence of secured offsets is provided. The Incorporated Document should also include the requirement for an offset management plan which would outline management commitments for the offset site consistent with the Guidelines. The Panel notes such a permit condition was anticipated by the 2021 Flora and Fauna assessment.

The Panel has suggested wording for these conditions consistent with this intent in Appendix D.

Whilst the Panel appreciates that Council was attempting to be more specific by referencing Chapters 8 and 9 of the Flora and Fauna assessment in Clause 5.0, the Panel prefers the Proponent's approach to refer to the complete document. Considering Chapter 6 of the Flora and Fauna assessment largely addresses Clause 52.17, the Panel considers it appropriate for the vegetation removal condition at 6.12 to either reference Chapter 6 as well or to reference the whole report. The Panel has recommended the whole report be referenced as originally exhibited.

The Panel agrees to specifying that condition 6.12 relates to 'native' vegetation as opposed to all vegetation and considers the heading should also be updated.

The Panel otherwise agrees with the minor wording changes recommended by Council in its Final Incorporated Document.

#### (vi) Conclusions and recommendation

The Panel concludes:

- The approach used by Mr Kern was appropriate and would have overestimated the potential vegetation losses.
- The proposal will result in a loss of native vegetation, but that loss is considered to be acceptable
- The issue of offsets needs to be resolved prior to the adoption of the Amendment.
- The Incorporated Document should require evidence of offsets having being secured prior to the removal of any native vegetation.

Page	55	of	115

#### The Panel recommends:

Amend the Flora and Fauna Assessment, Native Vegetation Impact Assessment and Land Management Plan, Yarra Flats TreeTop Adventure Park, Ivanhoe East (Practical Ecology, June 2021) to:

 Provide a detailed offset statement that addresses Application Requirement 9 of the Guidelines for the removal, destruction and lopping of native vegetation (DELWP, 2017a), in consultation with DELWP and to the satisfaction of the Responsible authority.

Amend the Treetop Adventure Park 340-360 The Boulevard, Ivanhoe East September 2020 Incorporated Document, as shown in the Panel preferred version in Appendix D, to:

- Update references to the final Flora and Fauna Assessment, Native Vegetation Impact Assessment and Land Management Plan, Yarra Flats TreeTop Adventure Park, Ivanhoe East to the final version (date to be determined)
- Amend the wording of the Vegetation Removal conditions to:
  - a) Specify the maximum native vegetation loss and to delete the potential for further written approval from the Responsible Authority
  - b) Specify the offsets required to be provided
  - Require evidence of a security agreement for all offsets, including an offset management plan, prior to the removal of any native vegetation.

#### 5.3 Trees

#### (i) The issues

The issues are whether:

- the trees are suitable for the proposed use
- the Visual Tree Assessment method was appropriate to determine tree health and suitability for this purpose
- the Amendment appropriately deals with potential impacts on trees.

#### (ii) Background

The Tree Health Hazard Arboriculturalist Report provided the following findings:

- there was no evidence of soil compaction and no usage that would compact the soil
- all trees surveyed were suitable for retention and the proposed purpose
- some trees (approximately 11) required removal of deadwood
- there are a few selected trees with visual defects requiring minor branch (less than 100 millimetre in diameter) removal. Despite these defects, each of these trees is considered to pose an acceptable level of risk
- the works would be minor pruning of vegetation to maintain or improve health or appearance and would require a permit under the ESO4
- annual inspections (including removing apparatus) should be carried out to mitigate potential risk of future problems
- it may be necessary to move the apparatus either up or down the tree trunk every three
  years, to ensure that the point of contact is not weakened and there is not an increased
  level of risk of failure
- extra inspections should be carried out after extreme weather events

Page	56	of	115

- no trees will be removed
- existing weed species need to be managed
- the only works to trees would be removal of deadwood and possibly a small branch to
  ensure line of sight of the course
- · two trees with hollows were identified, one which provided parrot habitat
- compaction on footpaths and trails will occur due to the proposed activities. This could be managed through leaf mulch, woodchip mulch or gravel and would be guided by Parks Victoria requirements
- Tree 1 (the Home Tree) is at most risk of compaction and will be protected by a deck which will allow infiltration and be constructed to avoid impact to roots
- TPZ not required
- any crown reduction to comply with AS 4373-2007 Pruning of amenity trees (AS, 2007).

#### (jii) Evidence and submissions

#### Soil compaction and stress

In addition to tree removal, submitters were concerned about damage from the use including the removal of canopy and attachment of the ropes course and from the compaction of soil around the trees.<sup>25</sup> There was concern that public safety would override habitat considerations and tress would be excessively pruned for safety or insurance reasons.<sup>26</sup>

The RCSH raised concerns about the proposal's effect on tree health in the context of existing and historical stresses including compaction and major changes in hydrology. Referring to articles by Dr Greg Moore<sup>27</sup>, the RCSH submitted existing and potential increases in compaction could lead to limb shedding and tree failure. In support of this, RCSH submitted photographs of nearby fallen trees and stated all these trees had been subject to changes in hydrology, were protected from prevailing winds and illustrated very small root systems (being a result of stress).

Professor White gave evidence for RCSH there was lots of existing compaction which could be exacerbated by foot traffic in wet conditions. He stated critical soil properties indicates the potential for further compaction under dry conditions. He considered that soil compaction affects the ability of roots to penetrate the soil.

Professor White conceded that despite the encountered soil conditions, the vegetation seemed to be doing well and that there could be various reasons for this, including the well-watered nature of the site, however this was not conclusive as to the depth of the root profile. He stated, "the trees could thrive even though not particularly deep rooted".

Professor White described common compaction causes widely known in the grazing industry as tractors, sheep and cattle. He was unsure of the type of human visitation considered in this context but gave evidence that lots of people with shoes including high heels walking across wet soil would lead to further compaction.

Professor Richards of Coxall McGregor and Mr Daniel of Global Urban Forest provided a detailed and comprehensive joint written statement of evidence on water and soil health. The evidence

Page 57 of 115

For example, submitters 26, 30, 38, 42 and 71, 73 and 169

<sup>26</sup> Submitter 133

<sup>&</sup>lt;sup>27</sup> Dr Greg Moore, the inaugural president of the International Society of Arboriculture, Australian Chapter.

observed that urbanisation increased impervious ground cover and resulted in the funnelling of surface water, leading to increased problems such as flash flooding, groundwater depletion and urban tree fall risk.

Mr Daniels identified that the water cycle is an often-overlooked element of soil and tree health and that the "poor soil health conditions at site had led to soil borne disease and tree decline". He considered that the soil compaction at the site was showing the results of historic impacts which would be affecting tree health. He agreed his visual tree assessments (VTA) would align with those of the arboriculturalists, however he expressed concerns that the method of a VTA does not assist with assessing the underground health of the tree. Mr Daniels concluded that an ecosystems approach to the water cycle was required prior to considering if the trees on site could support the development.

Mr Patrick had no concerns regarding soil compaction. He stated that river red gums are extremely deeply rooted and adaptive to different soil conditions including flood and dry. He considered "fallen branch and leaf material add inaccessibility to most of the site but also contribute to requisite organic mulch" and gave evidence the fallen trees were outside the area of the proposed ropes course.

Considering tree health, structure and the attributes of *Eucalyptus* genus and river red gums in particular, Mr Leenstra's peer review of the Arboricultural Tree Health and Hazard Assessment (for Council) found "no reason why the installation of platforms, cables and a ropes course in the selected trees should not occur."

The Proponent submitted three arborists agree the nominated trees were suitable for the course. The Proponent clarified the additional trees surveyed by Mr Patrick were viewed to identify the capacity of the course to adapt to changes in the tree conditions overtime.

The Proponent provided a summary document of its Operational Management Practices (OMP) which advised fencing is only used if requested by the public land manager on ecology grounds. In this case it's anticipated general public will be able to wander on existing paths under the ropes with signage reminding people not to digress from designated pathways. The outlined OMP also included the implementation of an Environmental Management Plan which is to cover design, construction and operational aspects with respect to the natural environment, including outlining timeframes and responsibilities.

Mr Patrick gave evidence he largely agreed with the findings of the exhibited Arboriculture report and considered minor differences of opinions on individual tree attributes allowable.

The Proponent and Council referred to Mr Leenstra's peer review which considered the VTA was an appropriate method which considered root issues and that the existing mature trees were a testament to the resilience of this tree species in the face of stress. Mr Leenstra's view was the examples of fallen trees were a result of wind throw in an area separate from where the Proposal was planned. Mr Leenstra's peer review found no evidence of major limb or tree failure in the activity area.

Council submitted the concerns raised about the VTA was at odds with the wide acceptance of this method of tree assessment by "many a VCAT, panel and advisory committee proceeding".

#### **Incorporated Document**

Mr Leenstra's peer review made a number of comments on the Arboriculture Report including that:

Page 58 of 115

- TPZs are required and the TMPP needs to be specific to this
- the (immature) age of the trees meant some room to grow needed to be accounted for in the mounting of the infrastructure
- the trees are generally in good health, with minimal evidence of limb shed that is generally around the permitter where trees are exposed to wind shear
- additional detail of pruning is required where pruning is not required for arboriculture reasons (eg, lower limbs that may need to be removed to prevent unapproved access)
- additional detail of the proposed attachment method is required (Mr Leenstra's
  understanding was the Proponent will adopt arboriculture best practice by avoiding using
  nails or bolts to mount the platform. He mentioned an example of an attachment
  method which requires no spikes penetrating the tree)
- in his experience, where a minimal amount of spikes or nails have been used, there is no
  evidence of associated tree decline. He attributed this to the resilience of trees and, in
  particular, eucalypts
- there is a trade off between public safety and tree health with public safety paramount
- there is a preference for arboricultural best practice and if these methods are available, they should be used.

Mr Patrick provided the following comments on the exhibited Incorporated Document:

- TPZs are not relevant in the forest context where roots are inter-twined, although they
  might be relevant for single freestanding trees or small groups. TPZ are more applicable
  to building sites and essentially relate to potential construction in close proximity and
  potential root loss
- no scaffolding will be used in set up (Condition 6.7 (g))
- no roots over 25 millimetres will be severed (AS 4970) (Condition 6.10 (b)(iii))
- fencing is not relevant as it just adds unnecessary site activity and traffic (Condition 6.10(d))
- weeds will be removed (Condition 6.11)
- deadwood and over-extended limbs may need pruning (Condition 6.12)
- there will be no vehicles on site, the physical impacts on ground will be minimal (Condition 6.26).

Mr Kern gave evidence the nature of the proposal required a nuanced approach to tree management, balancing the requirements of the Australian Standards with the particular site objectives to retain as much habitat value as possible. An example was the pruning of limbs or deadwood – the Australian Standards dictated limbs should be cut at the collar, whereas ecological outcomes may be better served if limbs were cut to allow the retention of any useful hollows and for cuts to be ragged, which might accelerate natural processes to create new hollows.

In response to submissions and evidence, Council proposed the following changes in its Final Incorporated Document:

- at Condition 6.7, a TMPP to be prepared:
  - to the satisfaction of the public land manager (whilst still being approved by the Responsible Authority)
  - by both an arborist and ecologist submitting it was important to have a breadth of experience
- at Condition 6.8, for the TMPP to include and provide for:

Page	59	of	115

- the management of trees to be 'generally in accordance with' the Australian Standard to allow arborists to use their judgement but use the standard as a base
- punctures to be avoided
- any recommended down time for particular trees to be rested
- measures for tree protection and identification of trees requiring a tree protection zone – in the face of differing evidence on the need for TPZ, allows project arborist to determine
- details for how root systems are to be managed (removing allowance for them to be impacted)
- details of the extent of canopy works
- deleted the requirement for details of pruning to reference the Australian Standard and relocated the 15 per cent canopy rule
- the TMPP to have regard to the recommendations in Chapters 8 and 9 of the 2021
   Flora and fauna assessment.
- at Condition 6.13, Pruning:
  - to provide some latitude for pruning to be generally in accordance with the AS, subject to the desirability to avoid tree hollow removal to the satisfaction of the responsible authority
- · at Condition 6.14, Extent of pruning:
  - to restrict pruning to the removal of deadwood and minor weight reduction unless in accordance with the TMPP.

Responding to and building on the above changes, the Proponent proposed the following additional changes:

- at Condition 6.8, for the TMPP to include and provide for:
  - the management of trees to be 'generally in accordance with' the Australian Standard and the recommendations of Chapters 8 and 9 of the 2021 Flora and fauna report – relocating this to the first sub-clause.
  - the inspection of tree hollows prior to the construction process.
- at Condition 6.11, Vegetation removal
  - for vegetation removal to avoid lopping of trees containing hollows.

Friends of Banyule submitted changes to the Incorporated Document to achieve the following:

- ensure deadwood and hollows remain on site as much as reasonably practicable.
- limit compaction as much as possible by providing boardwalk pathways.
- for all tree pruning to be limited to 15 per cent and to be supervised by an approved arborist.

Ms Roberts submitted changes to the Incorporated Document to ensure a well mulched area was provided near the Administration Office to limit compaction.

### (iv) Discussion

The Panel accepts the evidence and submissions that VTA are a well-accepted and appropriate method for tree assessment. The Panel accepts the evidence of the arborists who have assessed all trees on site that the trees are suitable for the proposed use.

The Panel accepts submissions and evidence that soil compaction may in some instances affect tree health. It is hard to imagine what the proposal will bring in terms of people viewing the activities from the ground. The image of hordes of people traipsing the area in boots or high heels

Page 60 of 115

is disconcerting. The Panel considers this unlikely based on the limited existing trails (which the Proponent has indicated will be stuck to) and the high level of weed cover – which when removed, will be replaced by plantings which would be in the Proponent's interest to protect. Further the existing and likely continued level of leaf litter or other mulch can assist in natural processes to improve the soil. In addition to this, Melbourne Water's planned wetland system will increase flooding of the area directly below the ropes course – further deterring high numbers of people walking around the site off the tracks. To the extent the activity area will be accessible to the general public to walk around – it is already and would continue to be if the proposal did not proceed (acknowledging the abovementioned limitations of dense weed cover and limited trails).

The Panel does not consider it necessary at this stage for the proposal to provide boardwalk pathways, on account of the intention to use existing trails. Boardwalks should be considered, if necessary and desirable, in conjunction with Melbourne Water as part of their planned wetland improvements. The Panel considers the decking to be provided around the Administration Office will address Ms Roberts concerns regarding compaction in this area.

The Panel considers monitoring of trees, consistent with the Arborist Report, is required. Monitoring should be holistic and include consideration of soil health and its potential to impact tree health. Outcomes from this should inform any additional mitigation measures required.

The Panel considers the pruning requirements suggested by Friends of Banyule are covered in Council's Final Incorporated Document.

The Panel accepts evidence that this environment has changed and been subject to many stresses over time, including as a result of urban development significantly changing the natural water regime. This is not a pristine environment. Melbourne Water's planned wetlands will help to address some of these issues.

In relation to the additional trees surveyed by Mr Patrick for contingency measures, the Panel notes the 2021 Flora and Fauna assessment has been very specific in assessing the impact of the proposed course design to satisfy the native vegetation removal requirements. Any contingency outside of this will need to re-consider such requirements afresh.

The issue of public safety from falling trees or limb drop is discussed in Chapter 7.4.

In relation to the proposed changes by Council and the Proponent, the Panel accepts all of the changes proposed. In addition to these, the Panel considers it appropriate for the TMPP to include:

- · a monitoring regime including:
  - annual monitoring
  - periodic monitoring after severe weather events (including storms and prolonged periods of wet or dry conditions)
  - and potentially 3-year reviews to be more detailed than annual inspections, to directly inform the necessary relocation of apparatus
- consideration of arboricultural best practice in designing and choosing apparatus to attach platforms and structures such that the use of punctures is further avoided.

The Panel accepts it would be a good outcome for any severed limbs or hollows to remain on or nearby the site as much as reasonably practicable to provide habitat and other benefits.

The Panel has suggested wording for these conditions consistent with this intent in Appendix D which may be refined further by Council.

Page 61 of 115

The Panel recognises an Environmental Management Plan as outlined in the Proponent's submission is also a standard operational procedure for these courses. The Panel considers that given the high level of interest in the proposal and the Yarra Flats park, Council and the Proponent may consider it appropriate for the Incorporated document to outline this management plan as well.

#### (v) Conclusions and recommendations

The Panel concludes:

- VTA are a well-accepted and appropriate method for tree assessment.
- The identified trees are suitable for the proposed use.
- The potential impact of increased soil compaction needs to be considered in the context
  of the existing conditions, planned wetland construction and existing ability for the
  general public to access the site.
- Any additional trees to be used that have not been assessed in the Flora and Fauna assessment will need a separate assessment and approval process.
- Subject to the proposed and recommended changes, the Incorporated Document will appropriately respond to issues relating to trees.

The Panel recommends:

Amend the Treetop Adventure Park 340-360 The Boulevard, Ivanhoe East September 2020 Incorporated Document as shown in the Panel preferred version in Appendix D to:

- Make changes to tree controls in line with the Proponent's final version of the Incorporated Document.
- Add a requirement for the Tree Management and Protection Plan to include:
  - a) a monitoring regime
  - b) consideration of arboricultural best practice in designing and choosing apparatus to attach platforms and structures such that the use of punctures is further avoided
  - on site or nearby retention of any severed limbs, deadwood or hollows of trees.

### 5.4 Habitat impacts

#### (i) The issue

The issue is whether the Amendment appropriately deals with potential loss and disturbance of fauna habitat.

#### (ii) Evidence and submissions

Ninety-two submissions raised concerns with the potential impact on habitat and wildlife including impacts from tree pruning, and human activity increasing noise.<sup>28</sup> Specific species of mention included the powerful owl. Submitters stated these trees provided habitat which was even more

28	For	example	e:	submissions	75,	83	and	9	94
28	For	example	e.	submissions	75,	83	and		9

Page 62 of 115

## Item: 5.2 Attachment 1: Banyule Planning Scheme Amendment C107 Planning Panel Report, 19 August 2021

valuable considering the impacts of the NELP.<sup>29</sup> The Warringal Conservation Society submitted pruning of trees would diminish wildlife habitat value.

Mr LeBel's peer review recommended the Incorporated Document include the requirement for a FMP, to which Council and the Proponent agreed. Mr LeBel recommended such FMP include provisions for ongoing monitoring of the use of the activity area by fauna and mitigation measures such as salvage or relocation, should these species occur.

The Warringa Conservation Society submitted powerful owls use the activity area and without targeted surveys, the importance of the site to them cannot be assumed. Mr Gentle submitted that powerful owls would be at greater risk of extinction if the proposal proceeds. Mr Gentle based this conclusion on the potential impact on trees including the practice of dead wooding and removing unsafe limbs which could result in the removal of existing hollows or potential future hollows. Mr Gentle's submission referenced Mr Kern's evidence that it would typically take up to a hundred years for a hollow to reach the minimum required depth of 500 millimetres for a powerful owl to lay eggs and roost.

In addition to potential future roosting habitat, Mr Gentle submitted habitat disturbance of other species would limit the use of the activity area by the powerful owl for hunting at night.

Mr Kern gave evidence the degraded nature of the site limited the potential use by fauna. However he conceded "the large trees on the site represent an important habitat value that is threatened across Yarra Valley Park, metropolitan Melbourne and beyond". He stated there was no formal research to provide insight into the potential for impacts from the ropes course on hollow dwelling species, but his opinion was that it was possible this activity would cause arboreal mammals and birds to find the potential habitat less desirable or even unusable. Mr Kern considered however that in the context of available habitat across the Yarra Flats park and proposed mitigation in the form of a nest box program and FMP, the potential minimal impacts should be adequately compensated.

Mr Kern's view was the FMP should guide the salvage and translocation process and provide for ongoing monitoring of tree hollows.

Responding to concerns about powerful owls, Mr Kern's evidence was that powerful owls are quite successful in urban Melbourne, feasting on possums and flying foxes and hunting across large areas of land (600-800 hectares in an urban context compared with 6000 hectares in natural forest). Mr Kern stated there was no evidence that any suitable roosting or breeding sites exist in the activity area which would instead only likely be useful as hunting territory, similar to most of urban Melbourne.

Mr Kern responded to submissions that noise made by people on and along the course would cause significant disturbance. Based on his experience at similar ropes courses, the level of noise created by users would be relatively minimal. He explained that nerves and concentration would likely cancel the urge for course users to scream. Despite this, he recognised that such noise would potentially impact on fauna.

Mr LeBel's inspection identified one hollow in the course trees. Mr Patrick's inspection identified no large hollows suitable for fauna within the trees of the designated course.

29	For example see submission	77	and that	of the	Warringal	Conservation	Society

Page 63 of 115

In relation to the requirement for a FMP, Council and the Proponent were in agreement of the final wording being:

A Fauna Management Plan (FMP) to the satisfaction of the public land manager, must be submitted to, and approved in writing by, the Responsible Authority. When approved the FMP will form part of this Incorporated Document. The FMP must address the requirement for ongoing monitoring of the site by both significant and locally occurring fauna, as well as measures to mitigate impacts to individuals/populations should these occur.

Friends of Banyule submitted the Day 1 Hearing version of this clause should identify a responsible authority for fauna management and queried if that should be Council, Parks Victoria or DELWP.

One change that was made by the Proponent to Council's Day 1 Hearing version was for the FMP to be to the satisfaction of the public land manager (Parks Victoria) as opposed to the responsible authority. Council agreed in its Final version.

Mr LeBel's peer review suggested the Land Management Plan should include provision of nest boxes to ensure habitat availability is not reduced.

Mr Kern supported this to the extent it was based on a documented needs case. His evidence was that any nest box program should start with an assessment of existing hollows to determine species present who could benefit from such a program. A nest box program should then be designed in response to baseline conditions including provision for appropriate box design, to ensure temperature control, strategic location and ongoing monitoring. Mr Kern considered a nest box program could be included in the FMP. His evidence stated:

The FMP would need to be broader than just a nest box program of course, beginning with establishing objectives and process within an adaptive management framework, a monitoring plan, collecting baseline data, establishing thresholds for actions and developing then implementing appropriate actions.

Consistent with Mr Patrick's evidence regarding the shortcomings of strictly applying the AS for tree pruning, Mr Kern's evidence was that that pruning to strict arboriculture methods might not provide the best ecological outcome when alternate techniques could assist in creating future hollows.

Mr Lane's evidence was that the Flora and Fauna assessment failed to consider impacts on fauna and the role of the site in the context of the wider Yarra Valley vegetation corridor. In his evidence, the report had not adequately considered the impact of the removal of tree hollows, a rare fauna habitat resource, or the potential impact of visitation on fauna using hollows for shelter and breeding. Mr Lane considered this impact to be significant in the context of the lack of hollow-bearing trees in the remainder of the park and wider area. Mr Lane's view was that the habitat link function of this area, which was important for the persistence and re-establishment of fauna species in the area, would be compromised by the proposal.

Mr Lane's evidence concurred with that of Mr Kern that this particular project is not a threat to the powerful owl. Instead, species of most concern to Mr Lane included the swamp wallaby, hollow dwelling bird species such as rainbow lorikeets and cockatoos, and other bird species such as the yellow robin which may use the dense understorey for nesting sites. These bird species have a 'flushing distance', when faced with disturbance of 20 to 40 metres. Although Mr Lane conceded the swamp wallaby was not a threatened species, he considered it was a species that was "nice to have in an urban area", and he considered them locally and regionally significant.

Page 64 of 115

Mr Lane recommended the proposal be relocated to an alternate area where the combination of impacts would "not compromise biodiversity values and habitat links as strategically important as those in the Yarra Valley vegetation corridor".

Mr Lane considered that some species such as the swamp wallaby and powerful owl would still be able to use the site at night for hunting, however their desire to do so may be dependent on the existence of other species which may abandon the site due to the high level of human activity during the day.

In considering Mr Lane's evidence on habitat values, Council submitted the assessment of the habitat value of the area undertaken by Mr Lane was rather confined in that it did not assess potential habitat on the east bank of the river, or north of Banksia Street. It submitted that such areas were in the flushing distance of the birds of interest.

Ms Roberts considered the opening times should be dictated by dawn and dusk (allowing an hour either side) to minimise disturbance on fauna species.

Nine submissions were concerned that native vegetation and habitat removal required for the NELP made the area even more valuable and concerned impacts of the NELP would make the area unsuitable for the proposed use.

#### (iii) Discussion

The Panel accepts the evidence of Mr Lane and Mr Kern that the activity area is not currently important habitat for the powerful owl. The Panel also accepts the general consensus that there are either no or very few (less than three) hollows currently on site suitable for small fauna (such as powerful owls and parrots).

Mr Gentle's submission raised the importance of planning for future habitat for the powerful owl by ensuring opportunities for hollows to develop are not curtailed by the proposal. The Panel considers the proposed changes to the TMPP will assist in ensuring the AS are applied appropriately in the circumstances so that hollow creation may be assisted, mitigating the potential impact on future hollows.

The Panel considers the level of human disturbance may cause habitat disturbance to species such as common bird species and the swamp wallaby, which the Panel observed adjacent to the activity area on its site visit. This may impact on habitat connectivity to the extent that the activity area may be avoided during busy times.

The Panel appreciates the intent for the FMP to manage and mitigate potential unknown impacts on fauna, however it considers the current wording of the condition in the Incorporated Document could be improved. The Panel is concerned the FMP is to the satisfaction of the public land manager who did not participate in the Hearing or have the opportunity to comment – this should be resolved in the finalisation of the document.

Secondly, details of the role of the FMP are unclear from the condition. The details provided in Mr Kern's evidence quoted above are not included in the Flora and Fauna assessment that will become an Incorporated Plan. The FMP should monitor the 'use' of the activity area by significant and locally occurring fauna and to do so in a meaningful way, there would need to be an initial period of baseline monitoring to determine current usage of the activity area and its habitat (particularly any hollows). Such baseline monitoring could then confirm aspects such as whether:

• reduced opening hours linked to sunrise and sunset would be of benefit

Page	65	of	115

- hollow dwelling species are deterred from using the site, and if so, whether alternate habitat can be created adjacent to the site as an offset
- there are other human activities which could be managed to reduce impacts these may be out of the Proponent's control, but may be reported back to the public land manager for consideration.

The Panel has also suggested some minor wording changes to this condition to improve clarity.

In addition to updating the wording of the condition, the Panel considers it would be of benefit for the Flora and Fauna assessment, intended to become an Incorporated Plan, to be updated with further detail as to the intent, role and design of the FMP. Detail provided in Mr Kern's evidence is an appropriate starting point.

If the Responsible Authority chose not to accept the recommendation for baseline fauna monitoring of the site, the Panel considers reducing opening hours to an hour after sunrise, and closing hour to an hour before sunset, a reasonable mitigation measure for potential impacts on wildlife usage of the site.

#### (iv) Conclusions and recommendations

The Panel concludes:

- The proposal will likely result in reduced habitat use by local fauna species. The extent to which this use will be reduced and can be mitigated is unclear.
- An appropriately executed FMP, including baseline monitoring, will assist in understanding the extent and nature of impacts and informing appropriate management measures.
- The Flora and Fauna assessment should be updated to include detailed design for the FMP
- Prior to finalising the Incorporated Document, discussions should be had with Parks Victoria to ensure it is the appropriate body to approve the FMP.

The Panel recommends:

Amend the Flora and Fauna Assessment, Native Vegetation Impact Assessment and Land Management Plan, Yarra Flats TreeTop Adventure Park, Ivanhoe East (Practical Ecology, June 2021) to detail the intent, role and design of the proposed Fauna Management Plan consistent with Mr Kern's evidence.

Amend the Treetop Adventure Park 340-360 The Boulevard, Ivanhoe East September 2020 Incorporated Document, as shown in the Panel preferred version in Appendix D, to:

 Amend the Fauna Management Plan condition to improve wording and include the requirement for a Fauna Management Plan to require baseline and ongoing monitoring

### 5.5 Wetland impacts

#### (i) The issue

The issue is whether the proposal will negatively impact on the potential future ecological values of the Banksia Billabong.

Page 66 of 115

#### (ii) Evidence and submissions

Fifteen submitters<sup>30</sup> were concerned with the potential incompatibility of the proposal with the plans of Melbourne Water to re-water Banksia Billabong and construct wetlands.

Melbourne Water advised that it is currently planning works including construction of a new wetland to treat stormwater from Banksia Street Drain and to provide alternate water for Annulus Billabong and Banksia Street Billabong. The result of these planned works is that the billabongs will likely be inundated "more often and for longer periods of time". The 2013 Concept Plan included upgrade works to Banksia Billabongs and Annulus Billabong including boardwalks and bird hides. The Warringal Conservation Society submitted restoration of the Billabongs and bushland was a worthy goal in its own right which does not need to be linked to commercial operations in the area.

Mr Gentle submitted the billabong used to be "an incredible wetland paradise, with massive and spectacular birdlife including black swans", in his submission the proposal would destroy the opportunity for this ecosystem to be restored.

Submitter 94 identified that the area was significant as part of an ancient wetland system which could, with planned works, become a significant wetland area attracting the return of bird species.

Mr Kern considered that once constructed, these wetlands have the potential to attract a large number of migratory birds protected under the *Environment Protection and Biodiversity*Conservation Act 1999 (EPBC Act) and various international treaties. He gave evidence that there was "no direct conflict between the course and rewatering the wetlands but there is the issue of increased noise and activity from people using the carpark and course". He considered it likely the ropes course would deter birds from using rewatered billabong habitat over which the ropes course crosses. In his opinion, the majority of the rewatered and constructed wetlands would be distant from the activity area, but would likely be affected by existing urban noises such as traffic noise on Banksia Street and general noises of existing park users and their dogs. To this extent, Mr Kern stated the habitat values of the restored wetlands were already significantly compromised. Measures, such as strategic plantings, could in his view be used to mitigate the impacts of the urban surroundings on the new enhanced wetland habitat.

Mr Kern highlighted the expected benefits of the planned wetlands, including a reduction in weed cover (as native species more used to the ephemeral environment become more dominant) and an increase in frogs and birdlife. Mr Kern conceded the proposed course would affect a small area of this habitat. Referring to light detection and ranging (LiDAR) analysis, Mr Kern gave evidence that the activity area was over the deeper parts of the Billabong which would be less likely to provide migratory bird habitat than the shallower sections where structural plant habitats could grow.

Mr Kern noted that concerns the ropes course was incompatible with the planned wetlands was not shared by the Proponent, Parks Victoria or Melbourne Water.

30	For	example.	submissions 94	and	112
		cauripic,	3001111331011331		

Page 67 of 115

#### (iii) Discussion

It is difficult to assess the potential impact of the proposal on potential habitat to be created by the planned wetlands. It is unclear the type and quantity of habitat to be provided by these wetlands and the species that will be attracted to it.

The Panel accepts submissions and evidence that the proposal is likely to have an impact on the use of the wetland habitat directly under the ropes course. The Panel also accepts that increased visitation would result in further disturbance to the area. However this is to be considered in the context of the existing urban environment which brings with it traffic noise, human presence on pedestrian and bike trails and dogs. If the proposal were not approved, the 'no project' scenario does not involve fencing or quarantining this area of the park from park users, nor should it. The area would remain open to public, as it will if the proposal goes ahead. Access may be increased through the introduction of boardwalks – though it is unclear if these would transverse the activity area or be confined to the shallower wetlands proposed closer to Banksia Street. In any case, the environment could not be described as pristine or secluded.

The Panel takes some comfort in the support of the proposal by Melbourne Water and Parks Victoria. Melbourne Water's submission noted the original proposal was for the course to be smaller and located further south. Whilst support is maintained, Melbourne Water recommended conditions aimed at ensuring the Proponent appreciated and managed the increased risk of inundation for the site. These are discussed in Chapter 7.3.

The Panel considers once the wetland works have been completed and habitat benefits are realised, Melbourne Water and the public land manager may consider the level of additional habitat disturbance from the use is no longer desirable. At this stage, a strategic decision may be made requiring changes to the use or removal of the course. The temporary nature of the structures means they are readily removable and the lease means the proposal could cease in future if no longer considered appropriate for these reasons. This is not however something the Panel can conclude based on the evidence before it.

### (iv) Conclusions

The Panel concludes:

- The proposal will result in additional disturbance of the wetland habitat area directly below the ropes course and in some adjacent areas.
- This disturbance may reduce the utilisation of the area by potential future inhabitants including migratory bird species.
- The extent and consequence of this impact is unknown as the success of the planned wetlands in providing suitable habitat for such bird species is unknown.
- In the context of existing disturbances the cumulative impact is likely to be marginal.
   However, if considered greater at the time, there are readily available mechanisms for the use to be changed or removed.

## 5.6 Ecological value

### (i) The issue

The issue is whether the proposal will result in a net gain for the environment in the area consistent with the relevant Yarra protection principle.

Page 68 of 115

#### (ii) Relevant legislation

The YRP Act includes the following environmental principle:

There should be a net gain for the environment in the area of Yarra River land arising out of any individual action or policy that has an environmental impact on Yarra River land

#### (iii) Evidence and submissions

The RCSH strenuously submitted the proposal would result in a net loss for the environment in this area.

Parks Victoria submitted the proposed use was consistent with the purpose of the zone to provide public education and interpretation of the natural environment with minimal degradation of the natural environment or processes. Parks Victoria stated the lease would include requirements for weed removal and restoration to improve the significantly modified vegetation.

The Proponent submitted the site location was appropriate as it had not otherwise been identified for conservation or protection in the draft YSP and was not identified as a 'no go zone' for the NELP. It stated that potential impacts needed to be put into perspective. The Proponent submitted the main potential impact of daytime noise disturbance on habitat values needed to be considered in the context of the surrounding area being a heavily urbanised section of the Yarra Corridor. This minor impact needed to be balanced with the overall benefit to be achieved from proposed land management and restoration works.

The RCSH submitted the project was not the only solution to gain the benefits of much-needed regeneration works required in this area of the park. The RCSH outlined its role in regeneration activities in other sections of the park, including the availability of funding from the likes of Melbourne Water and DELWP. It gave a recent example of spending a \$16,000 Commonwealth Government grant on regeneration works in the Yarra Flats park and submitted the reason works had not yet commenced in the activity area was the uncertainty surrounding future works in the area.

#### (iv) Discussion

Given the YRP Act is a relatively new legislative framework and much of the supporting and implementing policy documents are in development, there is currently limited assistance available in understanding how to apply the Yarra protection principles. As discussed in Chapter 3, the Panel considers the consistency of the proposal with the Yarra protection principles is a relevant (but not overriding) consideration for the assessment of the proposal. That is, the Panel does not consider the legislative framework establishes a threshold test that a proposal must achieve a net gain. To this extent, the Panel has considered in Table 3 whether the proposal will achieve an environmental net gain. All potential impacts have been considered in a local or regional environmental context. That is, there has been no evidence to establish this project will result in negative environmental impacts of a State level of significance (such as significant loss of vegetation or loss of habitat for a significant protected species). Accepting that the exercise undertaken in Table 3 is somewhat subjective, comments have been provided explain the Panel's rationale.

Page 69 of 115

Table 3 Assessment of environmental net gain

Environmental impacts	Loss gain	or	Extent and likelihood	Panel comment
Native vegetation	Loss offset to achieve a net gain		Minor/Certain	The proposal will result in a loss of vegetation calculated as less than 0.5 hectares
				The Panel notes the native vegetation to be removed (or lopped) will be offset in accordance with the Guidelines to achieve a net gain. Factoring in this policy, the loss of native vegetation could be considered policy neutral, nevertheless the Panel considers this a loss
Trees	Loss		Minor/Certain	No trees will be removed. Some canopy (limited to a maximum of 15% of total canopy) on a small number of trees will be removed
Fauna habitat	Loss		Minor- medium/Likely	The extent of this impact is unclear as there was no baseline data on the usage of the site by fauna species or a comprehensive analysis of the likely level of impact from the proposed ropes course
Wetland habitat	Loss	Minor- medium/Likely	The extent to which the planned wetlands will act as a drawcard for migratory bird species, frogs and other wildlife is unclear but it will likely have a positive impact.	
			The ropes course will result in additional habitat disturbance of the area which may reduce the utilisation of the area directly below the ropes course and/or some areas adjacent to it.	
			There are existing sources of disturbances which may be able to be screened to an extent in the design of the wetlands	
Weed reduction and revegetation	Gain		Minor/Certain	Considered negligible gain overall. The potential benefit from improved land management practices must be balanced with the likelihood that such works may be undertaken by local environment groups with government grants or as part of the planned rewatering of the wetlands by Melbourne Water
Overall assessment				The proposal will likely not achieve a net gain for the environment

Page 70 of 115

tem: 5.2	Attachment 1: Banyule Planning Scheme Amendment C107 Plannin	g Panel Report,
		19 August 2021

Banvule Planning	Scheme Amendme	ent C107banv	Panel Report	19 August 2021
------------------	----------------	--------------	--------------	----------------

From the above, the Panel does not consider the proposal will achieve a net gain for the environment. The Panel has had regard to this in considering the strategic justification for the proposal in Chapter 3.

# (v) Conclusions

The Panel concludes:

• The proposal will likely not achieve a net gain for the environment, but based on the emerging legislative and policy framework under the YRP Act this is not a threshold test that must be met for the proposal to proceed.

Page 71 of 115

# 6 Traffic and parking

#### (i) The issue

The issue is whether the proposal will result in unacceptable traffic and parking outcomes.

#### (ii) Evidence and submissions

Forty-three submissions raised concerns about the impacts of the proposal on traffic and carparking including:

- traffic impacts on The Boulevard and surrounding streets including vehicle 'rat running' to avoid busy intersections
- · environmental and amenity impacts associated with increased traffic
- · current park parking usage doesn't account for COVID-19 impacts
- potential overspill of parking into The Boulevard
- · the need for bicycle parking and associated facilities.

Ms Curry was concerned The Boulevard/Banksia Street intersection did not have the capacity to cope with additional pedestrian and traffic movements in the context of existing congestion and the future impacts of the NELP. She considered that vehicles would use local streets including The Boulevard (to the south) and Glenard Drive when leaving the site.

The RCSH considered that the traffic assessment was inadequate and did not account for traffic taking the shortest and quickest route using nearby residential streets including The Boulevard rather than Banksia Street and enduring the associated traffic light signal delays.

The YPPA submitted that increased traffic activity in The Boulevard could damage the road and affect its low speed shared use function.

Ms Roberts did not support the expansion of existing carparking areas to accommodate the use or buses. Her submission was supported with suggested Incorporated Document or lease requirements including limiting parking to existing paved areas, limiting arrangements for bus parking (by size and time), limiting access to car parking areas (by land managers or during community events) or closure of parking areas where directed.

The Proponent relied on the traffic evidence of Ross Hill of onemilegrid with regard traffic and parking issues and supported Council's identification of a Green Travel Plan requirement in the Day 1 Hearing version of the Incorporated Document.

Mr Hill's evidence included an assessment of:

- car parking demand required by the development (based on maximum course capacity numbers, staff numbers and patron transition)
- the adequacy of carparking along the park access road, taking into account Clause 52.06
  parking requirements, multi-purpose trips and accessibility to public transport,
  pedestrian and cycling networks and the observations of similar facilities
- traffic volumes generated by the proposal and their impact on the operation of The Boulevard and The Boulevard/Banksia Street intersection.

In relation to carparking, Mr Hill gave evidence that up to 37 carparking spaces were required when all the treetop adventure courses were operating at capacity. He said these could be readily accommodated within the existing 53 bay area to the west of the toilet block and the 40 bay area

Page 72 of 115

at the eastern end of the access road which is currently closed off and is to be re-opened for the facility. His evidence identified that both these areas currently experienced low occupancy levels even during peak times and that plenty of capacity would remain for other park users.

Mr Hill identified that some users would access the site by private bus, public transport and well established pedestrian and cycle path networks. As a consequence, he recommended that at least five bicycle parking spaces be provided and monitored and a bus parking and drop off/pick up area be provided, preferably within the eastern parking area adjacent to the administration area. Mr Hill supported Council's recommendation for a Green Travel Plan and acknowledged this would include designated on-site bicycle provision.

Mr Hill's traffic impact analysis considered that most traffic would access and leave the site from The Boulevard/Banksia Street intersection with the impacts on that intersection during peak times being negligible. He concluded that the existing road network "is expected to easily accommodate the additional traffic generated by the proposed use".

In response to cross-examination from Ms Roberts, Mr Hill considered that the width of the current access road supported a low speed, shared use function which would not be impacted by the proposal, and that bus movement could be accommodated without further widening. He identified that usage surveys had been undertaken outside COVID-19 lockdown periods, and that the proposal would not impact on the capacity of the existing parking areas to accommodate future park enhancements as identified in the 2013 Concept Plan.

Council supported the evidence of Mr Hill, identifying that it accorded with Council's own assessment of traffic and parking impacts. It proposed to alter condition 6.23 of the Day 1 Hearing version of the Incorporated Document to simplify it and extend it to include line marking for bus parking in addition to the Green Travel Plan requirement.

#### (iii) Discussion

The Panel notes the submitters' concerns about traffic and parking. It observed the poor condition of The Boulevard to the south of the park entry road, and cars parked along The Boulevard (even when the carparks were almost empty). While some patrons may choose to use public transport (train or buses) as a means of travel to the venue, and despite the site being well served by pedestrian and regional bicycle paths, it is likely that most users will access it by vehicle.

The Panel has relied on the traffic and parking analysis undertaken in support of the application and the evidence of Mr Hill. The Panel accepts that the majority of traffic entering and leaving the park will use The Boulevard/Banksia Street intersection and that the traffic generated by the proposal will be negligible in the context of local traffic activity and intersection capacity.

In the event that patron travel behaviour results in a noticeable increase in traffic through the local street network or parking on the side of The Boulevard (which is already occurring) Council is in the position to implement appropriate traffic management responses as necessary.

The Panel accepts the evidence of Mr Hill that the car parking needs can be accommodated within the two most easterly carparking areas with minimal enhancement other than line marking or minor signage. Sufficient carparking capacity remains in other parking areas along the park access road to accommodate existing and future park users and other identified park enhancements. The Panel agrees with Mr Hill that many patrons may choose to access the venue by bike or by small buses and that provision should be made to accommodate bicycle and bus parking.

Page 73 of 115

# Item: 5.2 Attachment 1: Banyule Planning Scheme Amendment C107 Planning Panel Report, 19 August 2021

The Panel accepts the views of Council and the Proponent that the additional requirement for a Green Travel Plan can accommodate bicycle parking provision, however considers that as currently worded the Incorporated Document does not require provision or broader implementation of a Parking Plan. Similarly, the amended condition 6.23 does not require the provision of a plan to show where the parking and bus parking areas are. The Transport Impact Assessment does not serve this function either. While a level of flexibility is supported and parking areas on public land should not be provided for exclusive use, further guidance is required to support the intent.

While the Panel acknowledges the efforts of Ms Roberts to identify a set of comprehensive conditions, in this instance it does not consider there is any basis for restrictive requirements relating to bus numbers and sizes, parking timing and bus engine running times or closing off parking areas during particular circumstances. It is also unable to direct Parks Victoria to include particular conditions on any lease issued. The Amendment does not inhibit the ongoing land manager roles of Council and Parks Victoria (or Melbourne Water during flood events) to continue to manage the parkland in a manner which ensures it is safe and usable for a range of activities and users. It is not therefore necessary that all conceivable aspects of the use and development are managed under the conditions of the SCO and/or the Incorporated Document.

The Panel has identified suggested changes relating to car, bus and bicycle parking in the Panel preferred version of the Incorporated document contained in Appendix D (which is based on the Council's Final Incorporated Document).

#### (iv) Conclusions and recommendations

The Panel concludes:

- The proposal will have negligible impact on traffic activity, the traffic network or on the availability of carparking in the park.
- The Incorporated Document should be amended to provide greater direction for the provision and management of car, bus and bicycle parking.

The Panel recommends:

Amend the Treetop Adventure Park 340-360 The Boulevard, Ivanhoe East September 2020 Incorporated Document, as shown in the Panel preferred version in Appendix D, to:

 Amend the Car Parking / Access conditions, including a requirement to provide a Parking Plan.

Page 74 of 115

# 7 Other issues

#### 7.1 Extent of the SCO

#### (i) The issue

The issue is whether the SCO and Incorporated Document should apply to just the Treetop Activity Area.

#### (ii) Submissions

Nine submissions raised concerns that the area affected by the SCO1 was larger than the area required for the conduct of the Treetop Activity Area. These submissions questioned the motives of this and considered that it could lead to an extension of the operation or allow other activities or more signage.

Ms Curry submitted that the area covered by the Amendment and shown in the Incorporated Document was excessive, could result in intrusive signage and should be reduced to align with the Treetop Activity Area and access road and carparking areas. The Friends of Banyule made a similar submission.

In closing, the Proponent identified that the additional land merely facilitates signage in accordance with the Preliminary Signage Strategy and development outside the Treetop Activity Area would not be authorised under the Incorporated Document.

Council's proposed Final Incorporated Document included additional distinction between the 'Subject Site' and the 'Treetop Activity Area'. Council and the Proponent supported the mapped extent of the SCO and identified that the Incorporated Document explicitly restricted the activity to the identified Treetop Activity Area.

#### (iii) Discussion

The Panel acknowledges that the SCO is proposed to be applied to an area much larger than the activity area. This is in part because the proposal relies on other parts of the park to access the site, provide parking and accommodate locational and directional signage. Pragmatically it is also the preferred approach to use existing land parcel boundaries or natural or physical features for establishing Zone or Overlay boundaries.

The Panel supports the application of the SCO as proposed as it applies appropriate mapping practice. More importantly, with the further changes proposed by Council, the Incorporated Document limits what can be permitted under the SCO (outside what can normally be applied for or considered under the PCRZ) to the Treetop Activity Area. The introduction of new uses and development or the extension of the use outside the Treetop Activity Area would require a further planning scheme amendment.

# (iv) Conclusions and recommendation

The Panel concludes:

- The extent of the SCO is appropriate
- The Incorporated Document should be amended as proposed by Council to clarify its application to the Treetop Activity Area.

Page 75 of 115

#### The Panel recommends:

Amend the Treetop Adventure Park 340-360 The Boulevard, Ivanhoe East September 2020 Incorporated Document, as shown in the Panel preferred version in Appendix D, to:

• Distinguish between the 'Subject Land' and 'Treetop Activity Area'.

# 7.2 Signage

#### (i) The issue

The issue is whether the proposed signage is excessive.

#### (ii) Background

The Proponent's Preliminary Signage Strategy is proposed to be identified as an Incorporated Plan. It sets out the number, design, dimensions and materials of the proposed signage as summarised in Table 4.

Table 4	Proposed signage

Sign	Location, size and number
Business identification sign	1 sign at entrance to Yarra Flats Park (1.32 square metres) featuring business name, logo and distance to facility
Main direction signs	2 signs containing 'TreeTops' and directional arrow (each 2.97 square metres) located before the Yarra Trail crossing and one near the main carpark
Business information sign	1 sign located adjacent to eastern carpark containing information about hours of operation and location of carpark (0.36 square metres)
Smaller direction sign	$1\mathrm{sign}$ containing 'TreeTops' and directional arrow (approximately 0.3 square metres in area) located within eastern carpark area
Administrative signs	Admission and conditions of participation sign (freestanding or mounted on administration building – numbers and dimensions not identified), exit direction signs (5 in total) mounted on timber posts to a height of 1.5 metres (0.1 square metres each) and toilet directions signs (2 in total) mounted on timber posts to a height of 1.5 metres (0.16 square metres each)
Course and safety signs	Course direction signs (one sign per course) mounted on timber posts to a height of 1.5 metres (no dimensions identified)  Safety signs restricting access to certain locations (0.05 square metres each) – numbers not specified
Other signs	1 post mounted parent/carer message sign for children's course (0.12 square metres) and 1 rubbish bin information sign (0.06 square metres) and unspecified number and dimensioned interpretive signs

## (iii) Submissions

Ms Roberts was concerned about the proposed level of signage and the possibility of more extensive signage being applied for later, given what she identified as a level of flexibility included

Page 76 of 115

in the Incorporated Document. Her suggested changes to the Incorporated Document if the Amendment was approved included not allowing signage in the park between the park entrance and the car parks and Banksia Street (other than bus parking signage or essential safety or amenity signs) and providing limits on those signs including dimensions, colours and font. Prohibition of projected or illuminated signs and other advertising or promotion devices such as kites or balloons was also suggested.

Ms Curry considered that the signage proposed was excessive and could be managed by other mechanisms such as Council's Local Laws or use VicRoads standards or apply Parks Victoria signage forms. She was also concerned about further potential business identification signage once the use was established.

The YPPA made a similar submission, considering the "large commercial advertising signs will detract from the community's enjoyment of the tranquillity of the park".

The Proponent submitted that a number of the proposed signs were exempt from the need for a planning permit under Clauses 52.05-10 or 52.05-14 (including directional signage or tourist attraction guidance in a road reserve), while Business identification signs should be considered. The Proponent considered that the Preliminary Signage Strategy was the appropriate mechanism to manage signage and that what was proposed was consistent with what was permitted in the PCRZ.

Council considered that the signage proposed was relatively discrete and low key and properly managed through the Incorporated Document. While unable to say whether the signage area proposed was consistent with the signage limitations for the PCRZ it considered them appropriate for the Zone.

#### (iv) Discussion

While the purpose of the SCO is to allow an Incorporated Document to allow development otherwise prohibited or restricted, including signage provision, the Panel considers that the signage proposal as set out in the Preliminary Signage Strategy is appropriate. The signage proposal is a relatively measured, low key response and at the lower end of what might be expected for a commercial operation of this type. The signage design is fairly discrete providing basic way finding information and necessary operational signage and user guidance. Other than the safety signs which are brighter, the signs are unobtrusive.

The Panel considers that the one business identification sign near the park entry is acceptable and is appropriately scaled to be visible but not dominant of its park setting. The Panel acknowledges that some of the directional and operational signs do not require a planning permit however given the landscape and environmental setting of the course and limited park signage a level of control is necessary. The proposed approach to manage signage holistically through a Signage Strategy provides for a more considered approach to signage design and rationalisation rather than considering individual signage applications. The Panel considers that overall, the signage concept is consistent with the decision guidelines of Clause 52.05 and the PCRZ.

The Panel appreciates submitter concerns for further business identification signage once the facility is established. Submitters also identified some of the bolder and more colourful imagery located on structures at similar facilities operated by the Proponent as examples of potential signage that might be more visually intrusive. However the Incorporated Document limits signage

Page 77 of 115

to that shown in the Preliminary Signage Strategy along with other conditions prohibiting illuminated or flashing signage.

The Preliminary Signage Strategy does have some limitations. For example, details for some signs are not specified (such as the details of their mounting particularly where supported by posts and whether some signs are affixed to the administration building) or their location and installation within TPZs. This is not surprising given the Preliminary Signage Strategy predated many of the expert reports or updated plans.

Where possible the administration signs (admission and conditions of participation signs) should be located on the administration office building rather than freestanding given this is the key focal point for users and will minimise the visual impact of signs. The Panel considers that the Preliminary Signage Strategy should be updated (as a final Signage Strategy) along with the related conditions of the Incorporated Document. This would also enable Council (with Parks Victoria) to have some greater control over the location of any signage that the current condition does not.

## (v) Conclusions and recommendations

The Panel concludes:

- The Incorporated Document, through the Preliminary Signage Strategy, provides for an appropriate signage outcome for the subject land.
- The Preliminary Signage Strategy should be amended to finalise signage details including location and how signage will be managed within TPZs with a related change to the Signage conditions of the Incorporate document.

The Panel recommends:

Amend the Preliminary Signage Strategy TreeTops at Yarra Flats by TreeTops, June 2017 Incorporated Plan to:

- a) Confirm the number, dimensions and locations of all signs including details of supporting posts
- b) Identify how signage will be managed within Tree Protection Zone areas.

Amend the Treetop Adventure Park 340-360 The Boulevard, Ivanhoe East September 2020 Incorporated Document, as shown in the Panel preferred version in Appendix D, to:

Amend Clauses 5.0 and 6.0 to refer to an updated Signage Strategy.

# 7.3 Flooding and drainage

#### (i) The issue

The issue is whether the proposal appropriately responds to the impacts of flooding and stormwater drainage.

#### (ii) Submissions

Ms Curry submitted that the site was prone to flash flooding and consequently a risk for participants and observers that a flood management plan was required.

The Friends of Banyule submission included photos and a video taken by Ms Giovas that showed Yarra River flood waters overtopping the bank and filling Banksia Billabong during a flood event in June 2021. The submissions of Mr Gentle, the RCSH and the Warringal Conservation Society

Page 78 of 115

provided images of this flooding event. RCSH's submission included aerial images overlain with topographical data to show flooding event extents and a diagram showing the trees still under water after the June event. The submission was supplemented by flood depth and extent mapping images included in the evidence of Mr Kern and based on Melbourne Water modelling data.

The Friends of Banyule suggested 'without prejudice' changes to the Incorporated Document including changes to ensure Melbourne Water's conditions did not impact on the natural filling and discharge cycles of the Banksia Billabong and qualified that the shipping container structures would be subject to frequent and significant inundation.

Ms Roberts suggested 'without prejudice' changes to the Incorporated Document relating to the management of stormwater from the administration building roof or any tanks and the use of water gardens rather than directing stormwater to the river or billabong. It was suggested that the site operations should close during flood events and a lease should not be issued until overland flows were reduced.

Melbourne Water supported the Amendment noting that the site was subject to significant flooding during 1 per cent AEP storm events and inundation during more frequent storm events as well as its stormwater billabong program. The submission observed that new wetland works proposed for the Annulus and Banksia Street Billabongs (discussed in Chapter 5.5) would result in the billabongs being inundated more often and for longer. In relation to the ropes course this meant:

... that the ground underneath the ropes course may be inundated for long periods of time. This may impact on the operation of the ropes course, for example through increased odour, lack of access at ground level and increased insect populations.

Melbourne Water recommended the inclusion of additional conditions:

- provision of a flood management plan and details relating to cut and fill
- the Proponent to enter into an agreement with Melbourne Water and Parks Victoria to provide for:
  - disclosure of the likely future inundation to the ropes course area
  - agreement on the management regime of the ropes course/billabong area including the timing, frequency and notice period regarding Melbourne Water's release of flow into the billabongs
  - agreement on access arrangements for the billabong areas
- the shipping containers to be used only for the temporary storage of equipment necessary for the functioning of the ropes course, noting that they will be subject to frequent and significant inundation.

The Proponent confirmed that the cut off drains referred to in the original proposal were no longer required as a result of changes to the building structure design and location. The Proponent further submitted that:

... it is reasonable to accept that the proposal should be closed when the river is approaching the minor flood level or is spilling into the billabong. The details as to this can be resolved in the flood management plan process. If the boom gates to Yarra Flats are closed, the use will not be able to operate anyway. However, if the panel were to recommend that the use cease when the river was spilling into the billabong, or if the river flood level was above 5m and rising, such a recommendation would not be opposed by the proponent.

Page 79 of 115

The Proponent identified that once the river peaks and flood water velocities have subsided and the risk of flooding had subsided to an acceptable level, the proposal could re-open, even if there is water still in the billabongs. It submitted that after heavy rain or a flood event, "where there remains water under a tree, for any given period, it should still be possible to safely operate the course" depending on platform heights. The Proponent noted that:

- the tree course has been designed to sit around the edge of the billabong
- the trees used for the red and black courses that traverse the billabong are at greater height (between 8-12 metres above the ground level) and will have higher platforms than other trees
- longer courses will be constructed as zip lines resulting in limited climbing or traversing above temporarily inundated areas
- the end of each course will be beyond the edge of the billabong, on higher ground, to ensure manageable egress
- if conditions were such that egress was adversely affected, the course would close until the waters had receded
- the preparation of a Flood Management Plan enabled this level of detail to be resolved
- there was no evidence that would indicate that any stormwater flows from urban drainage into the Banksia Billabong would warrant temporary closure.

In relation to flooding impacts Council was largely reliant on the submission of Melbourne Water. Council included Melbourne Water's conditions in the Day 1 Hearing version but proposed further changes in its Final Incorporated Document version to delete references to cut and fill which was not proposed and to qualify that the use of the shipping containers "be used for administration and the temporary storage of equipment and administration as reasonably necessary for the operation of the ropes course".

#### (iii) Discussion

No party disputed that the subject land including the activity area is subject to inundation from periodic flooding. Its inclusion in the LSIO requires an application for development to be referred to the floodplain management authority, Melbourne Water in this instance. It is also the authority that determines arrangements for stormwater discharge to its drains or to watercourses.

The proposal has been conditionally supported by Melbourne Water. The Panel considers that, in the main, the conditions sought by Melbourne Water (as amended by Council in its Final Incorporated Document) are appropriate. The concentration of the public in an area that does flood and will flood during a range of storm events requires appropriate management. The requirement for a Flood Management Plan is important and will guide how the site will be managed during flood events so as not to impede the movement of flood waters. It is unclear however, whether it will deal with public risk or closure of the facility during flood events. The Panel notes that the OMP document provided by the Proponent indicates that the Flood Management Plan will set out trigger points for flood evacuation, protective actions and post flood actions.

The Panel considers there would be value in a condition being included which provides for the closure of the facility during flood events. The Panel notes that the Proponent, while indicating it would accept such a condition, has not nominated one. The logical place for such a condition is under the Melbourne Water conditions heading. The Panel is reluctant, however, to nominate a set of words or set an arbitrary event level and attribute them to an agency that has not made a

Page 80 of 115

submission to the Panel on its drafting. This should be discussed and drafted in consultation with Melbourne Water.

The Proponent confirmed there will be no cut and fill works undertaken as part of the proposal. This is consistent with the Works condition. The value or utility of the Melbourne Water conditions relating to earthworks, fencing and stairs is unclear in the context of the proposal and other conditions and it is suggested that Council should clarify these conditions with Melbourne Water.

#### (iv) Conclusions and recommendation

The Panel concludes:

- The Amendment appropriately responds to the impacts of flooding and stormwater drainage, consistent with the objective of Clause 12.03-1R and with the Melbourne Water conditions in the Incorporated Document with the changes identified in Council's Final Incorporated Document.
- The Incorporated Document should be further amended to include a condition regarding the closure of the course under particular flood conditions and this should be drafted in consultation with Melbourne Water.
- Council should review and clarify the wording of Melbourne Water's conditions including those relating to earthworks, fencing and stairs, with Melbourne Water.

The Panel recommends:

Amend the Treetop Adventure Park 340-360 The Boulevard, Ivanhoe East September 2020 Incorporated Document, as shown in the Panel preferred version in Appendix D, to:

- Include a condition regarding the closure of the adventure course under particular flood conditions, to be drafted in consultation with Melbourne Water.
- Amend the Melbourne Water conditions following further discussions with Melbourne Water to review and clarify proposed conditions including those relating to earthworks, fencing and stairs.

# 7.4 Public safety

#### (i) The issue

The issue is whether the Amendment will create public safety issues requiring management in the Incorporated Document.

#### (ii) Evidence and submissions

The submissions of RCSH and Dr Cary identified the potential safety impacts associated with limb drop and tree failure.

Ms Curry submitted that an evacuation plan was required in the event of flooding. She also submitted an engineer would need to review the subject trees to ensure they were suitable for the proposed purpose and would not fail under the weight pressure of the course structures.

Ms Robert's without prejudice Incorporated Document suggestions included the requirement for the consideration of emergency situations including closure and evacuation in the event of a flood or bushfire threat and for the provision of an Anaphylaxis Management Plan and General First Aid Plan.

Page 81 of 115

Submitter 155 was concerned that Occupational Health and Safety issues might result in the park area being closed off for wider park users while Submitter 168 raised issues regarding safety during construction and daily operations.

The Friends of Banyule provided without prejudice changes to the Council's Final Incorporated Document including:

- requiring the Site Safety Management Plan to meet relevant Australian Standards
- requiring an Emergency Evacuation Plan and plans showing the location of alarm systems and fuel and chemical storage locations
- engineering drawings to demonstrate tree trunks and branches utilised could support equipment and course participants.

Mr Kern's evidence suggested that the risk of limb drop was not a major hazard issue in the activity area due to the generally young age of the trees.

The Proponent submitted that safety management was already a core part of its operations, providing a copy of its OMP which set out its provision of Standard Operating Procedures and a Site Specific Safety Management Plan which deal with course inspections, risk management, first aid, health and safety training, incident reporting and responses to extreme weather events, extreme fire danger warnings as well as flood warnings.

Council and the Proponent noted that the Day 1 Hearing version of the Incorporated Document included a condition at 6.2 for a Safety Management Plan to address risk management, customer training and team member training for safety and emergency management. Council's Final Incorporated Document proposed to narrow the approval of the Safety Management Plan to just Parks Victoria.

#### (iii) Discussion

There is an inherent risk in participating in activities such as a ropes adventure course. The issues of patron and public safety, while an important consideration for the operator and land manager, are largely operational matters rather than planning considerations.

That said, the Panel is confident that the Proponent is fully appreciative of its obligations under other legislation as set out in its OMP document. These are potentially practices that Parks Victoria as the public land manager will also expect to see addressed as part of its lease requirements including evacuation or course closure during extreme conditions.

The Panel considers that the proposal to include a requirement for a Safety Management Plan (as amended by Council) is reasonable and will also enable an opportunity to align the emergency management elements of the condition with the Panel's recommended augmenting of the Melbourne Water conditions discussed above. It is unnecessary to identify that a Safety Management Plan must meet a particular Australian Standard.

The Panel considers the Incorporated Document appropriately manages the risk to users from potential bushfire by requiring the facility to close during extreme risk days. Further, the Incorporated Document prevents the use of fires associated with the ropes course, thereby reducing any bushfire hazard consistent with Clause 13.02-15.

The Panel does not consider there is a need for an engineering report in relation to tree structure and capacity. This is a matter for course management (and tree resting if required) and the monitoring of tree health using the services of an arborist. There was no indication from the

Page 82 of 115

proponent that the administration building would house or need to house fuel or chemicals on site.

#### (iv) Conclusions

The Panel concludes:

- The condition requiring the preparation of a Safety Management Plan is appropriate (as modified by Council in its Day 1 hearing version of the Incorporated Document).
- The Incorporated Document does not require additional conditions relating to safety, emergency evacuation, first aid, alarm systems or chemical storage.

# 7.5 Amenity and landscape character

#### (i) The issue

The issue is whether the proposal will result in a significant negative impact on the landscape character and amenity of the park and adjoining areas for its users and local residents.

## (ii) Evidence and submissions

Thirty-five submissions raised concerns around the potential amenity impacts associated with the proposal. These impacts ranged from additional traffic, noise from patrons, the impacts of lighting and litter to the intrusive visual appearance of the operation. The submissions were concerned that these factors would negatively impact the amenity of nearby homes and the public amenity of the park for its users, including its tranquillity and ambiance and its semi-rural and natural character and mental wellbeing value as a quiet, reflective and passive area. These concerns supported by the Yarra Riverkeeper Association, YPPA, Mr Gentle, Ms Curry and Ms Roberts. Ms Williams and Mr Young also noted that the landscape character of the area was an important aspect of what made it a focus of the Heidelberg School of Artists.

RCSH explored the issue of social impacts further. It identified that the Yarra Flats parklands provided a peaceful setting to escape to and passively recreate which was enhanced by the restorative works undertaken by volunteer groups and the rewatering of the billabongs. It submitted that these values were important for psychological wellbeing, and were threatened by the proposal. Mr Lees (for RCSH) considered the amenity impact from the proposal was inconsistent with the 'social principle' of the YRP Act that:

The existing amenity of Yarra River land, including its natural features, character and appearance, should be protected and enhanced for the benefit of the whole community.

The YPPA made a similar submission, considering the proposal would affect the community being able to enjoy the park for years to come.

Parks Victoria acknowledged the physical and mental health benefits of time spent in nature and identified this was a key component of Healthy Parks Healthy People.

Several submissions<sup>31</sup> considered that the proposal was likely to attract undesirable behaviour and anti-social behaviour requiring security and policing.

31	Including	submissions	41,	42,	45
	miciaamig	34611113310113	т±,	Ŧ2,	7.

Page 83 of 115

Ms Roberts submitted that the proposal was "an anathema" to the values of the parkland enjoyed by the community and would be a visually intrusive element no matter how lightly resting it was. She considered that the structures proposed would disturb the park's viewlines and experience.

Ms Roberts' without prejudice changes to the Incorporated Document suggested a number of changes to address amenity concerns including:

- hours of operation (between one hour after sunrise and one hour before dusk)
- limiting site activities to just the Treetops course (no parties, dancing, music, face painting for example)
- · restricting access to over 12 years old and restricting access of observers
- non-operation on at least 5 days a year
- the form and finishes of structures (including drainage)
- the provision of rubbish bins, cleaning of graffiti, no permanent fencing
- access to the site for study, observation or carrying out restoration works by nominated agencies and groups.

The Friends of Banyule submitted that if the Amendment were to be supported the Incorporated Document should include a condition for a waste management plan and the course not opening for one to two days per week.

Mr Glossop considered the scale of buildings minimal in their size and impact on the landscape.

Council identified that the proposed operation was in a northern position of the park near other noise sources and was not a tranquil location like other parts of the park. Nor was the area pristine or identified as a conservation area. It considered the proposal a light touch both in the manner in which the ropes, wires and platforms were affixed but also visually and submitted it would not materially change the landscape. Both Council and the Proponent identified that the Incorporated Document included conditions relating to hours of operation, sound amplification, lighting and rubbish bins which were appropriate and did not require further change.

Council's Final Incorporated Document included a condition 6.2(I) requiring the shipping containers to be clad in timber consistent with the Proponent's submitted images. It also proposed to delete the general amenity condition, remove reference to State Environment Protection Policy N1 (Control of Noise from Commerce Industry and Trade) and State Environment Protection Policies N2 (Control of Music Noise from Public Premises) and related Residential Noise Regulations and EPA Guidelines as they weren't relevant to the proposal. These changes were also generally recommended in the evidence of Mr Glossop, who considered them standard amenity conditions relating to commercial development. He considered the outdoor lighting condition was not required because none was proposed. He considered that the hours of operation condition required a starting time, and suggested 9:00am.

# (iii) Discussion

The Panel acknowledges the landscape qualities of the Yarra Flats parklands. It is set within a flood plain and located some distance from the more established urban areas. At its northern end it includes extensive vegetated areas, pockets of open areas, billabongs, the Yarra River and formal and informal walking tracks through these landscapes. The area is largely free of structures and hard surfaces with the exception of the toilet block, barbeque shelter and entrance road and parking areas near the subject land. The location of new structures within such an environment is

Page 84 of 115

likely to result in them being visible to some degree and this is an aspect of the proposal that requires consideration and management.

The Panel is satisfied that the proposed timber clad shipping containers (as confirmed at the Hearing) set on a raised platform with a simple roof form structures is an appropriate low key response to its setting and one which reinforces that these structures may be easily removed and minimises their visual impact. While visible, they will be close to the eastern carpark and have a vegetative backdrop and are likely to be perceived as low key in the landscape. Similarly, the ropes and wire course elements will be visible from nearby, but the proposed treatments are sensitive and sympathetic to the landscape setting and will not be overly appreciable from other areas of the park or likely to impact upon the landscape viewlines. The location of the structures near an area that already hosts other structures and hard stand areas means that its setting is less pristine than other areas of the park.

The Panel supports the additional condition proposed by Council that requires the shipping containers to be timber clad. The Panel agrees with Ms Roberts that some aspects of the administration area structure are unresolved and suggests other materiality aspects should be considered. This was discussed in Chapter 4.2 with recommendations identified relating to material finishes of structures in response to the park's heritage values.

The Panel also acknowledges that this section of Yarra Flats park is used for passive activities although it is connected to the wider regional park network through bicycle and walking trails. The importance of tranquil and peaceful natural locations for relaxation and reflection is acknowledged as important to mental health and wellbeing.

However, the proposed use must be considered in its broader context. Yarra Flats is a large park and used by a wide range of users for a range of passive and active activities. It is part of a larger park network serving both local and regional open space roles. The activity area is also located to the northern part of the park close to other commercial and industrial activities and noise sources including noticeable background traffic noise, and where the park's amenities are located (toilets, car parks, shelters and barbeques). In this context, the issue of noise is not considered so significant as to impact the community's enjoyment of the park by its passive users.

The Panel does not agree with some submitters that the use will attract undesirables and require security. There is nothing to substantiate this assertion. The Council report alluded that there were some issues currently experienced in this area of the park. If anything, the operation is likely to introduce more activity and passive surveillance of the area.

The Panel considers that the proposed amenity conditions of the Incorporated Document relating to lighting, bins, noise and hours of operation (including Council's proposed changes) will assist in ameliorating any adverse amenity impacts associated with the proposal on both park users and nearby residents. The Panel considers that the lighting and hours of operation conditions should be amended. In relation to lighting it is suggested that the extent of outdoor lighting should be limited as far as practicable, and all lighting should be turned off after hours.

The Panel agrees with Mr Glossop that the starting time should be set at 9:00am. It considers the proposed hours provide an appropriate balance between the financial needs of the operator and other park users and allow an appropriate level of 'down time'.

The Panel does not support applying an arbitrary requirement that the facility not operate one or more days a week or month. There is no basis for this when the use of the park itself is largely unrestricted or particular evidence to indicate that this would provide some wider benefit.

Page 85 of 115

#### (iv) Conclusions and recommendation

The Panel concludes:

- The proposal will not result in a significant negative impact on the landscape character or the amenity of the park and adjoining areas for its users and local residents.
- The proposal is consistent with the objective of Clause 12.03-1R.
- The Incorporated Document should be amended broadly consistent with Council's Final Incorporated Document subject to the Panel's suggested refinements relating to the finishes of the administration area structure (as discussed in Chapter 2.4).

The Panel recommends:

Amend the Treetop Adventure Park 340-360 The Boulevard, Ivanhoe East September 2020 Incorporated Document, as shown in the Panel preferred version in Appendix D, to:

 Amend the Amenity and Hours of Operation conditions to include a range of minor changes to ensure document consistency and clarity.

## 7.6 The roles of Parks Victoria and Council

#### (i) The issue

The issue is whether Council and Parks Victoria have appropriately discharged their responsibilities as public land manager and planning authority.

#### (ii) Submissions

Thirty-four submissions raised concerns about the role played by Parks Victoria is supporting the proposal. Submitters were concerned Parks Victoria was abrogating its responsibilities to protect and preserve the park in favour of commercial interests. Submitters questioned Parks Victoria's reliance on the 2013 Concept Plan for its Expression of Interest Process which some submissions considered did not reflect the wider community view and was now outdated. The Friends of Banyule suggested that the Incorporated Document should set out the responsibilities of Parks Victoria at Clause 5.0.

Twenty-two submissions raised concerns about the role played by Council in the Amendment including that it has been impartial, putting potential income and commercial interests ahead of environmental issues and the local community.

Parks Victoria submitted that its consideration and support for this matter was guided by its responsibilities and objectives under the Parks Victoria Act 2018 and its Statement of Obligations including "providing high quality opportunities for visitors to enjoy the parks and reserves, and contributing to the state's visitor economy" as well as its Strategic Plan goal of "Connecting People and Nature"

Council submitted its role in relation to this matter was as the Planning Authority.

#### (iii) Discussion

The Panel considers that these submissions are not relevant as they are not 'about the Amendment' and do not raise planning issues. However it considers that some observations should be made. Achieving the right balance between different legislative and often conflicting policy provisions is a challenge. The Panel considers that Council and Parks Victoria have

Page 86 of 115

# Item: 5.2 Attachment 1: Banyule Planning Scheme Amendment C107 Planning Panel Report, 19 August 2021

Banyule Planning Scheme Amendment C107bany | Panel Report | 19 August 2021

discharged their responsibilities in relation to the Amendment properly in seeking to reach this balance.

Council has facilitated the Amendment in its role as Planning Authority through the amendment process including the consideration of the objectives of planning in Victoria and a strategic planning assessment. The Panel considers it unreasonable to claim that Council has been impartial or put economic considerations ahead of the environment or the community. No evidence or submissions have substantiated this. The Panel considers that Council has applied a balanced approach to its assessment of the Amendment under the policies and provisions of the Banyule Planning Scheme in an objective way.

Parks Victoria's role is as sponsor of a ropes course through its Expression of Interest Process and as the public land manager. The Panel does not consider that Parks Victoria has confused its different roles or abrogated its land manager role and responsibilities to Council or the requirements of the Incorporated Document. It is not relevant to this Amendment whether or not Parks Victoria have fulfilled their environmental management responsibilities or if they have supported private investment to undertake rehabilitation works that it would otherwise be responsible for. Legislation clearly allows Parks Victoria to lease land where that is consistent with it achieving its wider statutory and strategic objectives. Parks Victoria also have a clear and ongoing role in the Incorporated Document relating to the approval of any alteration or modification of the approved development.

The Incorporated Document does not operate as a de facto set of lease conditions. Ultimately any lease with Parks Victoria will need to address any specific requirements Parks Victoria has. If Parks Victoria does not consider its lease arrangements are being met it can end the lease irrespective of the Incorporated Document, which would effectively have no effect. The Panel does not consider there is any utility in the Incorporated Document specifically referring to the responsibilities of Parks Victoria at Clause 5.0 of the document.

Page 87 of 115

# 8 Form and content of the Incorporated Document

#### (i) The issue

The issue is whether other changes should be made to the Incorporated Document.

#### (ii) Evidence and submissions

In addition to those mentioned elsewhere in this Report, Ms Roberts' without prejudice amendments to Council's Final Incorporated Document included that:

- the operator maintain a website that included a copy of the lease and management plans, authority contact email and phone contacts, current park times and activities, Traditional Owner acknowledgement and related legislation links
- the lease not be issued until the NELP dewatering is finished and tree health stable or until deep soil water horizons are achieved and overland flows managed.

Friends of Banyule suggested a number of changes based on Council's Day 1 Hearing version including deleting the need for a cut and fill plan. This was agreed by Council.

Mr Glossop's evidence included a number of drafting recommendations which were not included in either of the Council or Proponent's Final Incorporated Documents or identified elsewhere in this Report:

- add the words "is approved" to condition 6.2(d)
- add to the landscaping conditions where relevant 'works', 'undertaken' and add the public land manager as a party that should be satisfied the landscaping has been maintained
- delete the Notes section.

Council's Day 1 Hearing version of the Incorporated Document and Final Incorporated Document included further changes not discussed elsewhere in this report including:

- consistent capitalising of terms such as 'Incorporated Document', 'Responsible Authority' and specified Plans
- · distinguishing conditions that apply to the site as opposed to the subject land
- · other minor grammatical, technical or language simplification changes.

## (iii) Discussion

The Panel has identified a series of recommended changes to the Incorporated Document in Chapters 4, 5, 6 and 7 and these are not repeated here. This sub-chapter should be read in conjunction with those recommended changes.

The Panel considers that a number of Mr Glossop's suggested changes to the Incorporated Document are appropriate and improve its clarity and the relationship between conditions. It has included a number of them in its Panel preferred version at Appendix D. The Panel agrees that an Incorporated Document should not include notes and while they may well have been included for guidance or to point to other consents required (a practice often used for planning permits), they should be deleted.

Page 88 of 115

The Panel does not support the inclusion of AusNet Transmission Group's condition. It has no relevance on the basis that no works or landscaping are proposed within 60 metres of the Transmission line.

The Panel appreciates that the Friends of Banyule and Ms Roberts have in good faith undertaken a detailed and no doubt time consuming review of Council's Final Incorporated Document in a short time frame and identified an extensive range of additional conditions. While well intentioned, many of the suggested conditions are excessive, unreasonable or are not proportional to what is proposed. More broadly, the operational aspects sought to be managed are addressed in many of the revised conditions of the Incorporated Document or are matters beyond relevant strategic planning considerations.

The Panel supports the majority of changes identified by Council and the Proponent in their respective final versions of the Incorporated Document, many of which have been added to ensure document consistency and simplification where possible. This approach is supported. Where considered appropriate they have been included in the Panel's preferred version.

Council's Final version of the Incorporated Document did not include some of Mr Kern's recommendations and observations including not severing roots greater than 25 millimetres diameter or that no construction vehicles needed to enter the Treetop Activity Area. The Panel considers these suggestions appropriate and has recommended their inclusion. The Panel notes the Environmental Weeds condition is repeated twice and suggests that just condition 6.3 be retained.

The Panel has identified errors and inconsistencies in the use of punctuation and condition wording or structure. While this exercise proved time consuming, it may not have detected all of them. The Panel suggests that Council undertake a thorough check of the Incorporated Document before finalising it to ensure there are no errors, inconsistencies or any unintended consequences. This would include adopting a consistent approach to the numbering and punctuation for subconditions.

The Panel observes that amending the Incorporated Document will also require the revised document's new date to be identified in the Schedule to Clause 72.04.

For completeness, the Panel considers that the Incorporated Document appropriately distinguishes between the roles of the Responsible Authority (Council) and the public land manager (Parks Victoria).

#### (iv) Conclusion and recommendations

The Panel concludes:

 The Incorporated Document should generally be amended to reflect the changes identified in the Council's Final Incorporated Document with further changes as identified in the Panel's preferred version.

The Panel recommends:

Amend the Treetop Adventure Park 340-360 The Boulevard, Ivanhoe East September 2020 Incorporated Document, as shown in the Panel preferred version included in Appendix D, to:

Include a range of minor changes to ensure document consistency and clarity.
 Amend the Schedule to Clause 72.04 to include the amended date of the final Treetop
 Adventure Park Incorporated Document.

Page 89 of 115

# Appendix A Submitters to Amendment

No.	Submitter	No.	Submitter
1	Karl Walsh	32	Tim Ebringer
2	Bharathi (no surname provided)	33	Helen Airiyan
3	Simon Mason	34	Nicola Stern
4	Meredith Jay	35	Jonathan Baell
5	Clare Shaw	36	Nadia Costanzo
6	Ken Watkin	37	Paul Ferguson
7	Charles Craig	38	David Chuter
8	Derek Scott	39	Eileen Broadway
9	Cheryl Daye	40	Kelvin W Sun
10	John Merory	41	Rob Young
11	Jonathan Sterchele	42	Allison Williams
12	John Petsas	43	Josephine Carol Turecek
13	Sally Warner	44	Patrick Patterson
14	Sonika (no surname provided)	45	Yarra Precinct Protection Association
15	Richard Nash	46	Alexandra Sinickas
16	Matthew Balgowan	47	Seamus O'Brien
17	Zewen Ma	48	Timothy May
18	Chris Snell	49	Rose Cary
19	Professor John Cary	50	Christine Sinickas
20	Robert Jones	51	Olga (no surname provided)
21	Karen McVean	52	Linton Edwards
22	Dr. Ronald F. Price	53	Geoffrey Schroder
23	Yongqiang (no surname provided)	54	Jess Pinney
24	Penelope Westmore	55	Grace (no surname provided)
25	Carole Rigler	56	Russell Gloster
26	Pip Hauser	57	Joan Zwar
27	Dan Pennefather	58	Monica Zwar
28	Edward Wright	59	Associate Professor Ken Sikaris
29	Belinda Abbott	60	Franca Carrieri
30	Roland W Ebringer	61	Julie Lancashire
	•		

Page 90 of 115

Item: 5.2 Attachment 1: Banyule Planning Scheme Amendment C107 Planning Panel Report, 19 August 2021

No.	Submitter	No.	Submitter
31	Harry Hill	62	Tony Bacic
63	Yvonne Zwar	96	Julia Roberts
64	Lee Bacic	97	Scott Dare
65	Lyall Haynes	98	Phil Brown
66	Alexander Diamis	99	Georgia White
67	Ruth Goddard	100	Mella Gorman
68	Mark Hayward	101	Sophie Knox
69	Nicki Lees	102	Helen Pereira
70	Chris Lees	103	Ros Smith
71	Elizabeth Lozzi	104	Ala Roshan
72	Rita Ferguson	105	Johanna Verberne
73	Adrienne Mary Patterson	106	Robyn Potter
74	John Fiske	107	Anthony J. Verberne
75	Linda Fiske	108	Liz Pryor
76	Melanie Keely	109	Joe Cardamone
77	Don Stokes	110	Frances Harris
78	Andrew Beevor	111	Kathryn Cummins
79	Barbara Angus	112	David M Gentle
80	Liz Vagg	113	Dennis Gentle
81	Frances Gentle	114	Glenn D Baxter
82	Barbara Smith	115	Claudia Moras
83	Maria Sola	116	Murray White
84	Dirk Snelleman	117	Duncan Nuttall
85	Liz Jones	118	Abi Hector-Taylor
86	Kerry Cue	119	Gideon Polya
87	Frank and Elizabeth Daalder	120	Nigel Corben
88	Virginia Halse	121	Christine Liu
89	Angelo Pierobon	122	Paul Guerra
90	Yik Lim	123	Christian Kairouz
91	Suzanne Lees	124	Tonino Scardamaglia
92	Emily Bieber	125	Emma Mountjoy
93	Wendy Baell	126	Heather Smith
94	Susan Toole	127	Sarah Hunter

Page 91 of 115

Item: 5.2 Attachment 1: Banyule Planning Scheme Amendment C107 Planning Panel Report, 19 August 2021

129 Ne 130 An 131 An	neille Sutton il Andrewartha nalise Sortino drew Warnett	128 162	Tim Forster Christine Tabuteau
130 An 131 An	nalise Sortino		Christine Tabuteau
131 An		4.00	on to the table of tabl
	drew Warnett	163	Helen Canty
132 He		164	Nicole Brown
152 110	idelberg Historical Society	165	Anthony Gleeson
133 Jar	nine Rizzetti	166	Sue McDonough
134 Ste	ephen Platt	167	Joanne Morris-Gibbs
135 Ali	son Keppel	168	Reg Yates
136 Ste	eve Gilbert	169	Riverland Conservation Society of Heidelberg Inc
137 Ro	semary Dusting	170	Tom Talbot
138 Joh	nn & Olwyn Dore	171	Dr Janice Milhinch
139 Ka	ye Perkins	172	Andrew Lees
140 Gu	ırli Hughes	173	Joan Powling
141 An	nanda Rooke	174	Janelle Sinclair
142 Ela	ine and Geoff Craddock	175	David Haynes
143 (M	largaret) Louise Christie	176	George Secher and Gay Morrison
144 Gr	ant McKenzie	177	K. Hutchens
145 Ke	vin Reilly	178	Kim Torney
146 Da	vid Downing	179	Warringal Conservation Society
147 Pe	ter Drapac	180	James Deane
148 Ch	ris (no surname provided)	181	Andrew Kelly
149 Ha	yden Warnock	182	Wayne Viney
150 Dia	ana Killen	183	Sue Grieve
151 Ad	riaan Bendeler	184	Kenny Janice
152 Wa	arren Thomas	185	Yarra Riverkeeper Association
153 Ru	th Edwards	186	Greg Stanfield
154 Lea	anda Merritt	187	Gerard Van Wissen
155 Ka	te (no surname provided)	188	Jane and Peter Crone
156 Jes	ss (no surname provided)	189	Dr Tim Davis
157 LN	Лyers	190	Brendan Butler
158 Jol	nn Robarts	191	Sue Course
159 Bra	ad Richards	192	Dr John Russell
160 Re	becca Pinney Meddings	193	Caroline Schwab

Page 92 of 115

# Item: 5.2 Attachment 1: Banyule Planning Scheme Amendment C107 Planning Panel Report, 19 August 2021

Banyule Planning Scheme Amendment C107bany | Panel Report | 19 August 2021

No.	Submitter	No.	Submitter
161	Libby Gleeson	194	Sandra Cooper
195	Matthew Goodman	210	Geraldine Ryan
196	Helen Graham	211	Robyn Roberts
197	Thorben Hughes	212	AusNet Services
198	Dr Patricia Tippett	213	Melbourne Water
199	Gareth Moorhead	214	DELWP (Environment)
200	Luisa Ford	215	Wurundjeri Woi wurrung Cultural Heritage Aboriginal Corporation
201	Belinda Hill	216	Blue Light Victoria
202	Michelle Giovas	217	Nanette Esparon
203	Sandra Mosca		
204	Daphne Hards		
205	Richard McLennan		
206	Jo Towler		
207	Prof Rob Watts and Professor Judith Bessant, AM		
208	Protectors of Public Lands, Victoria Inc.		
209	Alicia Curry		

Page 93 of 115

# Appendix B Parties to the Panel Hearing

Submitter	Represented by
Banyule City Council	Terry Montebello of Maddocks
Ecoline Pty Ltd	Barnaby McIlrath of PE Law who called expert evidence from:  John Glossop of Glossop Town Planning on planning  Andrew Patrick of Open Space Management on arboriculture  Lincoln Kern of Practical Ecology on ecology, flora
Parks Victoria	Provided a written response only
Yarra Precinct Protection Association	Suzanne Lees
Riverland Conservation Society of Heidelberg Inc	<ul> <li>Andrew Lees who called expert evidence from:         <ul> <li>Professor Robert White of Melbourne University on soils</li> <li>Matthew Daniel of Global Urban Forest and Professor Owen Richards of McGregor Coxall Pty Ltd on water and soil health</li> </ul> </li> </ul>
Friends of Banyule	Michelle Giovas
Yarra Riverkeeper Association	Andrew Kelly
Warringal Conservation Authority	James Deane
David Gentle	Daniel Robinson of Counsel who called expert evidence from Brett Lane of Ecology Advisory on ecology. Mr Gentle provided a supplementary submission
Alicia Curry	
Elizabeth Vagg	Was unable to appear
Dr John Cary	
Robyn Roberts	
Allison Williams and Rob Young	

Page 94 of 115

# Appendix C Document list

No.	Date	Description	Provided by
1	17 Mar 21	Directions Hearing notice	, Panel Chair
2	10 May 21	Email to the Panel advising unable to attend Directions Hearing and requesting their submission be tabled	Wurundjeri Woi wurrung Cultural Heritage Aboriginal Corporation
3	u	Email to the Panel requesting documents	Ms Curry
4	"	Directions for Council	Panel Chair
5	11 May 21	Directions and Timetable (version 1)	"
6	12 May 21	Request to call Professor Richards as an expert witness	Riverland Conservation Society
7	u	Email to the Panel requesting flood modelling documentation further to Document 3	Ms Curry
8	13 May 21	Email requesting clarity in regard to Document 6	Proponent
9	u	Request to the Riverland Conservation Society to provide clarity in regard to the request to call Mr Richards	Panel Chair
10	14 May 21	Late request to be heard by Yarra Riverkeeper Association	Yarra Riverkeeper Association
11	u	Email advising acceptance of the late request to be heard by Yarra Riverkeeper Association	Panel Chair
12	u	Email in regard to submissions and timetabling clarifying his representation and submission time	Mr Gentle
13	17 May 21	Response by Riverland Conservation Society to Document 9	Riverland Conservation Society of Heidelberg Ince (RCSH)
14	18 May 21	Response to Panel Directions (Document 4)	Council
15	u	Council resolution of 1 March 2021 to refer submissions to a Panel	u
16	u .	Response to request for documents of Ms Curry (Document 7)	"
16a	u	City of Banyule Flood Mitigation Assessment	<i>u</i>
16b	u	City of Banyule Flood Mitigation Assessment – Appendix A – Areas Requiring Mitigation	<i>u</i>

Page 95 of 115

Item: 5.2 Attachment 1: Banyule Planning Scheme Amendment C107 Planning Panel Report, 19 August 2021

No.	Date	Description	Provided by
16c	u	City of Banyule Flood Mitigation Assessment – Appendix I – Salt Creek Catchment – Proposed Mitigation Works	"
16d	и	Pre-development advice from Melbourne Water dated April 2017	"
16e	u	Melbourne Water submission	u
16f	u	Land Subject to Inundation Overlay map	u
16g	u	Council meeting minutes dated 7 October 2019	u
16h	u	Council meeting minutes dated 8 February 2020	u
17	19 May 21	Email advising of representation	Mr Gentle
18	u	Email in response to Document 16	Ms Curry
19	и	Response to Panel Direction 2 for supporting strategies, plans and redacted submissions	Council
20	и	Email to all parties in regard to timetabling and evidence of Professor Richards	Panel Chair
21	21 May 21	Email response to Mr Gentle providing requested Expression of interest	Parks Victoria
22	u	Expression of interest for establishment and operation of Tree Based Eco Adventure Facilities (2009)	и
23	24 May 21	Email requesting the Panel make directions of Council to provide flooding information	Ms Curry
24	27 May 21	Response to Document 23	Council
25a	u	Stormwater Management - Municipality Wide Flood Mitigation Assessment	ll .
25b	u	Council report dated 17 February 2014	u
25c	и	Banyule Municipality Flood Mapping - Attachment A	u
25d	u	Municipal Flood Mitigation Assessment – Section 4	u
26	и	Response to direction (Document 4)	u
27	u	Response to Documents 19 and 26	Panel Chair
28	31 May 21	Email to all parties in regard to access to all submissions in full	Mr Gentle
29	9 June 21	Email advising engagement of Maddocks Lawyers by Council	Council
30	17 June 21	Email filing supporting material	и
31	И	MLB prepared plan view of reception area and Home Tree decking	И
32	u	Statement of changes to proposal plans	u
33	"	Courses shown on surveyed map	u
34	u	MLB elevation view of reception/shipping container structures	u
35	u .	Email advising of expert witnesses to be called by Proponent	Proponent

Page 96 of 115

Item: 5.2 Attachment 1: Banyule Planning Scheme Amendment C107 Planning Panel Report, 19 August 2021

No.	Date	Description	Provided by	
36	23 June 21	Council Part A and Part B submissions	Council	
37	и	Appendix 1 – Council reports and attachments	и	
38	u .	Appendix 2 – Council report and minutes (March 2021) "		
39	u	Appendix 3 – submission themes summary	u	
40	"	Appendix 4 – Summary of individual submissions	"	
41	u .	Appendix 5 – Incorporated Document (Day 1 version)	и	
42	"	Appendix 6a – Request for information (DELWP)	"	
43	u	Appendix 6b – Request for information (DELWP clarification)	И	
44	u	Email circulating video conferencing link	u	
45	24 June 21	Directions and Timetable (version 3) Distribution List (version 4)	Panel Chair	
46	u	Extension request to file the evidence of Mr Lane	Mr Gentle	
47	u	Expert witness statement of Matthew Daniels and Owen Richards	RCSH	
48	<i>u</i>	Document 47 Attachment 1 - Arboriculture report prepared for Ecoline Pty Ltd (2018)	И	
49	u	CV of Matthew Daniels	u	
50	u	CV of Owen Richards	"	
51	u	Expert witness statement of Robert White (Soil Science)	u	
52	u	Expert witness statement of John Glossop (Planning)	Proponent	
53	u	Expert witness statement of Ross Hill (Traffic and car parking)	и	
54	u	Expert witness statement of Brett Lane (Ecology)	u	
55	25 June 21	Peer reviewed reports of Arborist Report Australia and Ecology and Heritage Partners	Council	
56	и	Arboriculture Peer Review Report - Arborists Reports Australia	u	
57	u	Ecology Peer Review Report - Ecology and Heritage Partners	u	
58	"	Expert witness statement of Andrew Patrick (Arboriculture)	Proponent	
59	u	Expert witness statement of Lincoln Kern (Ecology)	u	
60	u	Flora and Fauna Assessment of Lincoln Kern	u	
61	u .	Addendum to Flora and Fauna Assessment of Lincoln Kern	u	
62	28 June 21	Email requesting to participate in Hearing process	Friends of Banyule	
63	u .	Supplementary submission	Parks Victoria	
64	u	Council Part A and Part B Submission (Word version)	Council	
65	u	Appendix 5 – Council preferred version Incorporated Document "		
66	30 June 21	Panel Hearing Timetable (version 4)	Panel Chair	

Page 97 of 115

Item: 5.2 Attachment 1: Banyule Planning Scheme Amendment C107 Planning Panel Report, 19 August 2021

No.	Date	Description	Provided by	
67	и	Submission	Proponent	
68	u	Annexure B Operational Management Practices "		
69	и	Annexure C Applicant preferred version Incorporated Document "		
70	u	MLB elevation view of reception area	u	
71	и	MLB plan view reception area and Home Tree decking	u	
72	u	Statement of changes to site plan document including location of courses, Home Tee location, tree identification, ticket office location	и	
73	и	Courses shown on surveyed map	и	
74	u	Adventure Forest Go Ape peer review report	u	
75	"	High ropes arboriculture report	u	
76	и	Yarra River - Bulleen Precinct Advisory Committee submission 19 Wurundjeri Woi wurrung Cultural Heritage Aboriginal Corporation	u	
77	И	Yarra River - Bulleen Precinct Advisory Committee submission 25 Banyule City Council	и	
78	И	Yarra River - Bulleen Precinct Advisory Committee submission 35A Parks Victoria	ll .	
79	u	Yarra River - Bulleen Precinct Advisory Committee submission 35B Parks Victoria	u	
80	u	Yarra River - Bulleen Precinct Advisory Committee submission 18A Melbourne Water	u	
81	u	Yarra River Draft Heritage Scoping Study (2018)	u	
82	u	Information Treetops (NSW Central Coast) Cultural Interpretive Material	u .	
83	u	Correspondence to Wurundjeri Water Unit 11 June 21	u	
84	u	Nepean Conservation Group Inc. v Mornington Peninsula SC (Corrected) [2020] VCAT 990	u	
85	u	North East Link Project Inquiry and Advisory Committee Report (EESO [2019] PPV 58	u	
86	и	Adventure Forest Pty Ltd v Environment Protection Authority p10 P2851/2010 - VCAT order		
87	u	Yarra Strategic Plan Panel Report (2020) "		
88	u	Camberlea v Boroondara City Council (2000) VCAT 1999/92829 "		
89	u	Flaster v Yarra Ranges Shire Council (2009) VCAT P3221/2008 "		
90	u	Great Ocean Road Adventure Park Pty Ltd v Surf Coast Shire Council (2016) VCAT P1763/2015	u	

Page 98 of 115

Item: 5.2 Attachment 1: Banyule Planning Scheme Amendment C107 Planning Panel Report, 19 August 2021

No.	Date	Description	Provided by	
91	и	Ecological Assessment of proposed Go Ape course, 55 Purves Road, Arthurs Seat (2010)	и	
92	u	Joint presentation (ecology) of Cameron Miller and Patrick Maiden to the North East Link IAC (document 154)		
93	u	Various images	u	
94	u	Yarramundi Tree photo book	u	
95	u	Aboriginal Heritage Regulations 2018	u	
96	u	Email from Andrew Mellor regarding Banksia Street wetland in Yarra Flats Park (1)	u	
97	u	Email from Andrew Mellor regarding Banksia Street wetland in Yarra Flats Park (2)	u	
98	u	One page project summary - Annulus and Banksia Street Billabong	и	
99	и	Yarra Flats Concept Plan 2013	и	
100	и	Submission 213 Melbourne Water	и	
101	и	Annulus and Banksia Street Billabongs - Next Steps (Oct 2020)	и	
102	u	Site Specific Safety Management Plan - TreeTops	u	
103	"	Treetop Adventure Park Sydney The Hills: Standard Operating Procedures	u	
104	u	Victorian Environmental Assessment Council: State-wide Assessment of Public Land (2017)	u	
105	и	Letter of support from Parks Victoria dated 30 April 2020	И	
106	и	Yarra Flats Concept Plan Survey Summary	и	
107	и	Yarra Flats Consultation Summary (2021)	и	
108	u	Expression of Interest: Establishment and operation of tree based eco adventure facilities (2009)	и	
109	и	Banyule Planning Scheme – Clause 21_mss02	и	
110	и	Banyule Planning Scheme – Clause 36_03	u	
111	u	Banyule Planning Scheme - Clause 42_01s01	и	
112	u	Banyule Planning Scheme - Clause 2_01s04	u	
113	u	Banyule Planning Scheme - Clause 42_03s01	u	
114	и	Banyule Planning Scheme - Clause 45_06s01	и	
115	u	340-680 The Boulevard Ivanhoe East Vicplan Planning Property Report	И	
116	"	River Red Gum Biochemistry	"	
117	u	River Red Gums Riverina Environmental Education Centre 2014	u	

Page 99 of 115

Item: 5.2 Attachment 1: Banyule Planning Scheme Amendment C107 Planning Panel Report, 19 August 2021

No.	Date	Description	Provided by
118	u .	Eucalyptus Camaldulensis CSIRO	u
119	02 July 21	Tree photo book prepared by Mr Patrick "	
120	"	Various wildlife images	u
121	и	Council Report for 340-680 The Boulevard, Ivanhoe East - Council Amendment C107bany Outdoor Recreation Facility dated 7 October 2019	
122	"	Attachments to Council Report (Document 12)	u
123	u	Submission Themes Summary	u
124	u	Summary of Individual Submissions	"
125	и	Email on surveyed map 150621_A4_V10A without tree canopy and response to Ms Curry's queries (document 120)	Proponent
126	u	Courses on surveyed map 150621_A4_V10A (no canopies)	и
127	u	Statement of Significance - Eaglemont Yarra Flats, 340-680 The Boulevard	Council
128	u	Internal Referral Response VHD - Yarra Flats	u
129	и	Response to request of Ms Curry for further documentation including survey course plans, dispersal trench and accessible versions of Council's documents	Panel Chair
130	u	Council Part C Submission	Council
131	4/07/21	Covering Email for Councils amended Part C submission	и
132		Amended Council Part C submission	и
133	6/07/21	Plans of ground level part of course	Proponent
134	и	Submission of Yarra Precinct Protection Association	Yarra Precinct Protection Association
135	u	Submission	Dr Cary
136	"	Submission	Ms Roberts
137	u	Attachments to Document 136	u
138	u	Additional documents referred to or requested during Hearing	Proponent
139	И	Examples of Land Use Activity Agreement (LUAA) under the Traditional Owner Settlement Act 2010	u
140	<i>u</i>	Map of area covered by LUAA	"
141	и	Various documents and maps regarding tree loss and replanting for (NELP)	u
142	и	Incorporated Document for NELP	и
143	u	Evidence statement of Mr Lane for NELP	u

Page 100 of 115

Item: 5.2 Attachment 1: Banyule Planning Scheme Amendment C107 Planning Panel Report, 19 August 2021

144 " Document highlighting examples of SCO being applied to public land  145 " NELP EES - Technical Report Q Appendices (Ecology) "  146 " NELP EES - Technical Report Q Figures (Ecology) "  147 " Submission Warringal Conservation Society  148 07/07/21 URL to 1945 Melbourne webpage Proponent  149 " Submission Friends of Banyule  150 " Link to video of Banksia Billabong "  151 " Article: Banyule Homestead plans slapped by VCAT— Realestate.com RCSH  152 " Submission RCSH  153 " Submission Warringal Conservation  154 " Slide presentation Warringal Conservation  155 " Email with photos of Banksia Billabong RCSH  155 " Email with photos of Banksia Billabong RCSH  156 8/07/21 Yarra Flats Concept Plan - Survey of 20 April 2012 Parks Victoria  157 " Email advising Ms Vagg will no longer present at the Hearing Ms Vagg  158 " Submission Mr Young  159 " Letter from The Hon Lisa Neville MP and Minister for Water to Ms Roberts regarding Yarra Flats Park and consideration of the YRP Act protection principles  160 " Letter from the Hon. Bruce Atkinson MLC to Ms Roberts regarding the Amendment process  161 " Soil analysis results of Professor White RCSH  162 " Submission Mr Gentle's Submission "  163 " Slide version of Mr Gentle's submission "  164 " Council's Final Incorporated Document—clean version Council  165 " Council's Final Incorporated Document—tracked version "  166 " PowerPoint Presentation RCSH	No.	Date	Description	Provided by
NELP EES - Technical Report Q Appendices (Ecology)  "NELP EES - Technical Report Q Figures (Ecology)  "Warringal Conservation Society  148 07/07/21 URL to 1945 Melbourne webpage Proponent  149 "Submission Friends of Banyule  150 "Link to video of Banksia Billabong "  151 "Article: Banyule Homestead plans slapped by VCAT—Realestate. com Reselestate. com Riverkeeper Association  152 "Submission RCSH  153 "Submission Warringal Conservation Society  154 "Slide presentation Warringal Conservation Society  155 "Email with photos of Banksia Billabong RCSH  156 8/07/21 Yarra Flats Concept Plan - Survey of 20 April 2012 Parks Victoria  157 "Email advising Ms Vagg will no longer present at the Hearing Ms Vagg  158 "Submission Mr Young  159 "Letter from The Hon Lisa Neville MP and Minister for Water to Ms Roberts regarding Yarra Flats Park and consideration of the YRP Act protection principles  160 "Letter from the Hon. Bruce Atkinson MLC to Ms Roberts regarding the Amendment process regarding the Amendment process  161 "Soil analysis results of Professor White RCSH  162 "Submission Mr Gentle's submission "  163 "Slide version of Mr Gentle's submission "  164 "Council's Final Incorporated Document – clean version Council  165 "Council's Final Incorporated Document – tracked version "  166 "PowerPoint Presentation PowerPostetion of the Riverkeeper Association and	144	и		и
147 " Submission Warringal Conservation Society  148 07/07/21 URL to 1945 Melbourne webpage Proponent  149 " Submission Friends of Banyule  150 " Link to video of Banksia Billabong "  151 " Article: Banyule Homestead plans slapped by VCAT — Realestate.com RCSH  152 " Submission RCSH  153 " Submission RCSH  154 " Slide presentation Warringal Conservation Society  155 " Email with photos of Banksia Billabong RCSH  155 " Email with photos of Banksia Billabong RCSH  156 8/07/21 Yarra Flats Concept Plan - Survey of 20 April 2012 Parks Victoria  157 " Email advising Ms Vagg will no longer present at the Hearing Ms Vagg  158 " Submission Mr Young  159 " Letter from The Hon Lisa Neville MP and Minister for Water to Ms Roberts regarding Yarra Flats Park and consideration of the YRP Act protection principles  160 " Letter from the Hon. Bruce Atkinson MLC to Ms Roberts regarding the Amendment process  161 " Soil analysis results of Professor White RCSH  162 " Submission "  164 " Council's Final Incorporated Document — clean version Council  165 " Council's Final Incorporated Document — tracked version "  166 " PowerPoint Presentation " Yarra Riverkeeper Association	145	u	NELP EES - Technical Report Q Appendices (Ecology)	u
Conservation Society  148 07/07/21 URL to 1945 Melbourne webpage Proponent  149 "Submission Friends of Banyule  150 "Link to video of Banksia Billabong "  151 "Article: Banyule Homestead plans slapped by VCAT—Realestate.com Ms Roberts  Realestate.com RCSH  152 "Submission RCSH  153 "Submission Warringal  154 "Slide presentation Warringal  155 "Email with photos of Banksia Billabong RCSH  155 "Email with photos of Banksia Billabong RCSH  156 8/07/21 Yarra Flats Concept Plan - Survey of 20 April 2012 Parks Victoria  157 "Email advising Ms Vagg will no longer present at the Hearing Ms Vagg  158 "Submission Mr Young  159 "Letter from The Hon Lisa Neville MP and Minister for Water to Ms Roberts regarding Yarra Flats Park and consideration of the YRP Act protection principles  160 "Letter from the Hon. Bruce Atkinson MLC to Ms Roberts regarding the Amendment process  161 "Soil analysis results of Professor White RCSH  162 "Submission Mr Gentle  163 "Slide version of Mr Gentle's submission "  164 "Council's Final Incorporated Document—clean version Council  165 "Council's Final Incorporated Document—tracked version "Arrara Riverkeeper Association	146	u	NELP EES - Technical Report Q Figures (Ecology)	и
149 "       Submission       Friends of Banyule         150 "       Link to video of Banksia Billabong       "         151 "       Article: Banyule Homestead plans slapped by VCAT – Realestate.com       Ms Roberts         152 "       Submission       RCSH         153 "       Submission       Yarra Riverkeeper Association         154 "       Slide presentation       Warringal Conservation Society         155 "       Email with photos of Banksia Billabong       RCSH         156 8/07/21 Yarra Flats Concept Plan - Survey of 20 April 2012       Parks Victoria         157 "       Email advising Ms Vagg will no longer present at the Hearing       Ms Vagg         158 "       Submission       Mr Young         159 "       Letter from The Hon Lisa Neville MP and Minister for Water to Ms Roberts regarding Yarra Flats Park and consideration of the YRP Act protection principles       Ms Roberts         160 "       Letter from the Hon. Bruce Atkinson MLC to Ms Roberts regarding the Amendment process       "         161 "       Soil analysis results of Professor White       RCSH         162 "       Submission       Mr Gentle         163 "       Slide version of Mr Gentle's submission       "         164 "       Council's Final Incorporated Document – clean version       Council         166 "       PowerPoi	147	и	Submission	Conservation
150 "Link to video of Banksia Billabong " 151 "Article: Banyule Homestead plans slapped by VCAT—Realestate.com RCSH 152 "Submission RCSH 153 "Submission Yarra Riverkeeper Association 154 "Slide presentation Warringal Conservation Society 155 "Email with photos of Banksia Billabong RCSH 156 8/07/21 Yarra Flats Concept Plan - Survey of 20 April 2012 Parks Victoria 157 "Email advising Ms Vagg will no longer present at the Hearing Ms Vagg 158 "Submission Mr Young 159 "Letter from The Hon Lisa Neville MP and Minister for Water to Ms Roberts regarding Yarra Flats Park and consideration of the YRP Act protection principles 160 "Letter from the Hon. Bruce Atkinson MLC to Ms Roberts regarding the Amendment process Plan - Submission Mr Gentle 161 "Soil analysis results of Professor White RCSH 162 "Submission Mr Gentle 163 "Slide version of Mr Gentle's submission " 164 "Council's Final Incorporated Document—clean version Council 165 "Council's Final Incorporated Document—tracked version " 166 "PowerPoint Presentation Yarra Riverkeeper Association	148	07/07/21	URL to 1945 Melbourne webpage	Proponent
151 " Article: Banyule Homestead plans slapped by VCAT— Realestate.com RCSH  152 " Submission RCSH  153 " Submission Yarra Riverkeeper Association  154 " Slide presentation Warringal Conservation Society  155 " Email with photos of Banksia Billabong RCSH  156 8/07/21 Yarra Flats Concept Plan - Survey of 20 April 2012 Parks Victoria 157 " Email advising Ms Vagg will no longer present at the Hearing Ms Vagg  158 " Submission Mr Young  159 " Letter from The Hon Lisa Neville MP and Minister for Water to Ms Roberts regarding Yarra Flats Park and consideration of the YRP Act protection principles  160 " Letter from the Hon. Bruce Atkinson MLC to Ms Roberts regarding the Amendment process  161 " Soil analysis results of Professor White RCSH  162 " Submission Mr Gentle  163 " Slide version of Mr Gentle's submission "  164 " Council's Final Incorporated Document—clean version Council  165 " Council's Final Incorporated Document—tracked version "  166 " PowerPoint Presentation Yarra Riverkeeper Association	149	u	Submission	
Realestate.com  Realestate.com  Realestate.com  Respectively  Submission  RCSH  Yarra Riverkeeper Association  RCSH  Submission  Society  Slide presentation  Society  Slide presentation  Society  RCSH  Submission  RCSH  Submission  RCSH  Submission  RCSH  Submission  RCSH  Submission  RCSH  Submission  Mr Young  RCSH  Submission  Mr Young  Submission  Mr Young  Submission  Mr Young  Letter from The Hon Lisa Neville MP and Minister for Water to Ms Roberts regarding Yarra Flats Park and consideration of the YRP Act protection principles  Letter from the Hon. Bruce Atkinson MLC to Ms Roberts regarding the Amendment process  Soil analysis results of Professor White  RCSH  Submission  Mr Gentle  Submission  Mr Gentle  Submission  Mr Gentle  Council's Final Incorporated Document – clean version  Council  Council's Final Incorporated Document – tracked version  PowerPoint Presentation  Yarra Riverkeeper Association	150	u	Link to video of Banksia Billabong	u
153 "Submission Yarra Riverkeeper Association  154 "Slide presentation Warringal Conservation Society  155 "Email with photos of Banksia Billabong RCSH  156 8/07/21 Yarra Flats Concept Plan - Survey of 20 April 2012 Parks Victoria  157 "Email advising Ms Vagg will no longer present at the Hearing Ms Vagg  158 "Submission Mr Young  159 "Letter from The Hon Lisa Neville MP and Minister for Water to Ms Roberts regarding Yarra Flats Park and consideration of the YRP Act protection principles  160 "Letter from the Hon. Bruce Atkinson MLC to Ms Roberts regarding the Amendment process  161 "Soil analysis results of Professor White RCSH  162 "Submission Mr Gentle's submission "  164 "Council's Final Incorporated Document – clean version Council  165 "Council's Final Incorporated Document – tracked version "  166 "PowerPoint Presentation Yarra Riverkeeper Association	151	и		Ms Roberts
Riverkeeper Association  154 " Slide presentation Warringal Conservation Society  155 " Email with photos of Banksia Billabong RCSH  156 8/07/21 Yarra Flats Concept Plan - Survey of 20 April 2012 Parks Victoria  157 " Email advising Ms Vagg will no longer present at the Hearing Ms Vagg  158 " Submission Mr Young  159 " Letter from The Hon Lisa Neville MP and Minister for Water to Ms Roberts regarding Yarra Flats Park and consideration of the YRP Act protection principles  160 " Letter from the Hon. Bruce Atkinson MLC to Ms Roberts regarding the Amendment process  161 " Soil analysis results of Professor White RCSH  162 " Submission Mr Gentle  163 " Slide version of Mr Gentle's submission "  164 " Council's Final Incorporated Document – clean version Council  165 " Council's Final Incorporated Document – tracked version "  166 " PowerPoint Presentation Yarra Riverkeeper Association	152	u	Submission	RCSH
Since presentation Conservation Society  155 "Email with photos of Banksia Billabong RCSH  156 8/07/21 Yarra Flats Concept Plan - Survey of 20 April 2012 Parks Victoria  157 "Email advising Ms Vagg will no longer present at the Hearing Ms Vagg  158 "Submission Mr Young  159 "Letter from The Hon Lisa Neville MP and Minister for Water to Ms Roberts regarding Yarra Flats Park and consideration of the YRP Act protection principles  160 "Letter from the Hon. Bruce Atkinson MLC to Ms Roberts regarding the Amendment process  161 "Soil analysis results of Professor White RCSH  162 "Submission Mr Gentle  163 "Slide version of Mr Gentle's submission "  164 "Council's Final Incorporated Document – clean version Council  165 "PowerPoint Presentation Yarra Riverkeeper Association	153	u	Submission	Riverkeeper
156 8/07/21 Yarra Flats Concept Plan - Survey of 20 April 2012 Parks Victoria 157 "Email advising Ms Vagg will no longer present at the Hearing Ms Vagg 158 "Submission Mr Young 159 "Letter from The Hon Lisa Neville MP and Minister for Water to Ms Roberts regarding Yarra Flats Park and consideration of the YRP Act protection principles 160 "Letter from the Hon. Bruce Atkinson MLC to Ms Roberts regarding the Amendment process 161 "Soil analysis results of Professor White RCSH 162 "Submission Mr Gentle 163 "Slide version of Mr Gentle's submission " 164 "Council's Final Incorporated Document – clean version Council 165 "Council's Final Incorporated Document – tracked version "Yarra Riverkeeper Association	154	u	Slide presentation	Conservation
157 "Email advising Ms Vagg will no longer present at the Hearing Ms Vagg 158 "Submission Mr Young 159 "Letter from The Hon Lisa Neville MP and Minister for Water to Ms Roberts regarding Yarra Flats Park and consideration of the YRP Act protection principles 160 "Letter from the Hon. Bruce Atkinson MLC to Ms Roberts regarding the Amendment process 161 "Soil analysis results of Professor White RCSH 162 "Submission Mr Gentle 163 "Slide version of Mr Gentle's submission " 164 "Council's Final Incorporated Document – clean version Council 165 "Council's Final Incorporated Document – tracked version " 166 "PowerPoint Presentation Yarra Riverkeeper Association	155	u	Email with photos of Banksia Billabong	RCSH
158 "Submission Mr Young 159 "Letter from The Hon Lisa Neville MP and Minister for Water to Ms Roberts regarding Yarra Flats Park and consideration of the YRP Act protection principles 160 "Letter from the Hon. Bruce Atkinson MLC to Ms Roberts regarding the Amendment process 161 "Soil analysis results of Professor White RCSH 162 "Submission Mr Gentle 163 "Slide version of Mr Gentle's submission " 164 "Council's Final Incorporated Document – clean version Council 165 "Council's Final Incorporated Document – tracked version "Yarra Riverkeeper Association	156	8/07/21	Yarra Flats Concept Plan - Survey of 20 April 2012	Parks Victoria
Letter from The Hon Lisa Neville MP and Minister for Water to Ms Roberts regarding Yarra Flats Park and consideration of the YRP Act protection principles  160 "Letter from the Hon. Bruce Atkinson MLC to Ms Roberts regarding the Amendment process  161 "Soil analysis results of Professor White RCSH  162 "Submission Mr Gentle  163 "Slide version of Mr Gentle's submission "  164 "Council's Final Incorporated Document – clean version Council  165 "Council's Final Incorporated Document – tracked version "Yarra Riverkeeper Association	157	u	Email advising Ms Vagg will no longer present at the Hearing	Ms Vagg
Roberts regarding Yarra Flats Park and consideration of the YRP Act protection principles  160 "Letter from the Hon. Bruce Atkinson MLC to Ms Roberts regarding the Amendment process  161 "Soil analysis results of Professor White RCSH  162 "Submission Mr Gentle  163 "Slide version of Mr Gentle's submission "  164 "Council's Final Incorporated Document – clean version Council  165 "Council's Final Incorporated Document – tracked version "  166 "PowerPoint Presentation Yarra Riverkeeper Association	158	u	Submission	Mr Young
regarding the Amendment process  161 "Soil analysis results of Professor White RCSH  162 "Submission Mr Gentle  163 "Slide version of Mr Gentle's submission "  164 "Council's Final Incorporated Document – clean version Council  165 "Council's Final Incorporated Document – tracked version "  166 "PowerPoint Presentation Yarra Riverkeeper Association	159	и	Roberts regarding Yarra Flats Park and consideration of the YRP	Ms Roberts
162 "Submission Mr Gentle 163 "Slide version of Mr Gentle's submission " 164 "Council's Final Incorporated Document – clean version Council 165 "Council's Final Incorporated Document – tracked version " 166 "PowerPoint Presentation Yarra Riverkeeper Association	160	И		И
162 Submission Mir Gentle  163 " Slide version of Mr Gentle's submission "  164 " Council's Final Incorporated Document – clean version Council  165 " Council's Final Incorporated Document – tracked version "  166 " PowerPoint Presentation Yarra Riverkeeper Association	161	u	Soil analysis results of Professor White	RCSH
164 " Council's Final Incorporated Document – clean version Council 165 " Council's Final Incorporated Document – tracked version " 166 " PowerPoint Presentation Yarra Riverkeeper Association	162	u	Submission	Mr Gentle
165 " Council's Final Incorporated Document – tracked version "  166 " PowerPoint Presentation Yarra Riverkeeper Association	163	u	Slide version of Mr Gentle's submission	u
166 " PowerPoint Presentation Yarra Riverkeeper Association	164	<i>u</i>	Council's Final Incorporated Document – clean version	Council
Riverkeeper Association	165	u	Council's Final Incorporated Document – tracked version	u
167 " PowerPoint Presentation RCSH	166	И	PowerPoint Presentation	Riverkeeper
	167	u .	PowerPoint Presentation	RCSH

Page 101 of 115

Item: 5.2 Attachment 1: Banyule Planning Scheme Amendment C107 Planning Panel Report, 19 August 2021

168       " Soil and Tree Health Presentation (Daniel and Richards)       "         169       " Yarra Flats Region Environment and Water Presentation (Daniel and Richards)       "         170       " Incorporated Document – tracked       Friends of Banyule         171       " Incorporated Document – tracked       Ms Roberts         172       9/07/21       Closing submission       Council         173       " Closing submission       Proponent         174       " Contour plan       "         175       " Directory of important wetlands       "         176       " Bulleen Land Use Framework Plan – Aboriginal Cultural Heritage Assessment       "         177       " Email chain and attachments between Ms Jobing and Mr Dansin dated 11 June 2021       "         178       " Sunbury Rings Statement of Significance       "         180       " Courses of surveyed map – version 12       "         181       " Sunbury Rings Statement of Significance       "         182       13/07/21       Email fing material requested by the Panel (Documents 183 and 184)       Priends of Banyule         183       " Aerial image of Billabongs       "         184       " Except from the Witness Statement of Mr Kern – Aerial map of Billabongs       "         185       " Proponent's Final Version o	No.	Date	Description	Provided by	
and Richards)  170 " Incorporated Document – tracked Friends of Banyule  171 " Incorporated Document – tracked Ms Roberts  172 9/07/21 Closing submission Council  173 " Closing submission Proponent  174 " Contour plan "  175 " Directory of important wetlands "  176 " Bulleen Land Use Framework Plan - Aboriginal Cultural Heritage Assessment "  177 " Email chain and attachments between Ms Jobing and Mr Dansin dated 11 June 2021  178 " NELP – Environmental Management Framework dated 23 January 2021  179 " Sunbury Rings Statement of Significance "  180 " Courses of surveyed map - version 12 "  181 " Email in relation to the Banyule Flats Area Friends of Banyule  182 13/07/21 Email filing material requested by the Panel (Documents 183 and 184)  183 " Aerial image of Billabongs "  184 " Excerpt from the Witness Statement of Mr Kern – Aerial map of Billabongs "  185 " Proponent's Final Version of the Incorporated Document Marked-up version of Council's Clean Version)  186 " Email filing submission and attachments  Ms Curry  187 " Submission "  Attachment 1 - Photos Purves Road, Arthurs Seat "  Attachment 2 - North East Link Project details "  Attachment 3 - Road Network "  4 Attachment 4 - Signage "  Attachment 4 - Signage "  Attachment 5 - Stormwater & Risk " Attachment 5 - Stormwater & Risk "	168	u .	Soil and Tree Health Presentation (Daniel and Richards)	u	
Intersport active of Banyule  171 "Incorporated Document – tracked Ms Roberts  172 9/07/21 Closing submission Council  173 "Closing submission Proponent  174 "Contour plan "  175 "Bulleen Land Use Framework Plan – Aboriginal Cultural Heritage Assessment "  177 "Email chain and attachments between Ms Jobing and Mr Dansin dated 11 June 2021  178 "Submission "  179 "Submission Statement of Significance "  180 "Courses of surveyed map – version 12 "  181 "Email in relation to the Banyule Flats Area Friends of Banyule  182 13/07/21 Email filing material requested by the Panel (Documents 183 and 184)  183 "Aerial image of Billabongs "  184 "Excerpt from the Witness Statement of Mr Kern – Aerial map of Billabongs "  185 "Proponent's Final Version of the Incorporated Document Marked-up version of Council's Clean Version)  186 "Email filing submission and attachments Ms Curry  187 "Submission "  188 "Attachment 1 - Photos Purves Road, Arthurs Seat "  189 "Attachment 2 - North East Link Project details "  190 "Attachment 4 – Signage "  191 "Attachment 5 - Stornwater & Risk "  192 "Attachment 5 - Stornwater & Risk "  193 "Attachment 5 - Stornwater & Risk "  194 "Attachment 5 - Stornwater & Risk "  195 "Attachment 5 - Stornwater & Risk "  196 "Attachment 5 - Stornwater & Risk "  197 "Attachment 5 - Stornwater & Risk "  198 "Attachment 5 - Stornwater & Risk "  199 "Attachment 5 - Stornwater & Risk "  190 "Attachment 5 -	169	u	farra riats negion environment and water Presentation (Daniel		
172 9/07/21 Closing submission Council 173 " Closing submission Proponent 174 " Contour plan " 175 " Directory of important wetlands " 176 " Bulleen Land Use Framework Plan - Aboriginal Cultural Heritage Assessment " 177 " Email chain and attachments between Ms Jobing and Mr Dansin dated 11 June 2021 178 " NELP – Environmental Management Framework dated 23 January 2021 179 " Sunbury Rings Statement of Significance " 180 " Courses of surveyed map - version 12 " 181 " Email filing material requested by the Panel (Documents 183 and 184) 182 13/07/21 Email filing material requested by the Panel (Documents 183 and 184) 183 " Aerial image of Billabongs " 184 " Excerpt from the Witness Statement of Mr Kern – Aerial map of Billabongs " 185 " Proponent's Final Version of the Incorporated Document Marked-up version of Council's Clean Version) 186 " Email filing submission and attachments Ms Curry 187 " Submission " 188 " Attachment 1 - Photos Purves Road, Arthurs Seat " 189 " Attachment 3 - Road Network " 190 " Attachment 3 - Road Network " 191 " Attachment 5 - Stormwater & Risk " 192 " Attachment 5 - Stormwater & Risk " 193 " Attachment 5 - Stormwater & Risk " 194 " Attachment 5 - Stormwater & Risk " 195 " Attachment 5 - Stormwater & Risk " 196 " Attachment 5 - Stormwater & Risk " 197 " Attachment 5 - Stormwater & Risk " 198 " Attachment 5 - Stormwater & Risk " 199 " Attachment 5 - Stormwater & Risk " 190 " Attachment 5 - Stormwater & Risk " 190 " Attachment 5 - Stormwater & Risk " 190 " Attachment 5 - Stormwater & Risk " 190 " Attachment 5 - Stormwater & Risk " 190 " Attachment 5 - Stormwater & Risk " 190 " Attachment 5 - Stormwater & Risk " 190 " Attachment 5 - Stormwater & Risk " 191 " Attachment 5 - Stormwater & Risk " 191 " Attachment 5 - Stormwater & Risk " 191 " Attachment 5 - Stormwater & Risk " 191 " Attachment 5 - Stormwater & Risk " 191 " Attachment 5 - Stormwater & Risk " 192 " Attachment 5 - Stormwater & Risk " 193 " Attachment 5 - Stormwater & Risk " 194 " Attachment 5 - Stormwater & Risk " 195 " Attachmen	170	u	Incorporated Document – tracked		
173       " Closing submission       Proponent         174       " Contour plan       "         175       " Directory of important wetlands       "         176       " Bulleen Land Use Framework Plan - Aboriginal Cultural Heritage Assessment       "         177       " Email chain and attachments between Ms Jobing and Mr Dansin dated 11 June 2021       "         178       " NELP - Environmental Management Framework dated 23 January 2021       "         180       " Courses of surveyed map - version 12       "         181       " Email in relation to the Banyule Flats Area       Friends of Banyule         182       13/07/21       Email filling material requested by the Panel (Documents 183 and 184)       Proponent         183       " Aerial image of Billabongs       "         184       " Excerpt from the Witness Statement of Mr Kern – Aerial map of Billabongs       "         185       " Proponent's Final Version of the Incorporated Document Marked-up version of Council's Clean Version)       "         186       " Email filling submission and attachments       Ms Curry         187       Submission       "         188       " Attachment 1 - Photos Purves Road, Arthurs Seat       "         189       " Attachment 3 - Road Network       "         190       " Attachment 4 – Signag	171	"	Incorporated Document – tracked	Ms Roberts	
174 " Contour plan " 175 " Directory of important wetlands " 176 " Bulleen Land Use Framework Plan - Aboriginal Cultural Heritage Assessment " 177 " Email chain and attachments between Ms Jobing and Mr Dansin dated 11 June 2021 " 178 " NELP - Environmental Management Framework dated 23 January 2021 " 179 " Sunbury Rings Statement of Significance " 180 " Courses of surveyed map - version 12 " 181 " Email in relation to the Banyule Flats Area Friends of Banyule 182 13/07/21 Email filling material requested by the Panel (Documents 183 and 184) " 183 " Aerial image of Billabongs " 184 " Excerpt from the Witness Statement of Mr Kern - Aerial map of Billabongs " 185 " Proponent's Final Version of the Incorporated Document Marked-up version of Council's Clean Version) " 186 " Email filling submission and attachments Ms Curry 187 " Submission " 188 " Attachment 1 - Photos Purves Road, Arthurs Seat " 189 " Attachment 2 - North East Link Project details " 190 " Attachment 3 - Road Network " 191 " Attachment 4 - Signage "	172	9/07/21	Closing submission	Council	
175 " Directory of important wetlands " 176 " Bulleen Land Use Framework Plan - Aboriginal Cultural Heritage Assessment 177 " Email chain and attachments between Ms Jobing and Mr Dansin dated 11 June 2021 178 " NELP – Environmental Management Framework dated 23 January 2021 179 " Sunbury Rings Statement of Significance " 180 " Courses of surveyed map - version 12 " 181 " Email in relation to the Banyule Flats Area Friends of Banyule 182 13/07/21 Email filling material requested by the Panel (Documents 183 and 184) " 183 " Aerial image of Billabongs " 184 " Excerpt from the Witness Statement of Mr Kern – Aerial map of Billabongs " 185 " Proponent's Final Version of the Incorporated Document Marked-up version of Council's Clean Version) 186 " Email filling submission and attachments Ms Curry 187 " Submission " 188 " Attachment 1 - Photos Purves Road, Arthurs Seat " 189 " Attachment 2 - North East Link Project details " 190 " Attachment 3 - Road Network " 191 " Attachment 4 – Signage " 192 " Attachment 5 - Stormwater & Risk "	173	u	Closing submission	Proponent	
Bulleen Land Use Framework Plan - Aboriginal Cultural Heritage Assessment  Email chain and attachments between Ms Jobing and Mr Dansin dated 11 June 2021  NELP - Environmental Management Framework dated 23 January 2021  Sunbury Rings Statement of Significance "  Courses of surveyed map - version 12 "  Email in relation to the Banyule Flats Area Friends of Banyule  182 13/07/21 Email filing material requested by the Panel (Documents 183 and 184)  Excerpt from the Witness Statement of Mr Kern - Aerial map of Billabongs "  Excerpt from the Witness Statement of Mr Kern - Aerial map of Billabongs "  Proponent's Final Version of the Incorporated Document Marked-up version of Council's Clean Version)  Email filing submission and attachments Ms Curry  Submission "  Attachment 1 - Photos Purves Road, Arthurs Seat "  Attachment 2 - North East Link Project details "  Attachment 3 - Road Network "  4ttachment 4 - Signage "  Attachment 5 - Stormwater & Risk "  Attachment 5 - Stormwater & Risk "  Email Cultural Heritage "  "  "  "  Attachment 5 - Stormwater & Risk "  "  "  "  "  "  "  "  "  "  "  "  "	174	u	Contour plan	u	
Assessment  Email chain and attachments between Ms Jobing and Mr Dansin dated 11 June 2021  NELP – Environmental Management Framework dated 23 January 2021  Sunbury Rings Statement of Significance "  Sunbury Rings Statement of Significance "  Email in relation to the Banyule Flats Area Friends of Banyule  181 "Email filing material requested by the Panel (Documents 183 and 184)  Email filing material requested by the Panel (Documents 183 and 184)  Aerial image of Billabongs "  Excerpt from the Witness Statement of Mr Kern – Aerial map of Billabongs "  Proponent's Final Version of the Incorporated Document Marked-up version of Council's Clean Version)  Email filing submission and attachments Ms Curry  Submission "  Attachment 1 - Photos Purves Road, Arthurs Seat "  Attachment 2 - North East Link Project details "  Attachment 3 - Road Network "  Attachment 4 – Signage "  Attachment 5 - Stormwater & Risk "  Attachment 5 - Stormwater & Risk "  "  Attachment 5 - Stormwater & Risk "  "  **  **  **  **  **  **  **  **  *	175	u	Directory of important wetlands	u	
It and thair at attachments between Ms Jobing and Min Dahshid dated 11 June 2021    NELP - Environmental Management Framework dated 23 January 2021   Sunbury Rings Statement of Significance	176	u		u	
January 2021  179 "Sunbury Rings Statement of Significance "  180 "Courses of surveyed map - version 12 "  181 "Email in relation to the Banyule Flats Area Friends of Banyule  182 13/07/21 Email filing material requested by the Panel (Documents 183 and 184)  183 "Aerial image of Billabongs "  Excerpt from the Witness Statement of Mr Kern – Aerial map of Billabongs "  185 "Proponent's Final Version of the Incorporated Document Marked-up version of Council's Clean Version)  186 "Email filing submission and attachments Ms Curry  187 "Submission "  188 "Attachment 1 - Photos Purves Road, Arthurs Seat "  189 "Attachment 2 - North East Link Project details "  190 "Attachment 3 - Road Network "  191 "Attachment 4 - Signage "  192 "Attachment 5 - Stormwater & Risk "  198 "Attachment 5 - Stormwater & Risk "  199 "Attachment 5 - Stormwater & Risk "  190 "	177	u		u	
### Courses of surveyed map - version 12 ###################################	178	u		u	
181 "Email in relation to the Banyule Flats Area Friends of Banyule  182 13/07/21 Email filing material requested by the Panel (Documents 183 and 184)  183 "Aerial image of Billabongs "  184 "Excerpt from the Witness Statement of Mr Kern – Aerial map of Billabongs "  185 "Proponent's Final Version of the Incorporated Document Marked-up version of Council's Clean Version)  186 "Email filing submission and attachments Ms Curry  187 "Submission "  188 "Attachment 1 - Photos Purves Road, Arthurs Seat "  189 "Attachment 2 - North East Link Project details "  190 "Attachment 3 - Road Network "  191 "Attachment 4 – Signage "  192 "Attachment 5 - Stormwater & Risk "  198 "Attachment 5 - Stormwater & Risk "  199 "Attachment 5 - Stormwater & Risk "  190 "Attachment 5 - Stormwater & Risk "  180 "  18	179	u	Sunbury Rings Statement of Significance	u	
182 13/07/21 Email filing material requested by the Panel (Documents 183 and 184)  183 "Aerial image of Billabongs "  184 "Excerpt from the Witness Statement of Mr Kern – Aerial map of Billabongs "  185 "Proponent's Final Version of the Incorporated Document Marked-up version of Council's Clean Version) "  186 "Email filing submission and attachments Ms Curry  187 "Submission "  188 "Attachment 1 - Photos Purves Road, Arthurs Seat "  189 "Attachment 2 - North East Link Project details "  190 "Attachment 3 - Road Network "  191 "Attachment 4 – Signage "  192 "Attachment 5 - Stormwater & Risk "  198 "Attachment 5 - Stormwater & Risk "  199 "Attachment 5 - Stormwater & Risk "  189 "Attachment 5 - Stormwater & Risk "  180 "	180	"	Courses of surveyed map - version 12	"	
184)  183 " Aerial image of Billabongs "  184 " Excerpt from the Witness Statement of Mr Kern – Aerial map of Billabongs "  185 " Proponent's Final Version of the Incorporated Document Marked-up version of Council's Clean Version)	181	u	Email in relation to the Banyule Flats Area		
Excerpt from the Witness Statement of Mr Kern – Aerial map of Billabongs  185 "Proponent's Final Version of the Incorporated Document Marked-up version of Council's Clean Version)  186 "Email filing submission and attachments Ms Curry  187 "Submission "  188 "Attachment 1 - Photos Purves Road, Arthurs Seat "  189 "Attachment 2 - North East Link Project details "  190 "Attachment 3 - Road Network "  191 "Attachment 4 – Signage "  192 "Attachment 5 - Stormwater & Risk "  "  ***  ***  **  **  **  **  **  **	182	13/07/21		Proponent	
Billabongs  185 " Proponent's Final Version of the Incorporated Document Marked-up version of Council's Clean Version)  186 " Email filing submission and attachments Ms Curry  187 " Submission "  188 " Attachment 1 - Photos Purves Road, Arthurs Seat "  189 " Attachment 2 - North East Link Project details "  190 " Attachment 3 - Road Network "  191 " Attachment 4 – Signage "  192 " Attachment 5 - Stormwater & Risk "  " Attachment 5 - Stormwater & Risk "  " " " " " " " " " " " " " " " " " "	183	u	Aerial image of Billabongs	и	
Marked-up version of Council's Clean Version)  186 "Email filing submission and attachments Ms Curry  187 "Submission  4ttachment 1 - Photos Purves Road, Arthurs Seat "  189 "Attachment 2 - North East Link Project details "  190 "Attachment 3 - Road Network "  191 "Attachment 4 – Signage "  192 "Attachment 5 - Stormwater & Risk "	184	u	·	и	
187 " Submission "  188 " Attachment 1 - Photos Purves Road, Arthurs Seat "  189 " Attachment 2 - North East Link Project details "  190 " Attachment 3 - Road Network "  191 " Attachment 4 – Signage "  192 " Attachment 5 - Stormwater & Risk "	185	u	·	u	
188 " Attachment 1 - Photos Purves Road, Arthurs Seat "  189 " Attachment 2 - North East Link Project details "  190 " Attachment 3 - Road Network "  191 " Attachment 4 – Signage "  192 " Attachment 5 - Stormwater & Risk "	186	u .	Email filing submission and attachments	Ms Curry	
189 " Attachment 1 - Photos Purves Road, Arthurs Seat  189 " Attachment 2 - North East Link Project details "  190 " Attachment 3 - Road Network "  191 " Attachment 4 – Signage "  192 " Attachment 5 - Stormwater & Risk "	187	u	Submission	и	
190 " Attachment 3 - Road Network "         191 " Attachment 4 – Signage "         192 " Attachment 5 - Stormwater & Risk "	188	u	Attachment 1 - Photos Purves Road, Arthurs Seat	и	
191 " Attachment 4 – Signage "  192 " Attachment 5 - Stormwater & Risk "	189	"	Attachment 2 - North East Link Project details	u	
192 " Attachment 5 - Stormwater & Risk "	190	"	Attachment 3 - Road Network	u	
152 Attaciment 5 - Stormwater & risk	191	u .	Attachment 4 – Signage	u	
193 " Attachment 6 - Preliminary Signage Strategy June 2017 "	192	и	Attachment 5 - Stormwater & Risk	u	
	193	"	Attachment 6 - Preliminary Signage Strategy June 2017	u	

Page 102 of 115

# Item: 5.2 Attachment 1: Banyule Planning Scheme Amendment C107 Planning Panel Report, 19 August 2021

Banyule Planning Scheme Amendment C107bany | Panel Report | 19 August 2021

# Appendix D Panel preferred version of the Incorporated Document

**Tracked Added** 

Tracked Deleted

Page 103 of 115

tem: 5.2	Attachment 1: Banyule Planning Scheme Amendment C10	7 Planning Panel Report,
		19 August 2021

# BANYULE PLANNING SCHEME Incorporated Document

Treetop Adventure Park
340-680 The Boulevard, Ivanhoe East

September 2020 Insert new date

This document is an Incorporated Document in the Banyule Planning Scheme pursuant to Section 6(2)(j) of the Planning and Environment Act 1987

Page 104 of 115

#### 1.0 INTRODUCTION

This document is an Incorporated Document in the Schedules to 45.12 and 72.04 of the Banyule Planning Scheme (the scheme).

The land identified in Clause 3.0 of this document may be used and developed in accordance with the specific controls contained in Clauses 5.0 and 6.0 of this Document.

The provisions of this document prevail over any contrary or inconsistent provision in the scheme.

#### 2.0 PURPOSE

The purpose of this Incorporated Document is to allow the use and development of the land described in Clause 3.0 of this Incorporated Document for an outdoor recreation facility (treetop adventure park), removal of native vegetation and display of advertising signage, generally in accordance with the plans forming part of this Incorporated Document and subject to Clause 6.0 of this Incorporated Document.

## 3.0 ADDRESS OF THE LAND

This document applies to part of the land within the Yarra Flats Park, 340 to 680 The Boulevard, Ivanhoe East, which is affected by Specific Controls Overlay 13 (SCO13) and which is more particularly identified as Subject Site in Figure 1 below.

The Subject Site is described as:

- The eastern portion of Crown Allotment 2E within the Parish of Keelbundora, created by instrument MI121222X, in Crown Diagram CD048476M; and
- The north-eastern portion of Crown Allotment 2H within the Parish of Keelbundora, created by instrument MI121225R, in Crown Diagram CD048477K.



Figure 5: Land subject to this incorporated document outlined in blue

Page 105 of 115

#### 4.0 EXEMPTION FROM PLANNING SCHEME PROVISIONS

Despite any provision to the contrary or any inconsistent provision in the scheme, no planning permit is required for, and no planning provision in the scheme operates to prohibit, restrict or regulate the use and development for the purposes of the development allowed by this document.

#### 5.0 WHAT THIS DOCUMENT ALLOWS

This Incorporated Document allows for the area identified as Treetop Activity Area (the site) to be used and developed for an outdoor recreation facility (treetop adventure park), removal of native vegetation and display of advertising signage and for access, car parking and signage associated with the permitted use and development to occur within the broader area identified as the Subject Site, generally in accordance with the Incorporated Plans listed below and those referenced in clause 6.0 of this Incorporated Document.

The Incorporated Plans include any plan, document or report required to be approved under Clause 6.0 and also includes the following:

- Treetop Adventure Park Site Plan dated 15 June 2021 Version 10 as shown in Figure
- Site Plan Administration Offices prepared by Josh Clarke dated 15 June 2021 (Amendment C Revision 2) modified to show the location of the reception/ticketing and harnessing areas
- Elevations prepared by Josh Clarke dated 15 June 2021 (Amendment C Revision 2)
- Chapter 8 and Chapter 9 of the Practical Ecology Flora and Fauna Assessment,
   Native Vegetation Impact Assessment and Land Management Plan, Yarra Flats

   Treetop Adventure Park, Ivanhoe East, 21 June 2021 Practical Ecology, [insert new date] (the Flora and Fauna Assessment)
- Arboricultural Tree Health and Hazard Assessment, Treetop Adventure Park, Yarra Flats prepared by Advanced Treescape Consulting, dated 31 August 2018 with addendum dated 25 February 2019 by Advanced Tree Consulting (the Arboricultural Tree Health and Hazard Assessment)
- Preliminary Signage Strategy Treetops at Yarra Flats by Treetops dated June 2017 [insert new date]

and including any amendment of the documents forming the Incorporated Plans that may be approved by the Responsible Authority from time to time under the clauses of this Incorporated Document or any changes that may be required by an approved Cultural Heritage Management Plan.

Page 106 of 115



Figure 6: Treetop Adventure Park Site Plan

## 6.0 THE FOLLOWING CONDITIONS APPLY TO THIS DOCUMENT:

#### General

- 6.1 The development as shown on the 'Incorporated Plans' including signage must not be altered or modified except with the written consent of the public land manager and the Responsible Authority.
- 6.2 Unless otherwise agreed in writing by the Responsible Authority, the use and development allowed by this Incorporated Document must not commence until:
  - (a) The Tree Management & Protection Plan as required by Condition 6.7 is approved by the Responsible Authority.
  - (b) The tree protection measures required by the approved Tree Management and Protection Plan are installed to the satisfaction of the Public Land Manager and the Responsible Authority.
  - (c) The Construction Management Plan as required by Condition 6.289 is approved by the Responsible Authority.
  - (d) A separate application, direct to Melbourne Water, is made for any new or modified storm water connection to Melbourne Water's drains or watercourses as required by Condition 6.347 is approved.
  - (e) A Flood Management Plan for the Treetop Activity Area has been prepared to the satisfaction of Melbourne Water as required by Condition 6.35.
  - (f) An agreement entered into with Melbourne Water and Parks Victoria as per condition 6.3841.

Page 107 of 115

- (g) A Fauna Management Plan has been prepared to the satisfaction of the Responsible Authority as required by condition 6.6.
- (h) A Parking Plan has been prepared to the satisfaction of the Responsible Authority as required by condition 6.22.
- A Green Travel Plan has been prepared to the satisfaction of the Responsible Authority as required by condition 6.234.
- (j) A Safety Management Plan for operation of the Treetop Activity Area to address risk management, customer training and team member training for safety and emergency management to the satisfaction of Parks Victoria. the public land manager.
- (I) A Cultural Heritage Management Plan has been approved for the activity in accordance with the Aboriginal Heritage Act 2006.
- (k) The plan identifying the shipping containers is to be amended to show that the shipping containers as being clad in timber and that any painted or coloured surfaces of the administration area structures be finished in muted tones to the satisfaction of the Responsible Authority.

#### Landscaping and restoration plan

- 6.3 No environmental weeds as identified in "Banyule Weed Management Strategy 2006" and the "Yarra River Frontage Weed Action Plan 2007" shall be planted on the site or allowed to establish and the site must be managed and maintained to exclude those weeds
- 6.4 All landscaping <u>works</u>, revegetation and supplementary planting must be <u>undertaken</u> generally in accordance with measures recommended in Chapters 8 and 9 of the <u>Practical Ecology</u> Flora and Fauna Assessment, <u>dated 21 June 2021</u>.
- 6.5 Landscaping works set out Chapters 8 and 9 of the Flora and Fauna Assessment dated 21 June 2021 must be carried out and then maintained to the satisfaction of the public land manager and Responsible Authority.

#### Fauna Management Plan

6.6 A Fauna Management Plan (**FMP**) to the satisfaction of the public land manager must be submitted to, and approved in writing by, the Responsible Authority. When approved the FMP will form part of this Incorporated Document. The FMP must address the requirement for <u>baseline and</u> ongoing monitoring of the <u>use of the</u> site by both significant <u>fauna</u> and <u>common wildlife locally occurring fauna</u>, as well as measures to mitigate <u>any potential impacts of the proposal impacts to individuals/populations should these species occur.</u>

#### Tree Management & Protection Plan

- 6.7 A Tree Management & Protection Plan (TMPP) to the satisfaction of the public land manager and in accordance with condition 6.8, must be submitted to, and approved in writing by, the Responsible Authority. The TMPP must be prepared by suitably qualified and experienced arborists and ecologists in relation to the management and maintenance of all retained trees within the site. When approved, the TMPP will form part of this Incorporated Document.
- 6.8 The TMPP must include and provide for (but not be limited to):
  - (a) The management and protection of trees generally in accordance with AS4970-2009 and the recommendations contained in Chapter 8 and 9 of the Practical Ecology-Flora and Fauna Assessment, June 2021

Page 108 of 115

- (b) All aerial devices and platforms to be affixed in place by minimising any punctures to any trees;
- (c) Any recommended down time for particular trees to be rested from time to time;
- (d) The design modifications and particular construction/assembly techniques set out in the <u>Arboricultural Tree Health and Hazard Assessment Arborist</u> Report authored by Russell Kingdom 31/08/2018;
- Measures proposed for tree protection and the identification of those trees which are to be subject to an established Tree Protection Zone (TPZ);
- (f) The types of footings which may only be installed within TPZs;
- (g) Details of how root systems of the trees within TPZ's are to be managed-;
- (h) What extent of canopy works such as pruning are proposed (noting limits on canopy pruning set out in this Incorporated Document);
- (i) Any initial remedial pruning works that is required;
- Supervision timetable and certification (sign off sheet) of tree management activities undertaken by the suitably qualified project arborist to the satisfaction of the Responsible Authority;
- (k) All areas where ground protection systems will be installed;
- (I) Any services are to avoid being located within a TPZ;
- (m) The TMPP must also provide for:
  - A suitably qualified project arborist to supervise any activity within any TPZ.
  - (ii) A suitably qualified project arborist must be present during any excavation works within any TPZ.
  - (iii) Any root severance or works within a TPZs must be carried out so as to not adversely impact the health and or stability of the tree. No roots over 25 millimetres in diameter may be severed.
- (n) Any weeds located within a TPZ are to be removed and the area managed in accordance with the approved TMPP and Landscape and Restoration Plan to the satisfaction of the Responsible Authority.
- (o) Any proposed protective fencing.
- (p) During construction of the development where a Tree Protection Zone is to exclude access, fixed signs are to be provided on all visible sides of any Tree Protection Fencing, stating "Tree Protection Zone – No entry without permission from Banyule City Council".
- (q) Appropriate ground protection measures.
- (r) A management regime for all trees during the preparation, construction and postconstruction phases of the development. Matters to be addressed, as appropriate:
  - (i) Ithe location/design of tree protection fencing
  - (ii) Mmulching/ watering requirements
  - (iii) Requirements regarding any suitable excavation

Page 109 of 115

- (iv) Wweed removal/control measures
- (v) Oengoing maintenance regime of apparatus attached to trees
- (vi) Emergency works/response procedure
- (s) Cabling if any.; and
- (t) Inspection for tree hollows to be undertaken prior to the construction process.
- (u) A detailed monitoring regime.
- (v) Consideration of arboricultural best practice in designing and selecting apparatus to attach course components, such as platforms, such that the use of punctures if further avoided.
- (w) Retention of pruned deadwood, logs and hollows either within the Treetop Activity Area or Subject Site.

The TMPP must have regard to the recommendations contained in Chapter 8 and 9 of the Practical Ecology Flora and Fauna Assessment dated June 2021.

6.9 The approved TMPP must be implemented to the satisfaction of the Responsible Authority. Written confirmation from a suitably qualified project arborist that all measures identified in the TMPP have been implemented prior to the commencement of the use must be provided to the satisfaction of the Responsible Authority.

#### Works

6.10 Except with the consent of the Responsible Authority, all buildings and works for the construction of the development (as shown on the plans forming part of this Incorporated Document) must not alter the existing ground level or topography of the land.

### Tree Protection / Landscaping

### Tree Protection Zone

6.11 Unless otherwise agreed in writing by the Responsible Authority, prior to the commencement of works on the site the any TPZ's identified in the TMPP must be established. At least 14 days prior to the commencement of works a 'Statement of Compliance' (from a suitably qualified project arborist) which must include photographic evidence of requirements to the satisfaction of the Responsible Authority 6.10(d). This correspondence must be sent to enquiries@banyule.vic.gov.au. Once installed the TPZ must be maintained until the conclusion of works to the satisfaction of the Responsible Authority.

#### Native vegetation removal and offsets

- 6.12 Prior to the removal, lopping or destruction of any native vegetation:
  - (a) The proponent must secure the specific offset amount of 0.168 species of habitat units of habitat for grey-headed flying fox Pteropus poliocephalus.
  - (b) Evidence of a security agreement for the offset (including an Offset Management Plan) must be provided to the satisfaction of the Responsible Authority.
- 6.13 Any native vegetation removal approved by this Incorporated Document must be in accordance with:
  - (a) Be undertaken in accordance with: Chapter 8 and Chapter 9 of the Practical

    Ecology Flora and Fauna Assessment dated June 2021 including being no more than:

Page 110 of 115

- (i) 0.029 hectares of total loss; and
- (ii) 0.38 hectares of partial loss.
- (b) Avoid the lopping of trees containing hollows.
- 6.14 No additional native vegetation (other than that approved by this Incorporated Document or exempt from planning permission under the provisions of the Banyule Planning Scheme) shall be damaged, removed, destroyed or lopped without the further written consent of the Responsible Authority.

#### Pruning to Australian Standards

6.15 All tree pruning is to be carried out by a trained and competent arborist who has a thorough knowledge of tree physiology and pruning methods. Pruning should generally be carried out in accordance with Australian Standard AS4373 Pruning of Amenity Trees but subject to the desirability of avoiding the removal of any tree hollows to the satisfaction of the Responsible Authority. Tree pruning must not result in the removal of more than 15 per cent % of the total live canopy of each individual tree.

# **Extent of Pruning**

6.16 Pruning of trees is to be restricted to the removal of deadwood and minor weight reduction, unless in accordance with the approved TMPP and to ensure the historic viewlines are not interrupted, to satisfaction of the Responsible Authority.

#### Amenity

- 6.17 The site must be kept neat and tidy at all times and its appearance must not, in the opinion of the Responsible Authority, adversely affect the amenity of the locality.
- 6.18 Outdoor lighting must be kept to a minimum and designed, baffled and located to the satisfaction of the Responsible Authority such that no direct light is emitted outside the boundaries of the site. Any lighting must be turned off outside operating hours.
- 6.19 All rubbish bins must have self-closing lids and/or be designed to withstand the effects of wind and access by birds, vermin and foxes.
- 6.20 Sound amplification equipment or loudspeakers must not be used in outside areas.

# **Hours of Operation**

- 6.21 Except with the prior written consent of the Responsible Authority, the use allowed by this document may only operate between the following times:
  - (a) 9:00am 6.00pm daily from between the 25 September to and 26 April inclusive, except Christmas Day, until 6.00pm;
  - (b) On any other day, except Christmas day: 9.00am 4.30pm daily;
  - (c) Notwithstanding parts a) and b) the use must be closed to the public on days of declared Extreme and Code Red fire danger;
  - (d) The use must not operate on Christmas Day-;
  - (e) The hours of operation shall be clearly displayed at the entrance to the site to the satisfaction of the Responsible Authority -

except that emergency maintenance may be undertaken at any time.

# Car, bus and bicycle Pparking / Access

6.22 A Parking Plan which shows bicycle, car and bus parking areas to be provided or used to the satisfaction of the Responsible Authority, must be submitted to, and

Page 111 of 115

approved in writing by, the Responsible Authority. Areas set aside for the parking and movement of vehicles (including any bus parking) must be kept clearly line marked to the satisfaction of the Responsible Authority. Bicycle parking areas must be clearly designated.

6.23 A Green Travel Plan to the satisfaction of the Responsible Authority, must be submitted to, and approved in writing by, the Responsible Authority. The Green Travel Plan must demonstrate how the business will encourage the use of sustainable transport by visitors and staff and provide for bicycle parking. This should include the use of Public Transport and cycling routes to and from the Subject Site.

#### Signage

- 6.24 The location and details of the sign(s) and sign structure(s) including colours and materials must be generally in accordance with the signage shown ion the Preliminary Signage Strategy Treetops at Yarra Flats by Treetops dated June 2017 [insert new date].
- 6.25 Flashing or intermittent lighting must not be used in the sign(s) permitted by this Incorporated Document.
- 6.26 The sign(s) permitted by this document must not be floodlit or illuminated by external lights except with the prior written consent of the Responsible Authority.
- 6.27 The sign(s) permitted by this document must be maintained in good condition to the satisfaction of the Responsible Authority.

#### **Construction Management Plan**

- 6.28 Before the development starts, a Construction Management Plan (CMP) (three copies), to the satisfaction of the Responsible Authority, must be submitted to and approved by the Responsible Authority. When approved, the plan will form part of this Incorporated Document. The CMP must address the following matters:
  - (a) Mmeasures to minimise the impact of construction vehicles arriving at, queuing, and departing from the site. No construction vehicles are to enter the Treetop Activity Area;
  - a) Mmeasures to accommodate the private vehicles of workers/ tradespersons;
  - b) Aa prohibition of non-native animals such as dogs on the site;
  - c) <u>D</u>details of the location of all construction equipment and facilities, including delivery points, storerooms, toilets, temporary offices and workers' facilities;
  - d) Mmeasures to minimise the generation and dispersal of dust;
  - e) Mmeasures to avoid or minimise impacts to native vegetation and fauna habitat;
  - f) Mmeasures to avoid or minimise soil disturbance;
  - g) Deletails of a 24 hour hotline for access to a contact person or project manager accountable for the project and compliance with the CMP;
  - Aarrangements for waste collection and other services to be provided during construction;
  - Mmeasures to ensure that during construction, vehicles, machinery and equipment, and construction materials including fill brought to the site are free of weeds and pathogens to prevent the introduction and spread of weeds and pathogens, in particular Cinnamon Fungus (Phytophthora cinnamomi).

Page 112 of 115

- Mmeasures as necessary to the satisfaction of the Responsible Authority to address any matters set out in an approved cultural heritage management plan.
- 6.29 Before any road and drainage works associated with the development start, detailed construction plans to the satisfaction of the Responsible Authority and the public land manager must be submitted to and approved by the Responsible Authority. When approved, the plans will form part of this Incorporated Document. The detailed construction plans must be drawn to scale with dimensions and three copies must be provided. All development and works constructed or carried out must be in accordance with the plans forming part of this Incorporated Document.

### Barbeques and fireplaces

6.30 No barbeques or fireplaces are to be installed and used within the area identified as Treetop Activity Area.

#### **Environmental Weeds**

6.31 No environmental weeds as identified in "Banyule Weed Management Strategy 2006" and the "Yarra River Frontage Weed Action Plan 2007" shall be planted on the site or allowed to invade the site and the site must be managed and maintained to exclude weeds.

#### **Transmission Line**

6.31 Any proposed development including roads, earthworks or landscaping within 60 metres of the Transmission line must be referred to AusNet Transmission Group for approval prior to the commencement of any works on site.

#### Completion of External Ropes Course

6.31 Before the use starts, or by such later date as is approved by the Responsible Authority in writing, the external ropes course, including all stations and ancillary structures and connecting pathways, as shown on the plans forming part of this Incorporated Document must be completed to the satisfaction of the Responsible Authority.

# **Melbourne Water Conditions**

- 6.32 Prior to the endorsement of plans, a Flood Mmanagement Pplan must be submitted to the satisfaction of the Responsible Authority and Melbourne Water addressing Melbourne Water's conditions. The Flood Mmanagement Pplan must be prepared on the assumption that the proposed outdoor recreation facility will be located for the term of its lease or unless otherwise required to be removed or abandoned.
- 6.33 The two new shipping containers used for administration and temporary storage must be anchored to the ground to the satisfaction of the Responsible Authority and Melbourne Water so as to avoid being washed away by flood water in large storm event. The shipping containers must only be used for the administration and temporary storage of equipment necessary for the operation of the ropes course, noting that they will be subject to frequent and significant inundation from the Yarra River.
- 6.34 Prior to the commencement of works, a separate application, direct to Melbourne Water, must be made for any new or modified storm water connection to Melbourne Water's drains or watercourses. Prior to accepting an application, evidence must be provided demonstrating that the Responsible Authority considers that it is not feasible to connect to the local drainage system.
- 6.35 Any earthworks must be done such that the volume of cutting within the floodplain is equivalent or greater than the volume of filling (i.e. balance cut and fill). Prior to the commencement of works, all reports, computations and assessments required by

Page 113 of 115

- Melbourne Water must be submitted to the satisfaction of Melbourne Water for approval.
- 6.36 Any new fencing or gates within the flood-affected area must be open style (50 per cent %) of construction up to 600mm above the flood level or timber paling, to allow for the conveyance of overland flow.
- 6.37 Any external decking or stairs within the flood-affected area must be constructed with unenclosed foundations (i.e. treads and stringers only, no risers on the stairs), and remain open underneath into the future, to allow for the passage of overland flows.
- 6.38 Prior to the commencement of works, an agreement must be entered into by the operator of the use with Melbourne Water and Parks Victoria to provide for the following:
  - (a) Disclosure of the likely future inundation to the ropes course area. Agreement on the management regime of the ropes course/billabong area including the timing, frequency and notice period regarding Melbourne Water's release of flow into the billabongs;
  - (b) Agreement on access arrangements for the billabong areas; and
  - (c) The shipping containers must only be used for administration and the temporary storage of equipment and administration as reasonably necessary for the operation of the ropes course.

#### 7.0 EXPIRY OF PROVISIONS

- 7.31 This Incorporated Document will expire if any of the following circumstances apply:
  - (a) The development is not started within two years of the approval date of Amendment C107bany.
  - The development is not completed within four years of the approval date of Amendment C107bany.

The expiry dates may be extended by consent of the Responsible Authority if a request is made in writing before this Incorporated Document expires.

These notes below are explanatory only and do not form part of this incorporated Document.

#### 8.0 NOTES

#### 8.31 Memorandum of Consent for Works

Council's Construction Department must supervise all works undertaken on Council assets within private property, Council Reserves, easements, drainage reserves and/or road reserves, including connection of the internal drainage system to the existing Council assets. Prior to the commencement of any works, an application must be made and a permit received for:

- A "Memorandum of Consent for Works" for any works within the road reserve;
- A "Drainage Connection Permit" for any works other than within a road reserve.

# 8.32 Building Permit Required

A Building Permit must be obtained prior to the commencement of any works associated with the proposed development.

# 8.33 Asset Inspection Fee

Page 114 of 115

# Item: 5.2 Attachment 1: Banyule Planning Scheme Amendment C107 Planning Panel Report, 19 August 2021

Banyule Planning Scheme Amendment C107bany | Panel Report | 19 August 2021

Prior to the commencement of building works on site in accordance with Local Law 1, a non-refundable Asset Inspection Fee is payable to Council for the inspection of existing Council assets. For further information in relation to this process and the relevant fee please contact Council's Construction Department on 9490 4222.

#### 8.34 Building Site Code of Practice

All construction works must comply with the requirements of the 'Building Site Code of Practice – Banyule City Council'. A copy of the Code is available on the Banyule City Council website or at Council Service Centres.

**End of Document** 

Page 115 of 115

				RFX Planned Release Date Su											Sustainable				
Banyule City Co	ouncil - Sourcing Plan FY2021-22				QI		Q2		22		Q3			Q4		1	Procur	ement tunities	
Current Contract #	Contract Description	Directorate	Qtr 21/22	Jul	Aug	Sep	Oct	Nov	Dec	Jan	Feb	Mar	Apr	May	Jun	envir	Socia I Busin ess	Econ omic	Econ omic (JC)
2020/21 - Carry O	ver Public Tenders/RFQs - Under Evaluation																		
1113-2021	Sportsfield Maintenance Services inc Synthetic grass (prev P&G Panel)	Assets & City Services	Q1													М	н	н	н
1101-2021	Bushland Management (prev P&G Panel)	Assets & City Services	Q1													н	н	L	L
0880-2016	Playground Replacement Program (Supply & Install Playgrounds)	Assets & City Services	Q1													н	м	н	м
LA0013	Hygiene Serivce Agreement # 54057964	Assets & City Services	Q1													М	н	н	н
1128-2021	Mattress recycling	Assets & City Services	Q1													м	L	н	L
0900-2017	Urban Design & Street Scape Consultancy Services (prev P&G Panel)	City Development	Q1													н	м	м	м
1116-2021	Design, supply, installation & maintenance of Electronic Parking Management System	City Development	Q1													М	м	L	L
0922-2017	Provision of Catering Panel	Community Programs	Q1													н	н	н	н
1127-2021	Industrial Cleaning Services for HACC	Community Programs	Q1													н	н	н	н
1125-2021	Provision of Injury Management Program	Corporate Services	Q1													L	м	н	н
1118-2021	Supply, Implementation and Ongoing Support of Customer Relationship Management (CRM) Solution	Corporate Services	Q1													L	L	L	L
1129-2021	Beverley Road Oval Reconstruction	Assets & City Services	Q1													н	н	м	н
2021/22 - Planne	d Public Tenders / RFQs																		
*NEW	RFQ Waste Audit Services	Assets & City Services	Q1													L	м	м	М
*NEW	Supply and Delivery Waste Bins - FOGO	Assets & City Services	Q1													М	н	м	М
*NEW	Indigenous Tubestock	Assets & City Services	Q1													н	м	м	М
1141 & 1142-2021Q	Civil Works Panel - Reactive Works	Assets & City Services	Q1													L	L	м	м
NEW	Imgation Design	Assets & City Services	Q1													м	м	м	м
NEW	Panel of Landscaping Contractors - Construction only	Assets & City Services	Q1													М	м	м	м
*NEW	Parks Furniture	Assets & City Services	Q1													М	м	м	М
*NEW	Locksmiths & Keys	Assets & City Services	Q1													М	М	м	М
0911-2017	Carpentry on Council Facilities	Assets & City Services	Q1													М	м	м	м

0912-2017	Electrical Works on Council Facilities	Assets & City Services	Q1							м	м	м	м
0926C-2018	Plumbing Works on Council Facilities	Assets & City Services	QI							М	м	м	м
0931B-2018	Painting Works on Council Facilities	Assets & City Services	Q2							н	н	н	н
MANNEF14/28780B	Traffic Control Services ans Safety Observer - Collaborative	Assets & City Services	Q1							н	н	н	н
NEW	Underwater Pool Tiling Services Panel	Assets & City Services	QI							L	L	L	L
0906A-2017	Panel of Service Design Consultants for Building Projects up to \$2m	Assets & City Services	QI							М	м	м	м
YRCT5183A/B	Provision of Pavement Crack Sealing Services Panel	Assets & City Services	Q3							М	м	м	м
0971-2019	Fire Protection Equipment Maintenance in Council Buildings	Assets & City Services	Q4							L	L	ι	L
0972-2019	Liff Maintenance in Council Buildings	Assets & City Services	Q4							L	L	L	L
0898-2016	GPS Camera Technology for Council Fleet	Assets & City Services	Q4							L	L	L	L
1023B-2020Q	Auto Electrical Services - Council Fleet	Assets & City Services	Q4							L	L	L	L
0448-2004	Supply & Installation of Bus Shelters + Advertising	City Development	Q1							L	L	L	L
1001-2019	Pay by Phone Technology for Paid Parking Systems	City Development	Q1							L	L	L	L
0885-2016	Parking & Traffic enforcement & Administration Services	City Development	Q1							L	L	L	L
0998-2019Q	Speed & Volume Traffic Surveys	City Development	Q3							L	L	L	L
*NEW	Auspicing Services - Creative Artists	Community Programs	QI							М	м	м	м
0930-2018	Provision of Food and Grocery Service to Council	Community Programs	Q4							м	м	м	м
0901-2017	Provision of Employee Assistance Program	Corporate Services	Q2							М	м	м	м
0928A-2018	Provision of Graphic Design & Production Services	Corporate Services	Q2							м	м	м	м
0918-2017	Learning Management System	Corporate Services	Q1							м	м	м	м
0965-2018	Provision of Under Excess Motor Vehicle & Public Liability Claims	Corporate Services	Q3							L	L	L	L
MAV-EA4323-2016	Electronic Asssessment & Approvals - DocuSign	Corporate Services	Q3							н	L	L	L
MANNEF18/24707	Provision of Utilities Management Embedded	Corporate Services	Q4							м	L	L	L
0920-2017	Provision of Internal Audit Services	Corporate Services	Q4							L	L	L	L
MAV-RS8017-2015NV	Recruitment Neutral Vendor Managed Services	Corporate Services	Q4							М	м	м	м
New	Smart Buildings and Security	Corporate Services	Q2							н	м	м	м
									-		_		$\overline{}$

NEW	Combined Condition Assessment and RMP Defect Inspections	Operations	Q1							L	L	L	L
1136-2021	Supply & install metering Plan for WaterMarc	Assets & City Services	Q1							М	м	м	м
1137-2021	Operation Centre Solar and Electrical Rectification Works	Assets & City Services	Q1							н	м	м	м
1140-2021	Lead Design Consultant for Ivanhoe Aquatic Centre Stage 2	Assets & City Services	Q1							М	L	L	L
1144-2021	Montmorency Village Precinct Streetscape Renewal	Assets & City Services	QI							м	м	м	м
1145-2021	Sediment Removal at Streeton Views Reserve Wetland	Assets & City Services	QI							н	м	м	М
1147-2021	Construction of Partingtons Flat Pavilion Upgrade Works	Assets & City Services	Q1							М	М	м	м
1149-2022Q	Drainage Repair – Ivanhoe Station	Assets & City Services	Q1							М	м	м	м
1151-2022	Construction of Olympic Park Car Park	Assets & City Services	Q1							М	м	м	м
1153-2022Q	Cyril Cummins Hockey Pitch Repair	Assets & City Services	Q1							М	м	м	м
1154-2022Q	Air Conditioning Upgrade Programme 2021/2022	Assets & City Services	QI							М	м	м	М
1122-2021	Cartmell Street Development	Assets & City Services	Q1							М	м	м	м
1129-2021	Beverley Road Oval Reconstruction	Assets & City Services	Q1							М	м	м	м
1143-2021Q	Domestic Waste, Recycling & Organic Bin Audits	Assets & City Services	Q1							н	н	м	м
1146-2021	Bell Street Development	City Development	Q1							м	м	м	м
1148-2022	Concrete & Asphalt Maintenance Works	Assets & City Services	Q1							н	м	м	м
1150-2022Q	Timber Repurposing Works	Assets & City Services	QI							н	м	м	м
1152-2022	Panel for Civil & Drainage Maintenance Works	Assets & City Services	Q1							М	м	м	м
1155-2022Q	Consultant for Provision of Urban Forest Strategy	Assets & City Services	Q1							н	м	м	м
1123-2021Q	Service Review - Integrated Planning and Performance Reporting	Corporate Services	Q1							L	L	L	L
1126-2021Q	Software System for Staff Surveys	Corporate Services	Q1							L	L	L	L
NEW	Intranet Modernisation	Corporate Services	Q1							L	L	L	L
NEW	Integration Platform Tender (Provision of Platform)	Corporate Services	QI							L	L	L	L
NEW	Integration Platform Development Services RFQ	Corporate Services	Q1							L	L	L	L
NEW	HRIS	Corporate Services	Q1							L	L	L	L
NEW	CRM Partner Panel	Corporate Services	Q3							L	L	L	L
					 						$\overline{}$		$\overline{}$

THIRD PARTY ARRA	ANGEMENTS & COLLABORATIVE TENDERS												
SS-01-2018	State Purchasing Contract -Supply of Motor Vehicles - Passenger and Light	Assets & City Services	Q1										
PA1812-0310	Procurement Australia Panel - Hire of Equipment	Assets and City Services	Q1										
MAV-MB8210-2015	MAV Panel - Marketing & Print Services	Corporate Services	Q1										
MAVES8111	MAV Panel - Provision of ICT Professional Services & Leasing	Corporate Services	QI										
PA1905-1018	Procurement Australia Panel - RC Pipes, Grates, Access Covers & Assoicated	Assets & City Services	Q1										
PA2106-0634	Procurement Australia Panel - Retail Electricity, Gas & Public Lighting	Corporate Services	Q1										
PA1911-0631A	Procurement Australia Panel - Debt and Legal Services	Corporate Services	Q2										
MAV-CM4323-2015	MAV Panel - Web Content Management System	Corporate Services	Q2										
SPC-01-2018	State Purchasing Contract - End User Computing Equipment Panel	Corporate Services	Q2										
MAV-PP4924-2016A	MAV Panel - Park & Playground Equipment & Associated	Assets & City Services	Q3										
PA2004-1026-3	Procurement Australia Panel - Hardware, Plumbing & Compressed Gases	Assets & City Services	Q4										
MAV-RM7813	MAV Panel - Provision of Records Storage and Imaging Services	Corporate Services	Q1										
PA2005-0630A	Procurement Australia Panel - Commercial Furniture, Ergonomic Assessment	Corporate Services	Q2										
MAV BP8411	MAV Panel - Provision of Bill Payment Services	Corporate Services	Q3										
MAV-ME4315	MAV Panel - Provision of an Incident Management System	Assets & City Services	Q4										
PA2008-0837A	Procurement Australia Panel - Defined Facilities Management Services - Pool Chemicals	Community Programs	Q4										
MAVDM8014	MAV Trial - Digital Mail Services	Corporate Services	Q1										
LOCAL AGREEMEN	uts												
LA0058	Maintenance Agreement for Existing Gym Equipment	Community Programs	Q1							L	L	н	М
LA116	Provision of Milk Delivery & Distribution Services to 3 Council Locations	Community Programs	Q1							м	м	н	м
LA0098	Preventative Maintenance & Cleaning of Twin	Assets & City Services	Q1							L	L	н	М
LA103	Cleaning Services for CHSP Property Maintenance Services	Community Programs	QI							М	м	н	м
LA108	Poolcar Booking & Monitoring System - including	Assets & City Services	Qì							L	L	н	М
LA0106	Cleaning Services Agreemen - The Centre Ivanhoe	Community Programs	QI							М	м	н	М
LA0029	Building Inspection Consultancy Services for BPI	City Development	Q1							L	L	н	м

LA131	Rental Agreement Hire of Radios 1 Flintoff Street	Corporate Services	Q1								L	L	н	м
LA114	Quarterly Maintenance Program Watermarc Lockers Premium Plan	Community Programs	Q1								L	L	н	м
LA110	Supply of Hand Rails for Banyule Community Care Unit	Community Programs	Q1								L	L	н	м
LA0050	Lease Agreement for 50 Schwimn Spin Bikes at WaterMarc	Community Programs	Q1								L	L	н	м
LA111	Supply & Delivery of Fresh Fruit Boxes to 6 Council Offices	Corporate Services	Q1								М	м	н	м
LA0073	Provision of After Hours On Call Animal Services	City Development	Q1								L	L	н	м
LA0011	Emergency Management Services	Corporate Services	Q1								L	L	н	м
LA0081	Maintenance Agreement for Schindler Lifts 1, 2, 3 & 4 at 1 Flintoff St	Assets & City Services	Q1								L	L	н	м
LA0039	Maintenance Service Agreement for Sauna Heaters	Community Programs	Q1								L	L	н	м
LA0066	Preventative & Reactive Maintenance for Entrance	Community Programs	Q1								L	L	н	м
LA0072	Gate Fee Agreement - Receipt & Sorting of Co-mingled Recycling from Kerbside	Assets & City Services	Q1								М	м	н	м
MAV-INSURANCE	MAV Insurance Scheme for Public Liability and	Corporate Services	Q1								L	L	н	м
LA112	Provision of Media & Social Media Monitoring	Corporate Services	Q1								L	L	н	м
LA0099	Provision of Temporary staff for MCH Centres	Community Programs	Q1								L	L	н	м
LA0019-N	LG Enterprise Program - MapInfo & Exponare Annual Software Subscription	Corporate Services	Q1								L	L	н	м
LA0071	Exclusive Beverage Supply Agreement for NETS, Ivanhoe & Olympic Aquatic Centres	Community Programs	Q1								L	L	н	м
LA0014	Licence Agreement for Hire of Olympic Village & LaTrobe Sports Stadiums	Community Programs	Q2								L	L	н	м
LA0044	Provision of Cat Management Services	City Development	Q2								L	L	н	м
LA0102	Provision of First Aid Training	Corporate Services	Q3								L	L	н	М
1037-2020Q	Workplace Behaviour Training	Corporate Services	Q3								L	L	н	м
LA0020	Lift Service Agreement - Ivanhoe Aquatic Centre	Community Programs	Q4								L	L	н	м
LA134	Pest Control for Five (5) Child Care Centres	Community Programs	Q4								L	L	н	м
LA0084	Provision of Legal Services & Advice	Corporate Services	Q4								L	L	н	м
LA0110	Lease Agreement for Electric Kangoo Maxi ZE Auto	Assets & City Services	Q4								L	L	н	м
						_	_	_	_					